## Measure DD (2002), the Oakland Trust for Clean Water and Safe Parks

Project update July 18, 2022



### No updates, see May meeting for latest info

#### Lake Merritt and Channel

- ✓ Lake Merritt Improvement Project/Garden Center & Grande Ave entrance closing project
- ✓ Snow Park/Lakeside Green Street Project *closing project*
- Tide Gate Operations Guidance for the 7th Street Flood Control Facility check in August

#### Oakland Waterfront Access, Parks, and Cleanup

- ✓ Harbor Master Trail Connection closing project
- Waterfront Trail at Fruitvale (Fruitvale Bridge Gap Closure)

#### Creek and Waterway Restoration

- Courtland Creek
- Creek Restoration of Beaconsfield Branch Sausal Creek

#### Watershed Acquisition

# Lake Merritt Channel at 7th Street Pedestrian crosswalk



Construction completed August, 2021



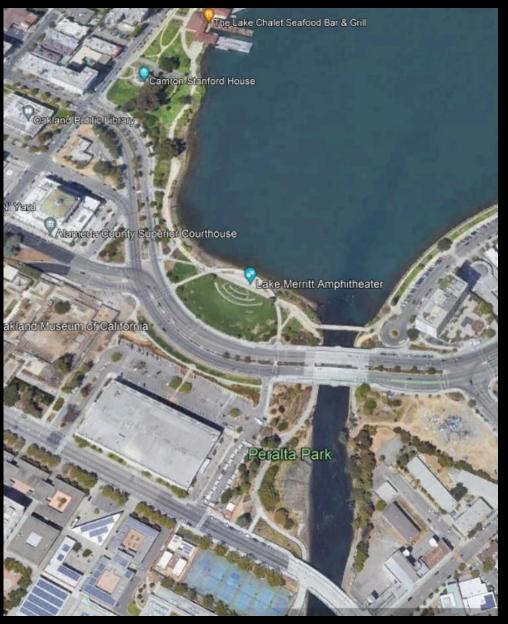


Automobile accident damaged signs and traffic controls.

- Department of Transportation asked to repair the damages.
- Portion of final payment to contractor withheld due to labor law dispute.
- Contract has a year to resolve the dispute or forfeit the withheld payment.
- Otherwise, the project has been completed and accepted as final by the City.


# Lake Merritt Channel at 10<sup>th</sup> Street



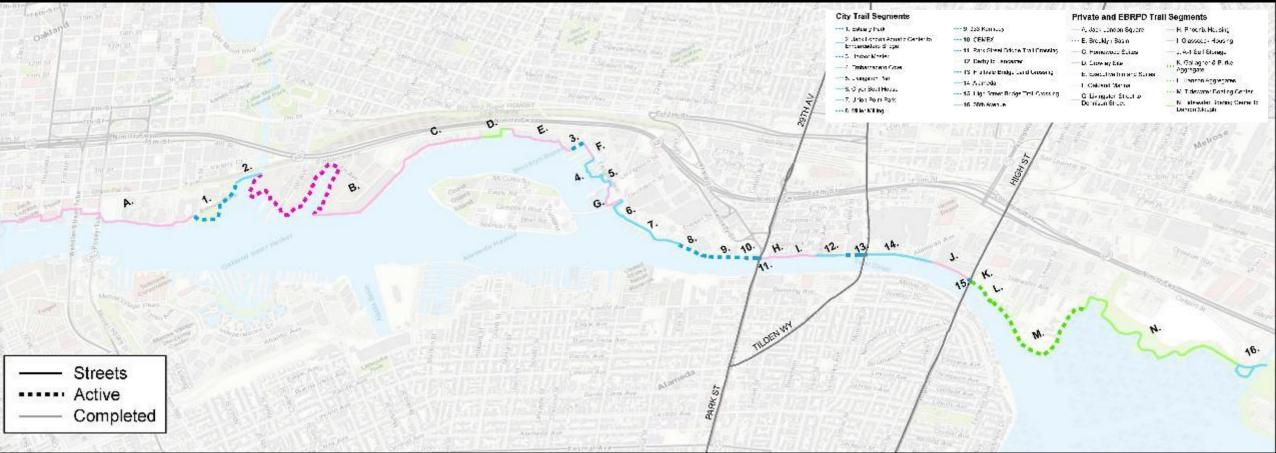


# Lake Merritt Channel at 10<sup>th</sup> Street

- Enivronmental Services Associate (ESA) to provide proposal to update revegetation bid documents for Peralta Park and the 10<sup>th</sup> St. planting area
- Replanting likely won't happen until late 2024
- Construction management staff negotiating with contractor to issue Notice of Completion

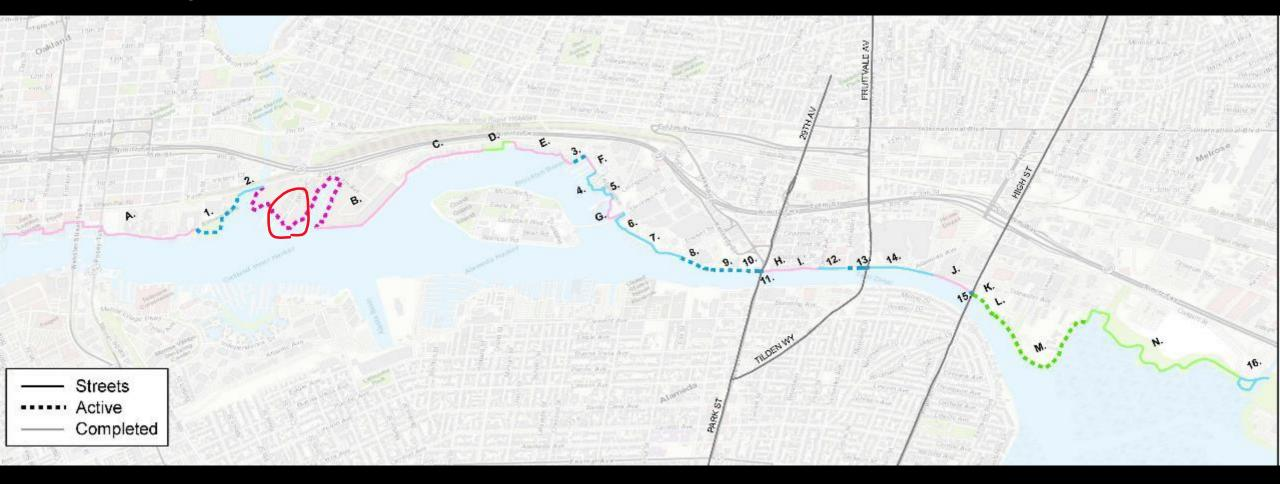


### Oakland Waterfront Access, Parks, and Cleanup



https://cao-94612.s3.amazonaws.com/documents/Info-Memo-Waterfront-Trails-Update.pdf

## Estuary Park



### **Estuary Park**

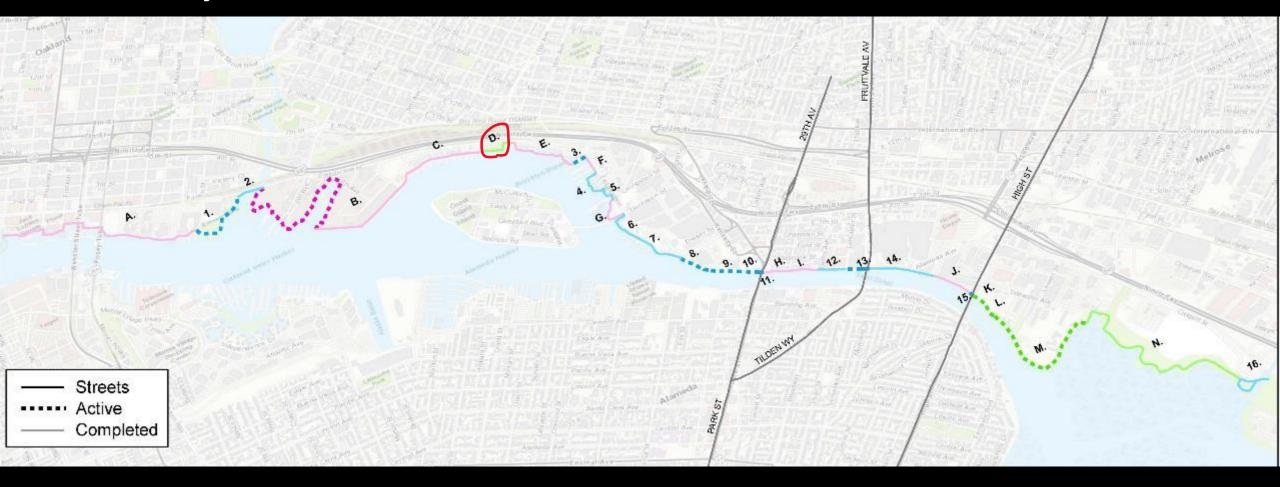
- Schematic Design July 2022
- Draft California
   Environmental
   Quality Act (CEQA)
   Environmental
   Impact Report (EIR)
   Addendum August
   2022
- Phase 1 construction ~Fall 2024



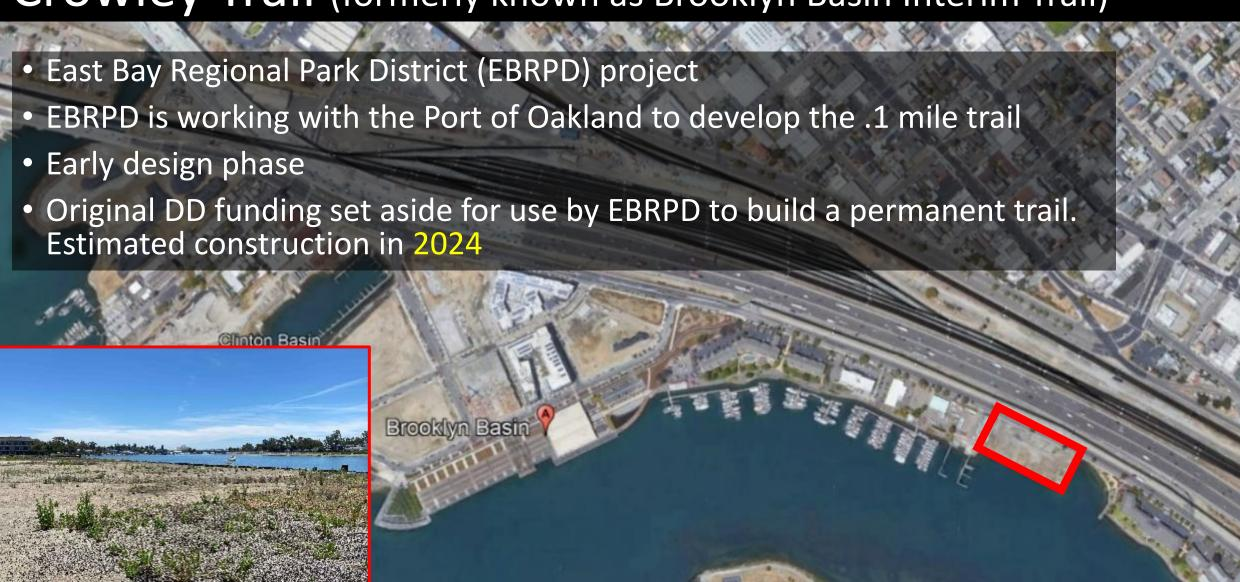
### Estuary Park - Landscaping

- Plant selection criteria include drought tolerance, durability, and maintenance ease
- Water-wise/efficient irrigation strategies are planned
- Lawn will be used for specific recreational areas
- Landscape maintenance will be by Public Works Parks and Tree
   Services Division. Design and maintenance teams coordinating closely

## Crowley Trail (formerly known as Brooklyn Basin Interim Trail)



### Crowley Trail (formerly known as Brooklyn Basin Interim Trail)



Union Point Park to 23rd Avenue Trail aka
Miller Milling to Cemex

E. 7th St to 23<sup>rd</sup>/29th Aves



Union Point Park to 23rd Avenue Trail aka Miller Milling to Cemex

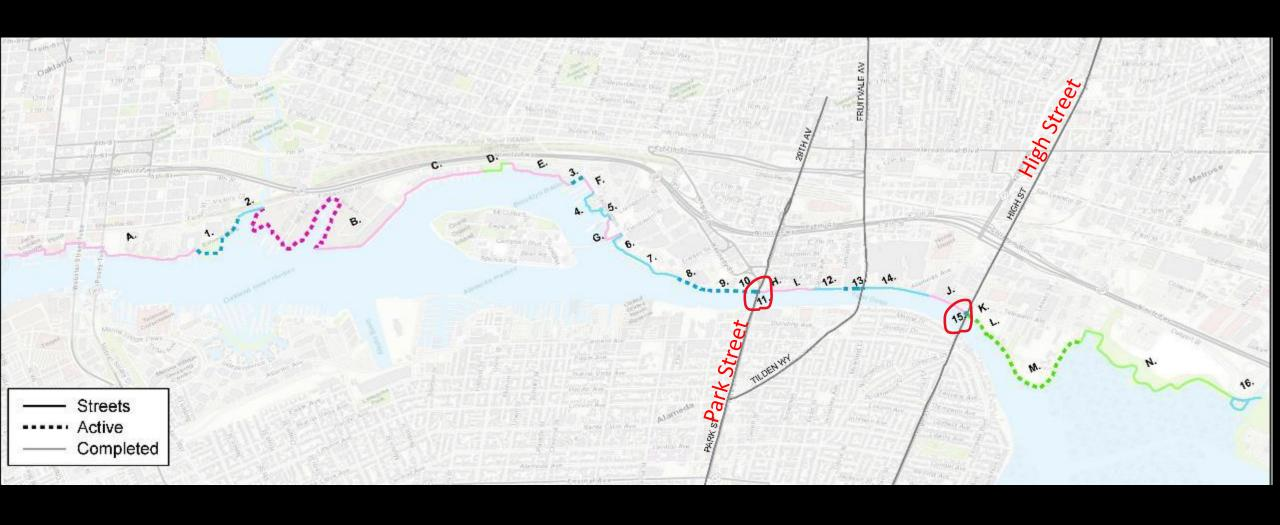
E. 7th St to 23<sup>rd</sup>/29th Aves

 Permissions to Enter with all three private property owners obtained end of June

 Geotechnical borings, topographic survey and environmental site assessment work anticipated mid-August/early September.



# Waterfront Trail Connections at Park and High Street Bridges



Waterfront Trail Connections at Park and High Street Bridges


- City met with Alameda County Public Works, May 23, and U.S. Coast Guard June 14
- Meeting with Harbor Safety Commission to be scheduled for late August
- Construction cost estimates are \$13 - \$16 million for each trail under the bridges. Total cost for both estimated at \$26 - \$32 million depending on when construction starts



### Creek and Waterway Restoration







- Project specs:
  - ~1,000 feet of open creek channel
  - stabilize and repair steep and eroding creek banks
  - Restore native riparian vegetation
  - Enhance Oak Glen Park

### Glen Echo Creek Restoration

- Initial data gathering completed
- Finalized plans:
  - Public Engagement
  - Americans with Disabilities Act (ADA) and Public Access Report
- Public stakeholder meetings start September/October
- Funding sought



Pre-project conditions downstream of HWY 580. Natural channel with invasive ivy and native overstory vegetation.

### Measure DD Coalition Administrative Support Contract

- Website updates continue
  - Meeting archives posted
  - Meeting recordings on City YouTube

 Listserv enabled for current and future subscribers





Mandolin Kadera-Redmond

**Adrian Cotter** 

Measure DD Community Coalition 2021-05

#### **Register to Receive Measure DD Updates**

Date Posted: March 21st, 2022 @ 4:02 PM Last Updated: April 1st, 2022 @ 1:17 PM

Email

YourEmail@email.com

First name

Last name

Submit

#### Measure DD, the Oakland Trust for Clean Water and Safe Parks





1

<u>Mea</u> 05/1

Agei

Welcome to the new listserv for the Measure DD Coalition! Measure DD is also known as the Oakland Trust for Clean Water and Safe Parks.

Topic

1 Lake Merritt Bicycle Improvements Project

2 Lake Merritt Interpretive Signage

### 12th St Bridge at Lake Merritt fire April 28, 2022

at homeless encampment under the bridge



### 12th St Bridge at Lake Merritt – Post fire cleanup

April 29, 2022

Jen Stern met on-site with Oakland Beautification Council to advise on keeping run off from cleanup out of the bay by using wattles along the edge and directing the water runoff to vegetated areas

### 12th St Bridge at Lake Merritt May 25, 2022





### 12th St Bridge at Lake Merritt July 16, 2022





Left: burned side Right: opposite side

### 12th St Bridge at Lake Merritt – Art restoration

Kristen Zaremba, Public Art Coordinator for Cultural affairs reports reaching out to Department of Transportation staff to coordinate repair plans.

Kristen will check in with the artist team representative John Rogers, though he is currently out of town.

### Reporting homeless encampments



Homelessness@oaklandca.gov

## Reporting routine maintenance and urgent infrastructure issues



- 1. Call 311 or 510-615-5566
- 2. Report via OAK311 smartphone app
- 3. www.oaklandca.gov/services/oak311

### Reports receive

- 1. a trackable Service Request #
- 2. updates

### Reporting homeless encampments

### Homelessness@oaklandca.gov

- 1. Date of request
- 2. Requester
- 3. Exact address and location description and Google Maps link
- 4. Council District
- 5. Vehicles y/n and specify cars, RVs, trucks, etc.
- 6. Nature of report/complaints as it relates to homelessness: brief description of the encampment and conditions. (e.g. tent or structure blocking sidewalk, RV in front of driveway, dumping from an RV, or general encampment)
- 7. Other city departments notified (e.g. 311, Human Services, Fire, Public Works)
- 8. Pictures of the encampment

### Reporting homeless encampments

Report illegal dumping to 311.

Report fires to the Fire Department at (510) 444-1616 or 911

Report violence, threats of violence, and other illegal behaviors to 911

### Reporting homeless encampments – follow up

#### Requests are

- 1. Reviewed
- 2. forwarded for assessment
  - a) scheduled for action by the Encampment Management Team
  - b) or referred to the appropriate department

More information and encampment management schedule

www.oaklandca.gov/topics/encampment-management-team

### Oakland Beautification Council

- 501c.3, local nonprofit based in Oakland
- Targets illegal dumping, graffiti, and related blight
- Provides applied job and life skills training to justice system-involved and unhoused individuals
- In 2020, awarded contract to bolster City homeless encampment clean-up efforts



Homeless Encampment Micro-cleaning & Sanitization

(HEMS)

 detailed follow-up after City crews remove large debris

- remove items such as food containers, wrappers, face masks, rubber gloves, , etc.
- sanitize and disinfect
  with hydrogen peroxide,
  an EPA-approved COVID19 disinfectant



### Current contract


- two-year, \$1.6 million cleaning contract
  - Microcleaning
  - ad-hoc/time sensitive assignments
    - unhoused residents recruited from encampments employed in these efforts





16<sup>th</sup> and Mandela, West Oakland

## 36<sup>th</sup> and West Streets, West Oakland





36th and West Streets, West Oakland

