Case File Number: ER15001

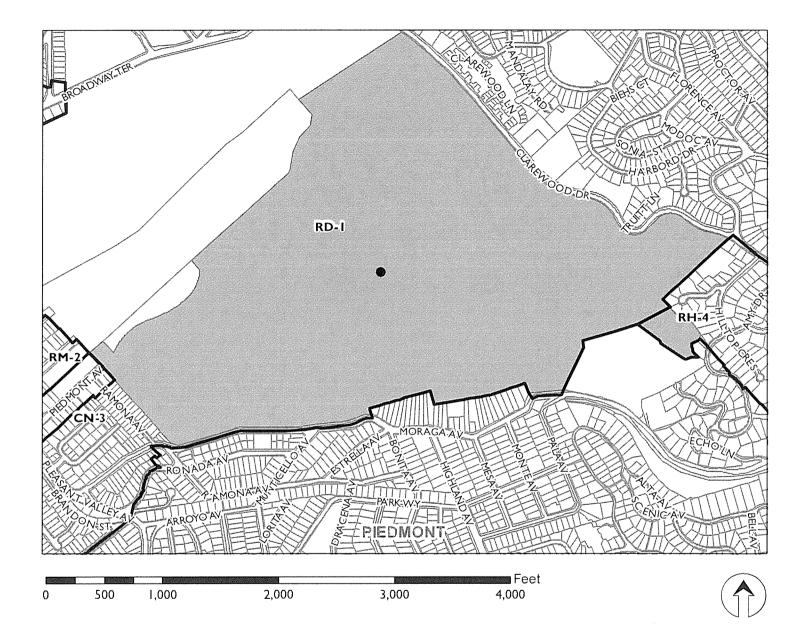
July 20, 2016

Location:	Mountain View Cemetery (Piedmont Avenue, near Pleasant
	Valley); 5000 Piedmont Avenue; APN: 048A700200302
Proposal:	Expand cemetery development in currently undeveloped
•	portions of existing cemetery to accommodate future additional
	burial sites.
Applicant:	Mountain View Cemetery Association, Jeff Lindeman,
	(510) 658-2588.
Owner:	Mountain View Cemetery Association
Planning Permits Required:	Major Conditional Use Permit, Design Review, Tree Removal
	Permit, Creek Permit, compliance with CEQA.
General Plan:	Urban Park and Open Space
Zoning:	RD-1: Residential Low Density
Environmental Determination:	An Environmental Impact Report is being prepared for the
	proposed Mountain View Cemetery Project. The DRAFT EIR
	was released on June 15, 2016, and the 45-day public review
	period ends on August 1, 2016.
Historic Status:	"A1+" rating and API, OCHS
Service Delivery District:	2
City Council District:	1 Kalb
Action to be Taken:	Receive public and Planning Commission comments on the
	DRAFT EIR and related documents prepared to analyze the
	proposed project in compliance with CEQA. No decisions will
Finality of Desision.	be made at this hearing.
Finality of Decision: For further information:	
For lurther information:	Contact case planner Catherine Payne at 510-238-6168 , by e-
	mail at <u>cpayne@oaklandnet.com</u> , or at 250 Frank Ogawa
	Plaza, Suite 2114, Oakland CA 94612

SUMMARY

The City of Oakland Bureau of Planning has received an application for environmental review of a proposed project at Mountain View Cemetery. At this time, the City of Oakland has circulated the Mountain View Cemetery Expansion Project Draft Environmental Impact Report (Draft EIR) and seeks public comment on the environmental analysis included in the Draft EIR. The proposed Mountain View Cemetery Expansion Project (project) includes developing currently undeveloped portions of the Cemetery site for the addition of future burial sites. The proposed project includes three separate but interconnected plots on the Mountain View Cemetery property. Developing the three parcels would include extensive grading and tree removal, extension of existing roadways through the three plots and improvements such as landscape walls and stairs, an amphitheater for gatherings, crypts and columbarium niches, and planting of new trees.

CITY OF OAKLAND PLANNING COMMISSION



Case File: ER15001 Applicant: Mountain View Cemetery Association Address: 5000 Piedmont Avenue Zone: RD-1 The City is the Lead Agency pursuant to the California Environmental Quality Act (CEQA) and has prepared an Environmental Impact Report (EIR) for the Project. A Notice of Preparation (NOP) to prepare the EIR was published on February 6, 2015 and the public comment period ended on March 11, 2015. At public scoping sessions before the Landmarks Preservation Advisory Board (LPAB) and City Planning Commission, staff received comments and direction on what types of information and analysis should be considered in the EIR. The Notice of Availability for the Draft EIR (Attachment B) was prepared and released on June 15, 2016. The 45 day public comment period began on June 15, 2016 and ends on August 1, 2016. The analysis in the Draft EIR concludes there are no significant unavoidable impacts.

The purpose of this hearing is to solicit comments on the adequacy of information, issues and analysis contained in the Draft EIR. Specifically, comments on the Draft EIR should focus on the adequacy of the EIR in discussing possible impacts on the physical environment, ways in which potential adverse effects might be minimized, and alternatives to the Project in light of the EIR's purpose to provide useful and accurate information about such factors. This meeting is not intended to take comments on the merits of the Project or the Project's detailed design as there will be other opportunities to discuss these topics at a future public hearing. No decisions will be made on the EIR or proposed Project at this hearing.

Oral comments on the Draft EIR may be made at the July 20, 2016 Planning Commission public hearing pertaining to the entirety of the Draft EIR analysis or at the July 11, 2016 LPAB public hearing pertaining to historic resource issues. Written comments should be sent to the Bureau of Planning, to the attention of Catherine Payne (email and office addresses provided on first page of this report) and must be received prior to the comment period deadline (4:00 p.m. on August 1, 2016). After all comments are received, a Final EIR/Response to Comments document will be prepared and the Planning Commission will consider certification of the Final EIR, as well as consideration of the project, at a future meeting date.

PROJECT SITE AND SURROUNDING AREA

Mountain View Cemetery occupies a site of approximately 226 acres located primarily within the City of Oakland (with a small portion in Piedmont), surrounded by the Claremont Country Club and St. Mary Cemetery to the north, the City of Piedmont to the south, and Oakland residential neighborhoods to the east and west. The southeastern portion of the Cemetery also abuts the Piedmont Corporation yard and the adjacent Coaches Field/Kennelly Skate Park public recreation area. As a point of reference, the Chapel of the Chimes is located just outside the Cemetery's entrance at the end of Piedmont Avenue.

PROJECT BACKGROUND

Mountain View Cemetery History and Significance

Mountain View Cemetery was initially established in 1863, and the first and main portion of the cemetery was designed by renowned landscape architect Frederick Law Olmsted in 1864. The cemetery is an Area of Primary Importance (API) as assessed by the Oakland Cultural Heritage Survey (OCHS) and also has an A1+ rating, the highest possible historic rating, as a contributor to a larger funerary district including Mountain View, St. Mary's, and Home of Eternity cemeteries and the Julia Morgan-designed Chapel of the Chimes. Adjoining this group is an Area of Secondary Importance of associated cemetery uses on Piedmont Avenue (monument sales, florists and other supporting uses). The defining Olmsted design of the original portion of the cemetery (axial in arrangement but with a serpentine, sinuous layout) significantly contributes to the cemetery's eligibility for the National Register of Historic Places. Major additions to Mountain View cemetery occurred throughout the early twentieth century, both buildings and burial areas.

The current proposal is located away from and does not affect the historic portion of the cemetery.

Current Mountain View Cemetery Condition

The Mountain View property currently encompasses 226 acres, although only approximately 160 acres are developed with cemetery uses. The historic portion of the cemetery (known as the Olmsted Master Plan Area) encompasses approximately fifty percent of the property (or approximately 115 acres), and more recent burial areas occupy approximately twenty percent of the property (or approximately 45 acres).

Proposed Project

The purpose of the proposed project, according to the Applicant, is to accommodate future burial sites within the existing undeveloped portions of the property, located away from the historic portions of the cemetery. The proposed project would provide for approximately 6,000 crypts and columbarium niches to allow Mountain View Cemetery to operate into the foreseeable future.

PROJECT DESCRIPTION

Mountain View Cemetery seeks development of portions of the less developed upper one-third of the cemetery to accommodate projected future need for additional burial sites. The proposed project includes development plans for three separate but interrelated development plots on the Cemetery property, all of which are entirely within the City of Oakland and the cemetery property. Each of the new development sites will be connected to the others by extensions of existing on-site roadways. The intent of the project is to develop new burial lots that are

Case File Number ER15001

moderately flat, but which provide a gentle pitch to the west, offering panoramic views of the San Francisco Bay and skyline. The development plans for each of the three new burial plots proposed as part of this project are described in more detail below:

- Plot 82: Plot 82 is the northernmost area in this proposal. This approximately 3-acre site would host approximately 2,800 burial sites, including crypts and columbaria. The proposed design includes:
 - Relocation of an existing roadway to loop around the edges of the plot;
 - Removal of approximately 115,000 cubic yards (cy) of soil and rock: This extensive cut will provide fill for other portions of the project. The grading will recontour the steep grade of the site to create a gently sloped area appropriate to burial sites;
 - Removal of up to 65 protected trees; Planting of at least 65 replacement trees, in addition to the provision of additional ornamental accent trees;
 - Provision of burial and landscape features, including:
 - New pathway connecting to the previously developed portions of the cemetery;
 - Open lawn for burial sites; and
 - Retaining wall (to include niches for burial), landscape stairs, and outdoor amphitheater for gatherings.
- Plot 98: Plot 98 is located southeast and up-hill of Plot 82 (described above), connected by the existing ridgeline road. This site is higher in elevation than Plot 82. Plot 98 is approximately two acres and would include up to 2,000 new burial sites. The proposed design includes:
 - Design improvements to the existing roadway;
 - Recontouring of the site by filling with 52,000 cy soils material from Plot 82 to create a five- to ten-foot higher, gently contoured area with views to the San Francisco Bay;
 - Removal of up to 40 protected trees; Planting of at least 40 replacement trees, in addition to the provision of additional ornamental accent trees;
 - Provision of burial and landscape features, including:
 - New pathway around the perimeter of the site;
 - Moderately sloped lawn area for burial sites;
 - Retaining walls; and
 - Niche areas to shield burial areas from an existing water tank adjacent to the site.
- Panhandle: The Panhandle is the southeastern-most of the three plots included in this proposal, and is adjacent to Plot 98. The approximately 2.5-acre plot would include up to 1,500 new interment sites. The plot is located in both Oakland and Piedmont; however, development would only occur in Oakland. The proposed design includes:
 - Design improvements to the existing roadway;
 - Recontouring to raise the grade of the lower portion of the site up to 20 feet higher in elevation than the existing grade. Approximately 48,000 cy fill would come from Plot 82.

- Removal of potentially up to 61 protected trees; Planting of at least 61 replacement trees, in addition to the provision of additional ornamental accent trees;
- Provision of burial and landscape features, although not entirely designed, including:
 - Improvements to the existing pathways onsite; and
 - Burial site area.

GENERAL PLAN ANALYSIS

The entire Mountain View Cemetery is located in the Urban Park and Open Space (UPOS) General Plan Land Use Designation. The intent of the UPOS is "to identify, enhance, and maintain land for parks and open space. Its purpose is to maintain an urban park, schoolyard, and garden system which provides open space for outdoor recreation, psychological and physical well-being, and relief from the urban environment." (Land Use and Transportation Element of the General Plan—LUTE, p. 158). The desired character of the UPOS is "urban parks, schoolyards, cemeteries, and other active outdoor recreation spaces" (LUTE, p. 158). In terms of the applicable intensity and density of development in the UPOS, "policies call for 'no net loss' of open space" (LUTE, p. 158). The cemetery, and expansion of burial use within the existing cemetery, is entirely consistent with the desired use and intensity specified in the General Plan.

Applicable objectives of the Open Space, Conservation, and Recreation Element of the General Plan (OSCAR), include:

- Objective OS-2: To maintain an urban park, schoolyard, and garden system which provides open space for outdoor recreation, psychological and physical well-being, and relief from the urban environment.
 - Policy OS-3.3: Retain golf courses and cemeteries as open space areas: "...There are five cemeteries in Oakland, including three which adjoin each other in the North Hills, and two others in Central East Oakland. In addition to their role as an open space resource, the cemeteries are an important cultural, spiritual, and historic resource for the city." (OSCAR, p. 2-26)

The proposed project is an expansion of burial uses (and associated grading and landscaping) in an existing cemetery site. The proposed project is consistent with the specific policies of the General Plan regarding the cemetery use, development and maintenance.

ZONING ANALYSIS

Mountain View Cemetery is located entirely within the RD-1: Residential Low Density Zoning District of the Oakland Planning Code (RD-1). Under the Oakland Planning Code (OMC, Title 17), cemeteries are classified as an "Extensive Impact Civic" land use activity and require a Conditional Use Permit (CUP) in the RD-1 zoning district. As such, any expansion of the cemetery use on-site requires a CUP, as well. The proposed expansion is an unenclosed facility

outside of any required setbacks and complies with the zoning regulations in terms of development standards.

CALIFORNIA ENVIRONMENTAL QUALITY ACT

Scope

The City is the Lead Agency pursuant to CEQA and has the responsibility to prepare the EIR for the Project. An Initial Study was not prepared for the Project, as permitted by Section 15060(d) of the CEQA Guidelines. A Notice of Preparation was issued on February 6, 2015 and scoping sessions were held before the LPAB and the City Planning Commission prior to the end of the public comment period on March 11, 2015.

The Mountain View Cemetery Expansion Draft EIR was prepared to evaluate potential environmental impacts of the proposed Project described above. The Draft EIR addresses the following environmental topics identified in City of Oakland's CEQA Thresholds of Significance at a level of detail warranted by each topic:

- Aesthetics
- Air Quality
- Biological Resources
- Cultural and Historic Resources
- Geology and Soils
- Hazards and Hazardous Materials
- Hydrology and Water Quality
- Noise

The Draft EIR also includes a discussion of other less-than-significant effects, including agriculture and forest resources, greenhouse gas emissions/global climate change, land use and planning, mineral resources, population and housing, public services, recreation, transportation and traffic, and utilities and service systems.

All impacts, City Standard Conditions of Approval and mitigation measures identified in the Draft EIR are summarized in Table II-1 (see Attachment B) at the end of the Summary chapter, Chapter II of the Draft EIR. Table II-1 also identifies the level of significance of the impact after City Standard Conditions of Approval and recommended mitigation measures are implemented. All of the environmental effects of the Project can be reduced to less-than-significant levels through implementation of Standard Conditions of Approval and application of mitigation measures. The Draft EIR does not identify any significant unavoidable impacts.

Project Alternatives

Chapter V of the Draft EIR analyzes in detail five alternatives to the proposed Project meeting the requirements of CEQA, which include a reasonable range of alternatives to the Project that would feasibly attain most of the Project's basic objectives, and avoid or substantially lessen

Planning Commission Case File Number ER15001

many of the Project's potentially significant environmental effects. The five CEQA alternatives analyzed in Chapter V include:

- *Alternative #1: No Project / No Development Alternative*: The No Project Alternative describes conditions that are reasonably expected to occur in the event that the Project is not approved. Under this outcome, the Project site (proposed Plots 82, 98, and the Panhandle) would remain as undeveloped cemetery property. While it is likely that Mountain View Cemetery would seek to develop a different project on this property that could accommodate at least a portion of the Cemetery's future burial site needs, no other project other than those alternatives discussed below is foreseeable.
- Alternative #2: Reduced Project Plot 82 and Plot 98 Only: The Reduced Project Alternative provides a comparative assessment of an alternative development program for the Project that reduces the extent of proposed grading operations at Plot 82 such that it would generate less excess cut material and result in a smaller cemetery site. The extent of grading at Plot 82 would be specifically designed to generate only as much excess fill as can be accommodated at the Plot 98 site. The reduced extent of grading would also reduce the number of trees to be removed as compared to the project. This alternative would result in fewer total future burial sites than the project, and would not include new cemetery development at the Panhandle site, portions of which are immediately adjacent to residential neighbors at Stark Knoll Place. Alternative #2 would lessen certain of these already less than significant impacts of the project.
- Alternative #3: Larger Plot 82 Site Off-Haul of Excess Soil: Alternative #3 seeks to accommodate Mountain View Cemetery's primary purpose of accommodating the Cemetery's projected 15-year need for additional burial sites by utilizing a greater portion of the undeveloped property in the Plot 82 area (i.e., expanding the Plot 82 site upwards into Hill 500). Expansion of the Plot 82 site with additional grading into Hill 500 would generate excess soil similar in quantity as that generated by the project. However, rather than reusing this excess soil elsewhere on site to create burial sites at Plot 98 and the Panhandle, all excess soils generated by grading activity at the expanded Plot 82 location would be off-hauled to a landfill or other appropriate location.

This alternative would result in a larger Plot 82 site, expanded further towards the northwest and away from adjacent residential neighbors. It would not include cemetery development at the Plot 98 and Panhandle sites, portions of which are immediately adjacent to residential neighbors at Stark Knoll Place.

Planning Commission Case File Number ER15001

- Alternative #4: Stark Knoll Buttressing Alternative: Alternative #4 is similar to the project in that it involves grading the Plot 82 site as proposed, and uses the excess earth from Plot 82 at the Plot 98 and Panhandle sites. It differs from the Project in that this alternative explores the potential for a different grading concept for the Panhandle, whereby fill material would be placed against the Stark Knoll hillside at a 2:1 slope (run: rise) to the top of the hillside, serving as a buttress against potential slope movement, instability and erosion.
- Alternative #5: Blasting to Remove Existing Bedrock: Alternative #5 is similar to the Project in all respects except in the method for removal of the large rock mass located within the approximate center of the Plot 82 site. Traditional excavation techniques may prove difficult or ineffective against this hard rock, and special excavation techniques will likely be required. The Project Description indicates removal of this large rock mass by breaking it up into smaller pieces using a pneumatic drill, and then using a ram hoe to crush the fractured pieces into smaller rock suitable for use as fill material. This alternative considers a different method for removing this rock mass, involving blasting the chert bedrock into small pieces.

The Applicant has indicated that, as an option, they may request permission from the City of Oakland to pursue Alternative #5. The Applicant would be required to notify neighbors regarding their construction noise management plan under either the proposed project or Alternative #5 option. In addition, and as noted in the Draft EIR, should the Applicant pursue Alternative #5, they would be required to seek input from neighbors regarding the blasting program. It should be noted that, with the incorporation of standard conditions of approval and additional mitigation measures, this alternative would not result in any significant and unavoidable impacts.

As noted above, the Draft EIR concluded the Project would not result in any project specific or cumulative significant and unavoidable impacts. However, CEQA requires an EIR to identify an environmentally superior alternative which would feasibly attain most of the Project Applicant's objectives while avoiding or <u>lessening</u> the Project's significant effects on the environment. The Draft EIR identifies the environmentally superior alternative as the No Project/No Build Alternative because in that alternative, no demolition or new construction activities would occur. Under CEQA, if a No Project Alternative is identified as the environmentally superior alternative development among the other alternatives. In this case, the environmentally superior development alternative is the Reduced Project (Alternative #2). The environmental effects of Alternative #2 would be similar to those of the proposed project, but the lesser extent of grading and associated earthwork under Alternative #2 would reduce the relative magnitude of the many environmental effects as compared to the proposed project. Alternative #2 would reduce the extent of project-related impacts pertaining to: Aesthetic Resources, Air Quality, Biological Resources, Geologic Hazards, Hydrology and Water Quality, and Noise.

PUBLICATION AND DISTRIBUTION OF THE DRAFT EIR

The Draft EIR was made available for public review on June 15, 2016. On June 15, 2016, the Notice of Availability for the Draft EIR was mailed to property owners within 300 feet of the project area, distributed to State and local agencies, posted on the Project site, and mailed and e-mailed to Interested Parties. Copies of the Draft EIR were also distributed to City officials, including the Planning Commission, and are available at the office of the Bureau of Planning (250 Frank H. Ogawa Plaza, Suite 3315), and the City's website at http://www2.oaklandnet.com/Government/o/PBN/OurServices/Application/DOWD009157 This is item 43.

KEY ISSUES

The Draft EIR does not identify any significant and unavoidable environmental impacts under the California Environmental Quality Act (CEQA). With regards to public interest, however, staff highlights specific topical areas of discussion for the community and Planning Commission's consideration:

Aesthetics

Staff draws attention to Draft EIR Chapter 4.1: Aesthetics because of community interest in protecting and maximizing views from nearby properties across the cemetery. Specifically: community members have asked for existing trees in unaffected portions of the cemetery to be managed in order to maximize views of the San Francisco Bay; and residents and property owners on Stark Knoll Place have expressed concern that changes in the grade and new landscaping in the Panhandle plot could negatively affect their existing views. The Draft EIR includes analysis and photographic simulations of the views from Stark Knoll Place: the proposed project would potentially raise the grade closest to Stark Knoll Place, at the foot of a steeply pitched hillside face, up to twelve feet above current grade. The proposed grade change would raise the elevation at the base of the hill but not above the existing ridgeline. The base elevation would be at least 30 feet below the top of the ridge. The newly graded area would be landscaped with lawn and a pathway separating the project area from the remaining, currently vegetated steep slope below Stark Knoll Place. The low landscaping would not impinge on existing views from properties above the existing cemetery property line. The analysis in the Draft EIR is limited to the proposed project and does not consider any separate projects suggested by community members (such as vegetation management in other parts of the cemetery).

Biological Resources

Staff draws attention to Draft EIR Chapter 4.3: Biological Resources because of the large number of trees proposed for removal as part of the project. The Draft EIR includes analysis of the removal of trees associated with delivery of the proposed project. The project, as proposed, would result in the removal of 192 trees, 113 of which are protected oaks not in poor condition.

Planning Commission Case File Number ER15001

In addition, the project includes planting of at least as many new trees as are proposed for removal. Tree removal is identified as a less-than-significant impact with the incorporation of standard conditions of approval, including compliance with the City of Oakland Protected Tree Ordinance and related tree replacement requirements (see Draft EIR, Chapter 4.3: Biological Resources for complete analysis and discussion). The Draft EIR also includes analysis of alternatives that would reduce the quantity of trees to be removed (see Alternative #2 in Draft EIR, Chapter 5: Alternatives, in particular). It should be noted that Alternative #2, the Reduced Project, would the number of trees to be removed as part of the project, as the environmentally superior development alternative.

Cultural and Historic Resources

Staff draws attention to the Draft EIR Chapter 4.4: Cultural and Historic Resources because the cemetery is a unique cultural resource valued by the community as such. The Draft EIR includes analysis of possible effects of the proposed project on historic resources. Mountain View Cemetery is an A1+-rated historic resource on the Oakland Cultural Heritage Survey and the entire cemetery property is considered an Area of Primary Importance (API), and is considered eligible for listing on the National Register of Historic Places. That said, the proposed project is located away from, and does not affect, any portion of the historic resources associated with the cemetery. The proposed project would not alter any existing, developed portion of the cemetery and would not result in any significant, adverse impact to the cultural resource.

Noise

Staff draws attention to the Draft EIR Chapter 5: Alternatives, specifically the discussion of Alternative #5: Blasting (rather than drilling) to Remove Existing Bedrock. Blasting has not been used as a construction technique in Oakland in recent history. The project description for Alternative #5, as noted above, substitutes blasting for mechanical removal of bedrock in Plot 82. Blasting would be more environmentally impactful than the use of heavy machinery in terms of hazards and hazardous materials and groundborne vibrations. Blasting would be less environmentally impactful than the use of heavy machinery in terms of construction noise, particularly with regard to the amount of time sensitive receptors would be exposed to extreme noise-generating machinery (blasting would accomplish in a single event what extreme noise-generating machinery would accomplish in ten days or more). All in all, with the incorporation of Standard Conditions of Approval and Mitigation Measures, Alternative #5 would not result in any significant and unavoidable impacts.

As noted above, the Applicant has indicated that, as an option, they may request permission from the City of Oakland to pursue Alternative #5. The Applicant would be required to notify neighbors regarding their construction noise management plan under either the proposed project or Alternative #5 option. In addition, and as noted in the Draft EIR, should the Applicant pursue Alternative #5, they would be required to seek input from neighbors regarding the blasting program. It should be noted that, with the incorporation of standard conditions of approval and additional mitigation measures, this alternative would not result in any significant and unavoidable impacts.

CONCLUSION

All comments received on the Draft EIR during the public review period will be considered by the City prior to finalizing the EIR and making a decision on the Project. Comments on the Draft EIR should focus on the adequacy of the EIR in discussing possible impacts on the physical environment, ways in which potential adverse effects might be minimized, and alternatives to the Project in light of the EIR's purpose to provide useful and accurate information about such factors. Oral comments may be made at public hearings on July 11, 2016 at the scheduled LPAB meeting, and on July 20, 2016 for the entire Draft EIR at the scheduled Planning Commission meeting. Written comments should be sent to the Bureau of Planning, to the attention of Catherine Payne (email and office addresses provided on the first page of this report) and must be received prior to the comment period deadline (4:00 p.m. on August 1, 2016). After all comments are received, a Final EIR/Response to Comments document will be prepared and the Planning Commission will consider certification of the Final EIR at a future meeting date. This meeting is not intended for public comments on the Project merits or the Project's detailed design. Staff will return to the Planning Commission for final design review comments prior to a decision on the Project and certification of the Final EIR/Response to Comments by the Planning Commission.

Case File Number ER15001

STAFF RECOMMENDATION

Staff recommends that the Planning Commission take public testimony and provide comments to staff on the Mountain View Cemetery Expansion Project Draft EIR.

Prepared by:

Catherine Payne, Planner IV

Reviewed by:

Robert Merkamp, Development Planning Manager Bureau of Planning

Reviewed by:

Darin Ranelletti, Deputy Director Bureau of Planning

Approved for forwarding to the Planning Commission:

Rachel Flynn, Director Department of Planning & Building

Attachments:

- A. Proposed Project Plans, dated May 4, 2016
- B. Draft EIR Notice of Availability
- C. Mountain View Cemetery Expansion Project Draft EIR (provided under separate cover to the Planning Commission and available to the public at the Planning Department offices and on the web at: http://www2.oaklandnet.com/government/o/PBN/OurOrganization/PlanningZoning/OAK058861 and at http://oaklandnet/home/government/o/PBN/OurServices/Application/DOWD009157

Case File Number ER15001

ATTACHMENT A: PROPOSED PROJECT PLANS, DATED May 4, 2016



DESIGN REVIEW COMMITTEE MEETING

CITY OF OAKLAND

MOUNTAIN VIEW CEMETERY NEW PLOT 82, 98, 5 PANHANDLE OAKLAND, CA

MAY 64, 2015

SWa

CONTENTS

OBJECTIVES

SITE CONTEXT + ANALYSIS

EXISTING CONDITIONS + VIEWS

OVERALL PLAN

ACCESSIBILITY PLAN

TREE IMPACT PLAN

PRELIMINARY PLANTING PLAN

PRELIMINARY PLANTING PALETTE

SITE MATERIAL EXAMPLES

PLAN ENLARGEMENTS, SECTIONS, + PERSPECTIVES


TYPICAL GRADING SECTIONS

MOUNTAIN VIEW CEMETERY May 2016



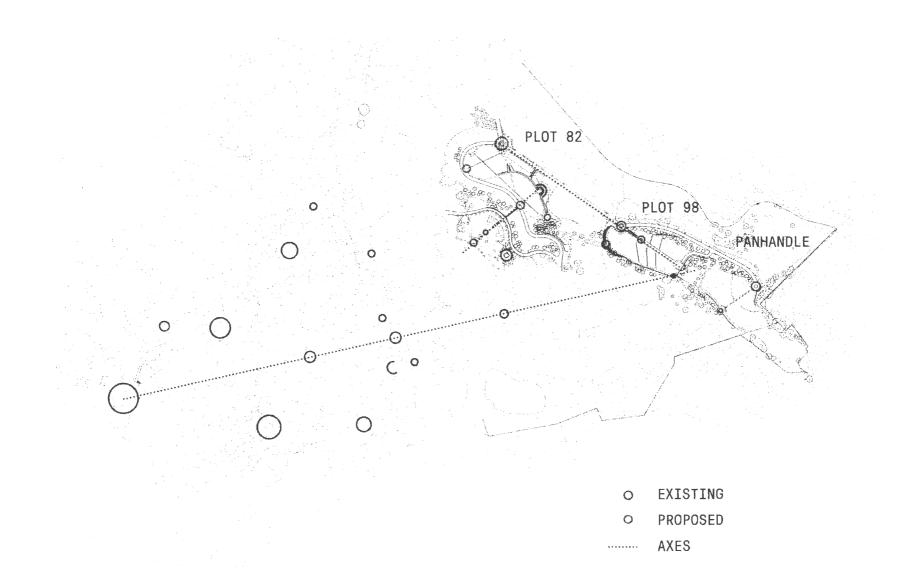
OBJECTIVES

*CREATE additional local community burial space (another 15-20 years) *INFILL areas previously leapfrogged, rather than expanding outward *CONVERT steep, unstable land to permanently improved cemetery lands *MEET local needs for view site burials with upright monuments *RESPECT the cemetery's historic design and its context *DESIGN the project to fit the site and budget *CONTINUE to build the endowment care fund, essential to long-term cemetery service, events, and maintenance *FUND improvements to historic areas, new tree planting, and community events *PLAN and design such that rough grading for all three sites occurs at one time and all soil remains on site (none trucked off site)



SWA [4]

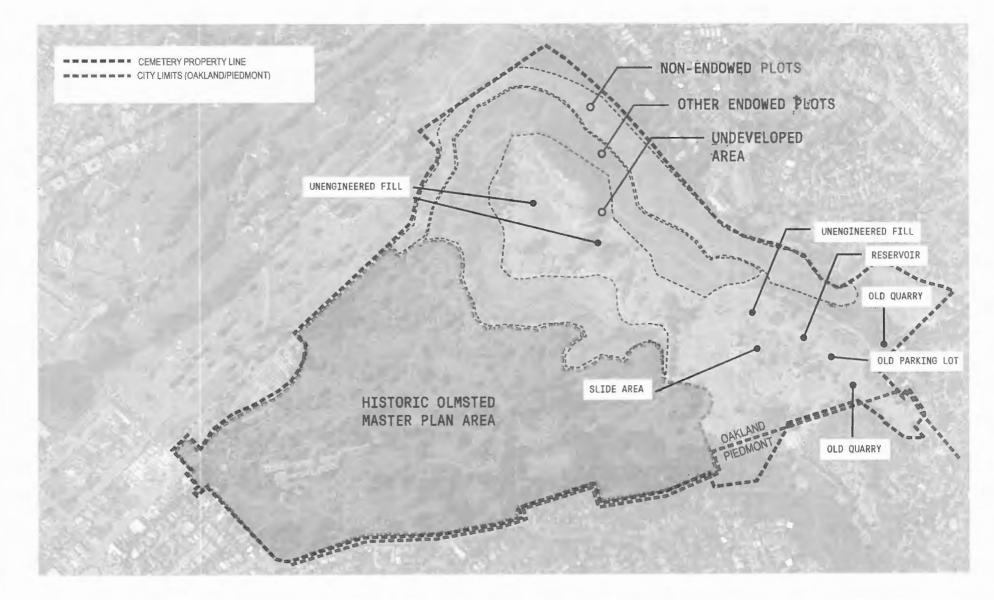
CEMETERY BOUNDARY MOUNTAIN VIEW CEMETERY May 2016



ENHANCING AND EXPANDING ALIGNMENTS AND NODES

MOUNTAIN VIEW CEMETERY May 2016

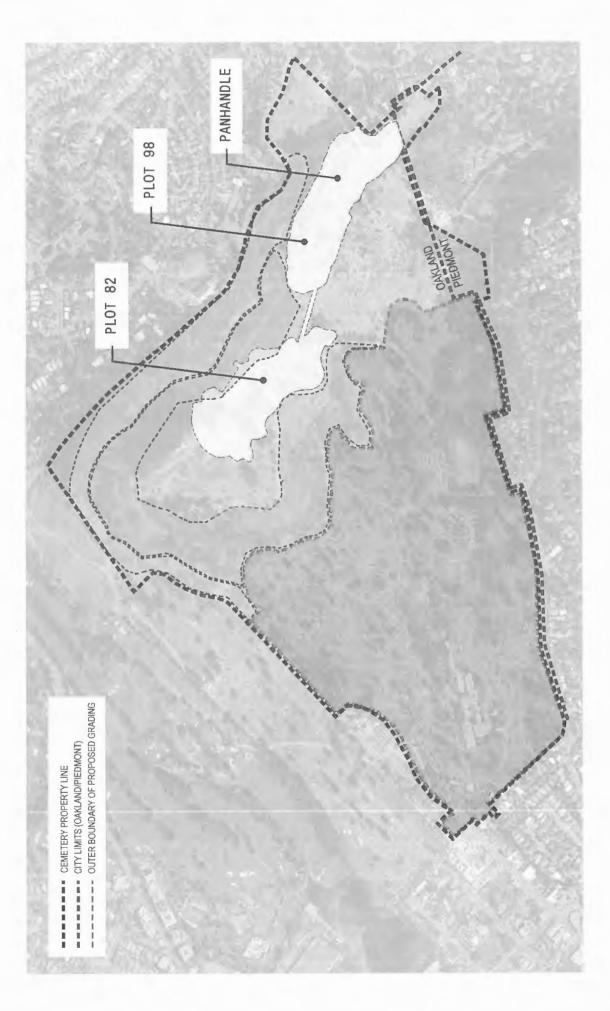




EXISTING DEVELOPED AREAS

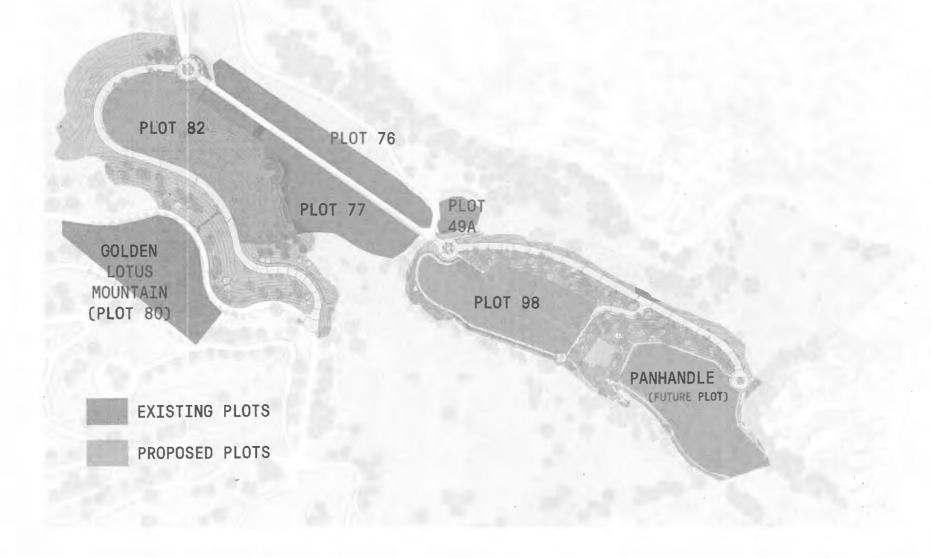
SWA

MOUNTAIN VIEW CEMETERY May 2016



PROPOSED PROJECT LOCATION MOUNTAIN VIEW CEMETERY May 2016

SWA IT



EXISTING AND PROPOSED PLOT DIAGRAM

MOUNTAIN VIEW CEMETERY May 2016

North SWa



A: LOOKING UPHILL AND NORTHEAST TO PLOT 77 AND PLOT 82

EXISTING SITE CONDITIONS MOUNTAIN VIEW CEMETERY May 2016

SWa



SLOPE DOWN TO PLOT 81 (GOLDEN LOTUS MOUNTAIN) LOOKING NORTHWEST



LOOKING UPHILL AND NORTHEAST TO PLOT 82

EXISTING SITE CONDITIONS, PLOT 82

MOUNTAIN VIEW CEMETERY May 2016



EXISTING PLOT 77 AND HILL 500 BEYOND, LOOKING NORTHWEST



PLOT 77, ROAD UP TO PLOT 98 BEYOND, LOOKING SOUTHEAST

SWa





HAUL ROAD LOOKING SOUTH



LOOKING NORTHWEST FROM THE EDGE OF PLOT 98



LOOKING NORTHWEST TOWARDS HILL 500

EXISTING SITE CONDITIONS, PLOT 98

MOUNTAIN VIEW CEMETERY May 2016



AT EXISTING GATE, LOOKING SOUTHEAST





C: PANHANDLE LOOKING FROM STARK KNOWLES PLACE (OUTSIDE CEMETERY) WEST

EXISTING CONDITIONS







LOOKING NORTHEAST, CEMETERY BOUNDARY ON RIGHT



LOOKING NORTH TO UPPER ROCKRIDGE



LOOKING FROM CLAREWOOD TO PANHANDLE SITE EAST RIDGE



MOUNTAIN VIEW CEMETERY May 2016




LOOKING EAST TOWARDS STARK KNOWLES PLACE FROM OLD PARKING LOT






EXISTING CONDITIONS VIEW WITH PROPOSED PLOTS MOUNTAIN VIEW CEMETERY May 2016

SWA [15]



EXISTING CONDITIONS VIEW 3A WITH PROPOSED PLOTS MOUNTAIN VIEW CEMETERY MAY 2016

SWa [16]



EXISTING CONDITIONS VIEW 4B WITH PROPOSED PLOTS MOUNTAIN VIEW CEMETERY May 2016

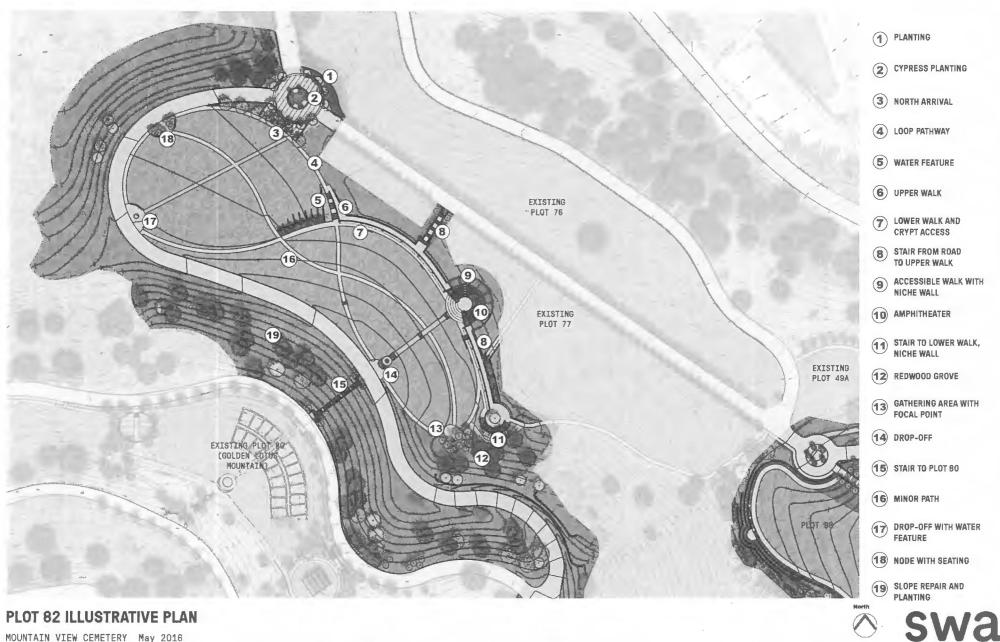
SWa



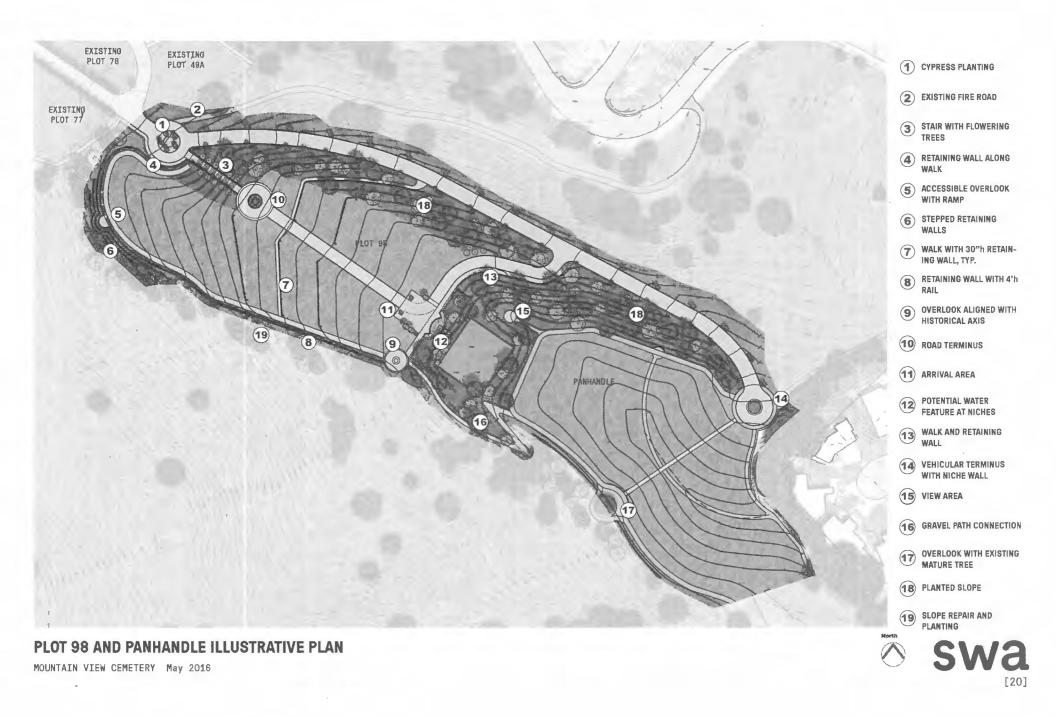
PLOT 82, 98, AND PANHANDLE ILLUSTRATIVE PLAN MOUNTAIN VIEW CEMETERY May 2016

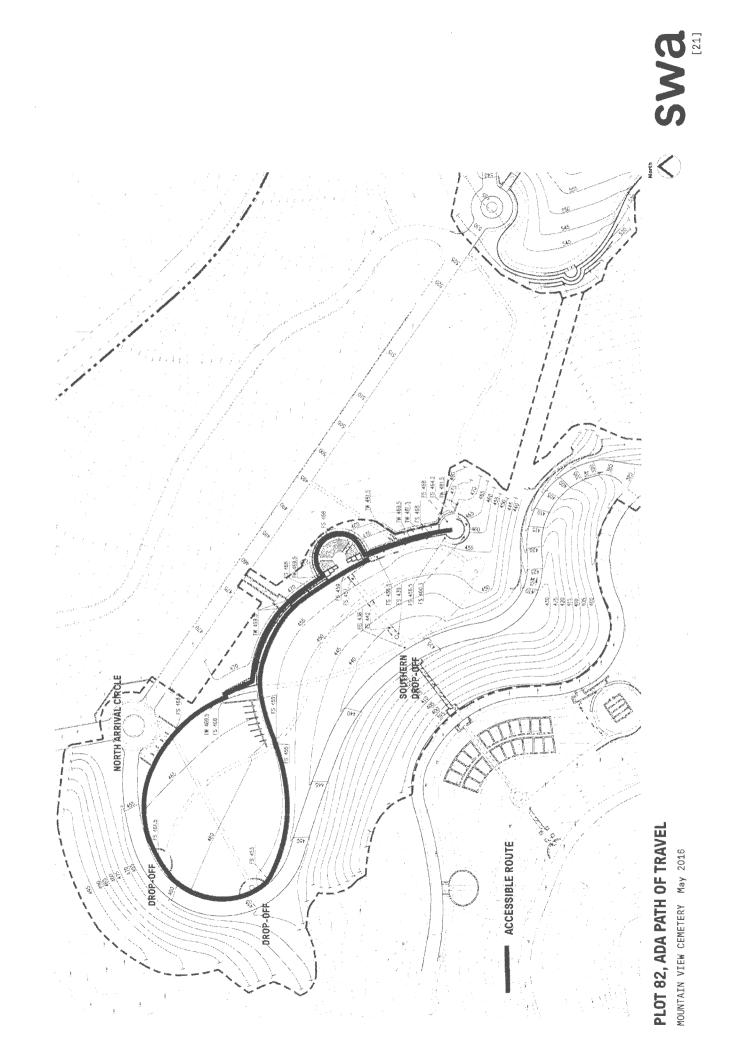
SWA Isl

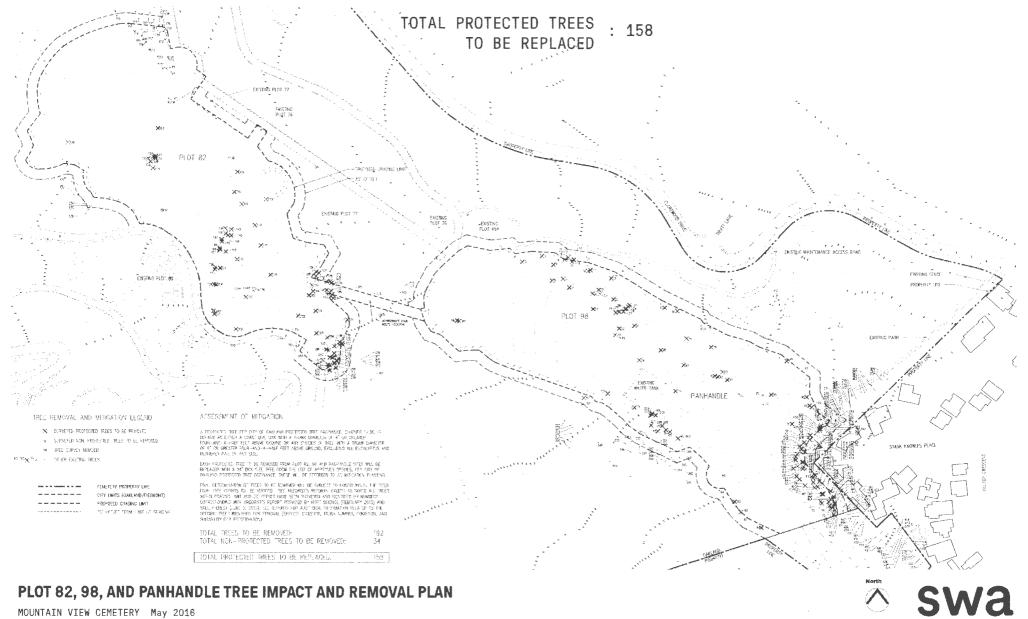
MOUNTAIN VIEW CEMETERY May 2016



[19]



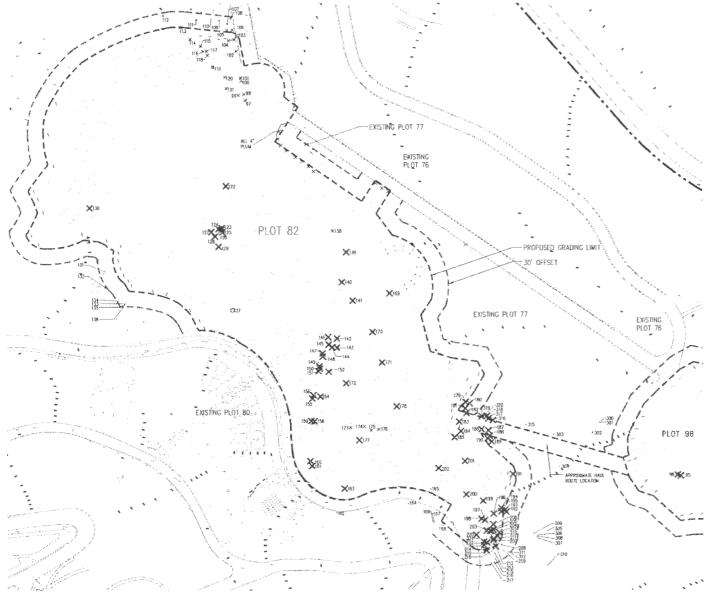




PLOT 82, 98, AND PANHANDLE TREE IMPACT AND REMOVAL PLAN

MOUNTAIN VIEW CEMETERY May 2016

[22]



PLOT 82, TREE IMPACT AND REMOVAL ENLARGEMENT

MOUNTAIN VIEW CEMETERY May 2016



CEMETERY PROPERTY LINE ----------30° HE SET FROM UNIT OF ORACING

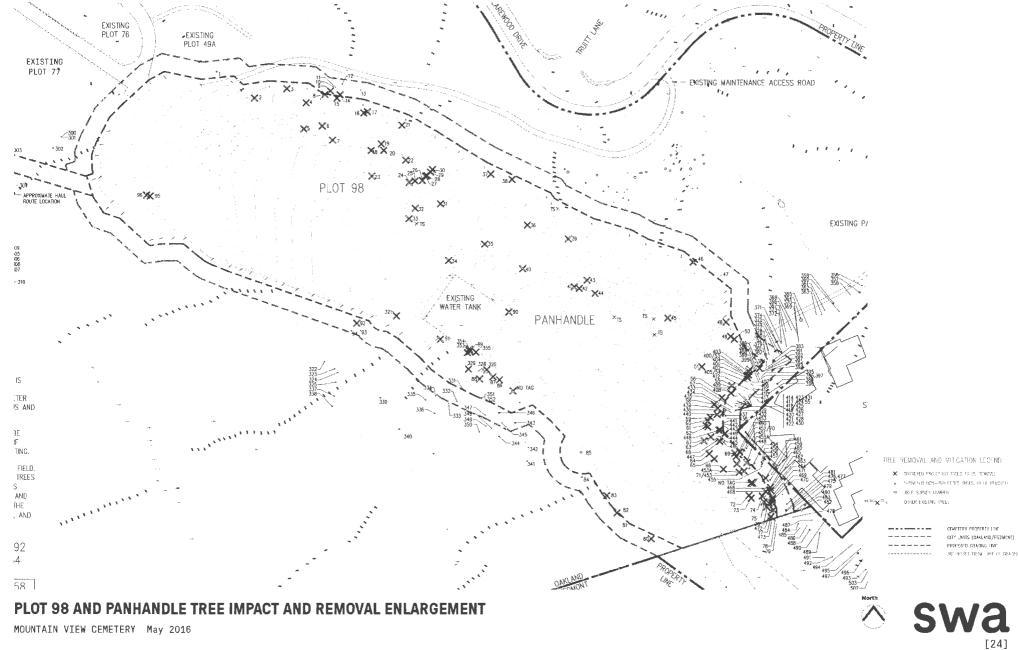
W. IREE SUPPEY MUNRER GIHER EXISTING TREE

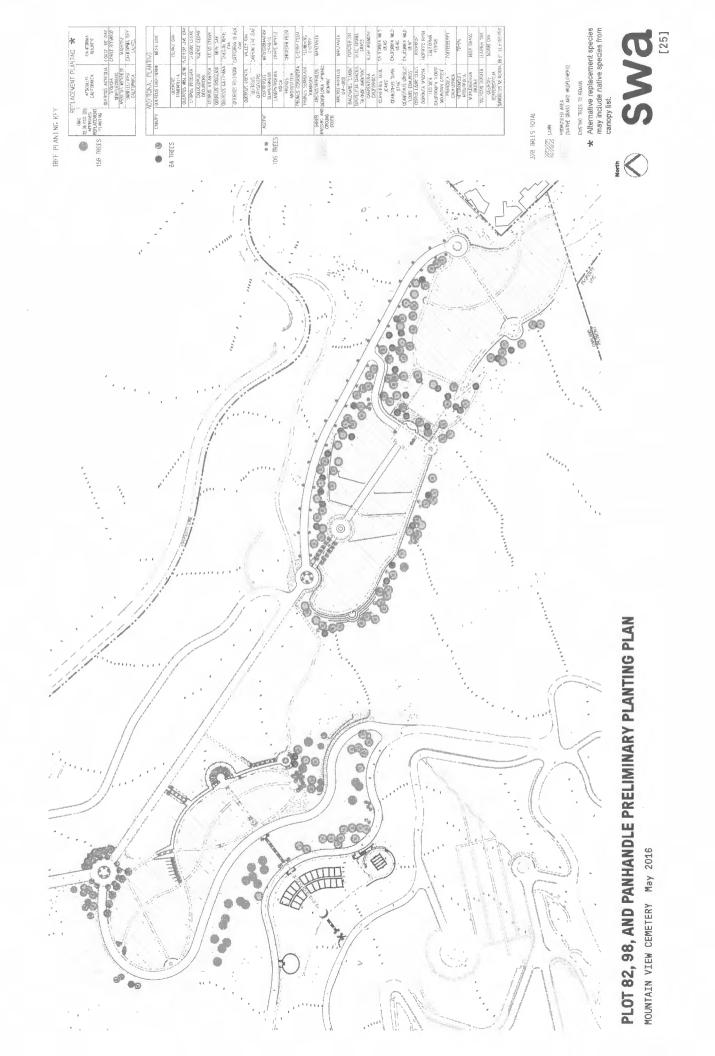
TREE REMOVAL AND VITICATION LECEND.

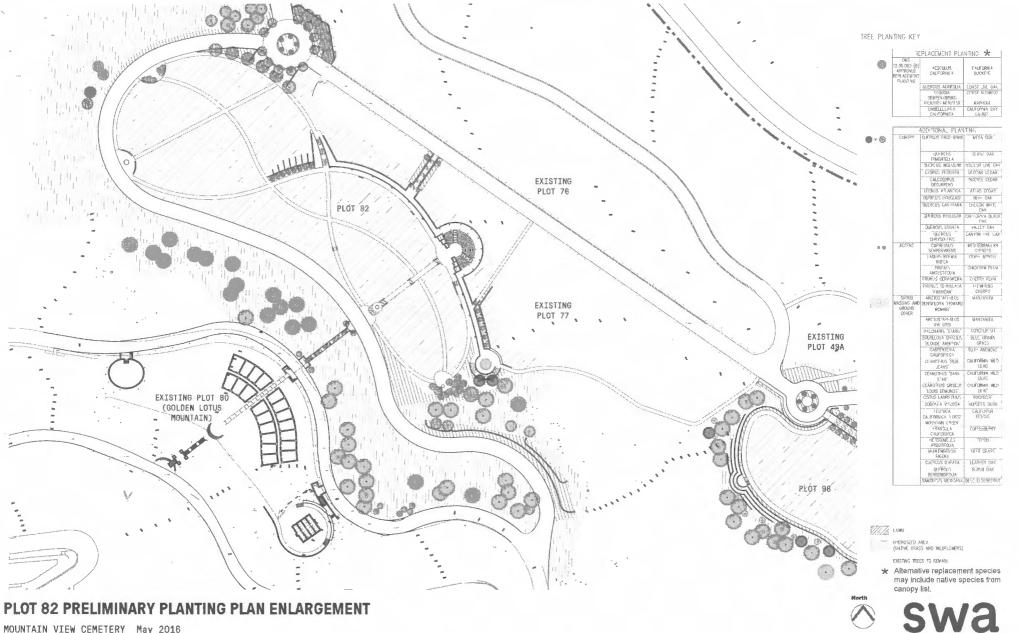
× SURVEYOR PROTECTED FREES TO 25 PERIOD C

CITY LIVIES (OAKLAND/PIEDMONT) EPOPOSID, GRADING LIMIT

SHERING HOM-PROTECTION REES IN THE BROOM

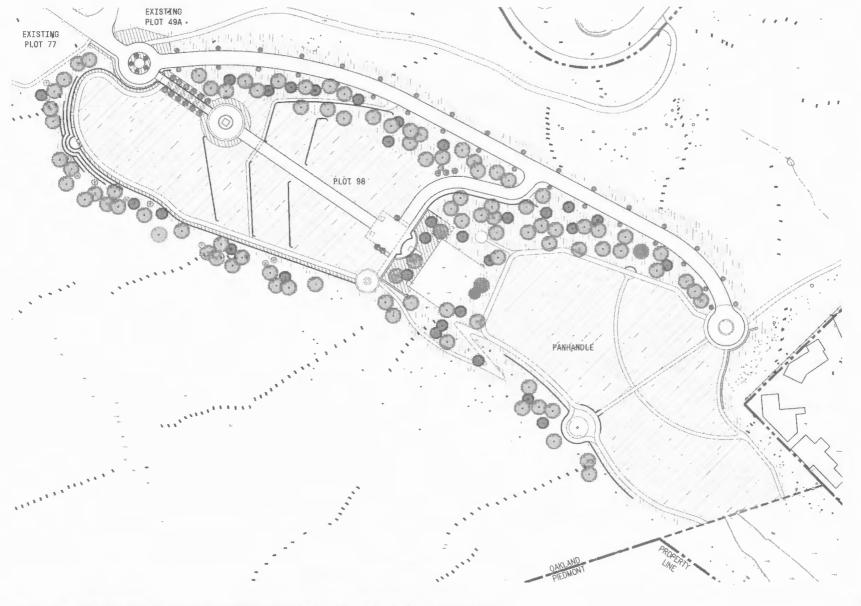






MOUNTAIN VIEW CEMETERY May 2016

[26]



PLOT 92 AND PANHANDLE PRELIMINARY PLANTING PLAN ENLARGEMENT

TREE PLANTING KEY



TANN

HYDROSLED AREA (HATIVE GRASS AND MILDFLOWERS)

EXISTING TREES TO REMAIN

 Alternative replacement species may include native species from canopy list.

SWa

AESCULUS CALIFORNICA

QUERCUS CHRYSOLEPIS

QUERCUS AGRIFOLIA



QUERCUS GARRYANA



CUPRESSUS SEMPERVIRENS



CALOCEDRUS DECURRENS



QUERCUS LOBATA



PRUNUS SERRULATA 'KWANZAN'

PLOT 82, 98, AND PANHANDLE PRELIMINARY PLANTING PALETTE

MOUNTAIN VIEW CEMETERY May 2016



QUERCUS ENGELMANII

QUERCUS TOMENTELLA



QUERCUS WISLIZENII



SEQUOIA SEMPERVIRENS



CEDRUS DEODORA

CEDRUS ATLANTICA



PRUNUS ANGUSTIFOLIA



LAGERSTROEMIA INDICA

PLOT 82, 98, AND PANHANDLE PRELIMINARY PLANTING PALETTE

MOUNTAIN VIEW CEMETERY May 2016



ARCTOSTAPHYLOS DENSIFLORA 'HOWARD MCMINN'

CARPENTERIA CALIFORNICA

DODONAEA VISCOCA



FRANGULA CALIFORNICA

QUERCUS DURATA



SAMBUCUS MEXICANA



MUHLENBERGIA RIGENS



FESTUCA IDAHOENSIS

PLOT 82, 98, AND PANHANDLE PRELIMINARY PLANTING PALETTE







STABILIZED GRAVEL



DECOMPOSED GRANITE

GROUNDCOVER AND PAVERS

TEXTURED STONE PAVERS



SMOOTH STONE PAVERS



PAVER IN LAWN



INTEGRAL COLOR CONCRETE



PLOT 82, 98, AND PANHANDLE PAVING MATERIAL EXAMPLES





CONCRETE

CONCRETE WITH CHEEK WALL



SMOOTH CUT STONE



LIGHTLY TEXTURED STONE
WALLS



SEMI-IRREGULAR FITTED STONE



NATURAL FIT STONE




FITTED STONE **STEPS**

STONE AND GRASS

PLOT 82, 98, AND PANHANDLE STEP AND WALL MATERIAL EXAMPLES





PLOT 82, 98, AND PANHANDLE NICHE AND CRYPT WALL EXAMPLES

MOUNTAIN VIEW CEMETERY May 2016




SEATING

RAILING

PLANTER

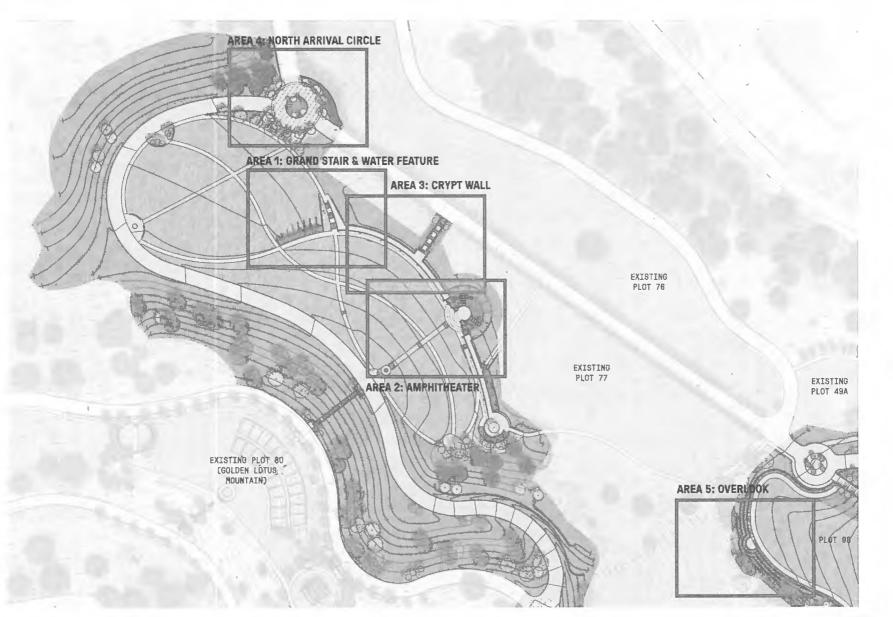
PLOT 82, 98, AND PANHANDLE SITE FURNISHING EXAMPLES

MOUNTAIN VIEW CEMETERY May 2016



PLOT 82, 98, AND PANHANDLE WATER FEATURE EXAMPLES

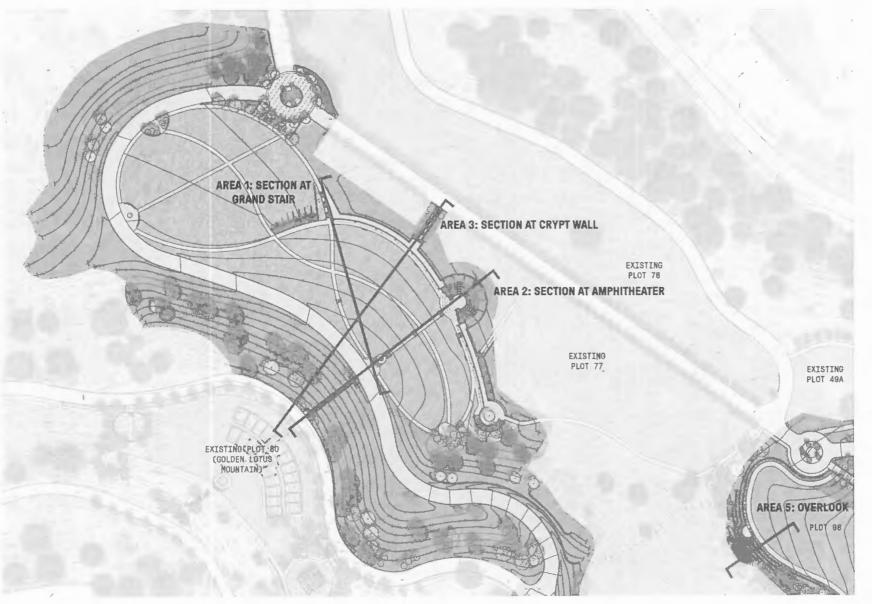
MOUNTAIN VIEW CEMETERY May 2016



PLAN ENLARGMENTS KEY

MOUNTAIN VIEW CEMETERY May 2016

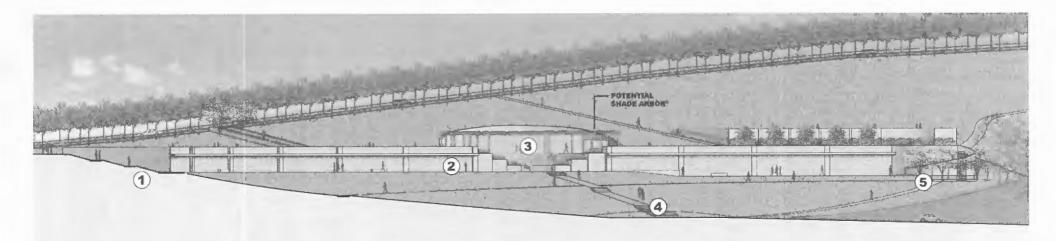
North SWa



SECTIONS KEY



AREA 1: SECTION AT GRAND STAIR



*Subject to Cost and Feasibility

(1) GRAND STAIR



PLOT 82 SECTION MOUNTAIN VIEW CEMETERY May 2016 2 CRYPT WALL



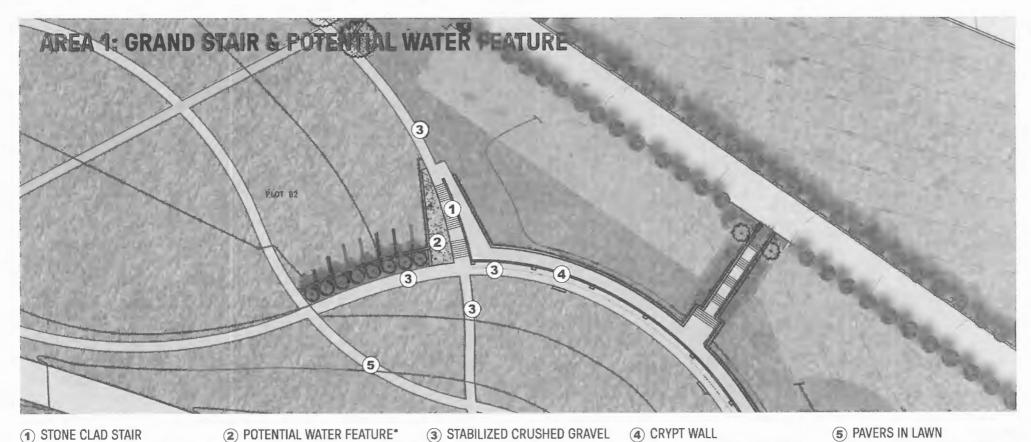
(3) AMPHITHEATER & NICHE WALL (4) DROP-OFF





(5) CHERRY GROVE





(1) STONE CLAD STAIR



*Subject to Cost and Feasibility

(3) STABILIZED CRUSHED GRAVEL








(5) PAVERS IN LAWN



[39]

PLOT 82 MATERIAL EXAMPLES MOUNTAIN VIEW CEMETERY May 2016

AREA 1: GRAND STAIR & POTENTIAL WATER FEATURE



VIEW, PLOT 82, WATER FEATURE


SWa

AREA 1: GRAND STAIR & WATER FEATURE

VIEW, PLOT 82, WATER FEATURE

SWa

AREA 2: SECTION AT AMPHITHEATER




*Subject to Cost and Feasibility



PLOT 82 SECTION MOUNTAIN VIEW CEMETERY May 2016

[42]





PLOT 82 MATERIAL EXAMPLES MOUNTAIN VIEW CEMETERY May 2016

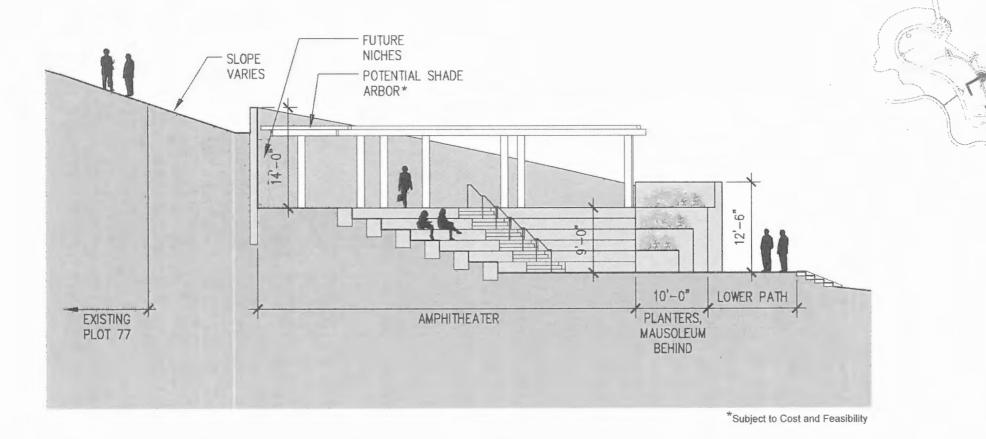







[43]

AREA 2: AMPHITHEATER



PLOT 82 AMPHITHEATER SECTION

MOUNTAIN VIEW CEMETERY May 2016




VIEW, PLOT 82, AMPHITHEATER MOUNTAIN VIEW CEMETERY May 2016

oubject to Cost and Feasibility

SWA [45]

AREA 2: AMPHITHEATER & SOUTH DROP OFF




*Subject to Cost and Feasibility

SWa

MOUNTAIN VIEW CEMETERY May 2016

VIEW, PLOT 82, AMPHITHEATER

AREA 3: SECTION AT CRYPT WALL



*Subject to Cost and Feasibility

(1) STAIR



(2) UPPER WALK







RETAINING WALL (4)

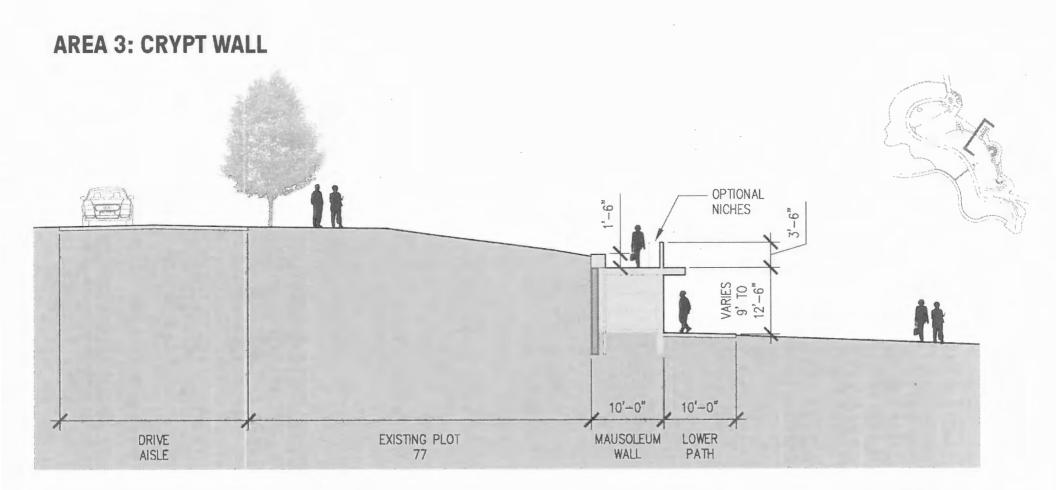


(5) REDWOOD GROVE



swa [47]




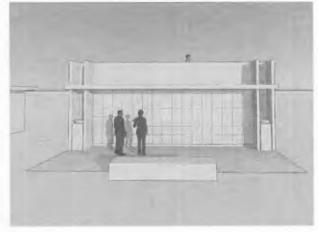


PLOT 82 CRYPT WALL SECTION

SWa

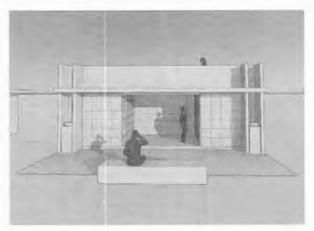
AREA 3: CRYPT WALL





CRYPTS, FRONT FACE


NICHES, FRONT FACE



NICHES WITH SMALL ALCOVE








NICHES WITH LARGE ALCOVE




AREA 3: CRYPT WALL



1 STONE

(2) STONE



3 CONCRETE




(5) STABILIZED GRUSHED GRAVEL



PLOT 82 MATERIAL EXAMPLES MOUNTAIN VIEW CEMETERY May 2016

[50]



PLANTING 1

2 SEATING





(4) SPECIAL PAVING

(5) STABILIZED CRUSHED GRAVEL



PLOT 82 MATERIAL EXAMPLES MOUNTAIN VIEW CEMETERY May 2016

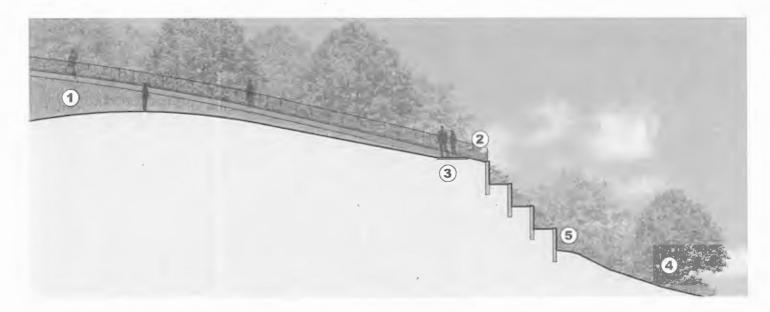
swa [51]

AREA 4: NORTH ARRIVAL CIRCLE

VIEW, PLOT 82, NORTH ARRIVAL CIRCLE



AREA 5: OVERLOOK



1 PLOTS



PLOT 98 SECTION MOUNTAIN VIEW CEMETERY May 2016 2 VIEWPOINT










(4) RESTORATION PLANTING


5 RETAINING WALLS



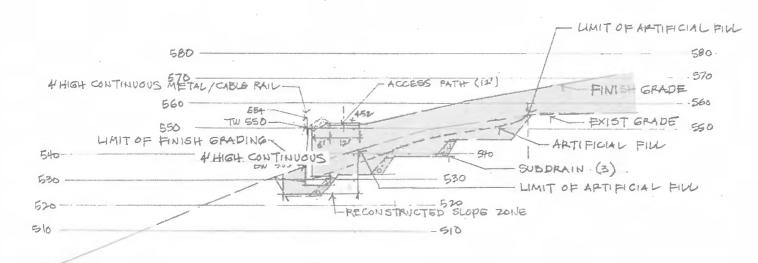
[53]




PLOT 98 MATERIAL EXAMPLES MOUNTAIN VIEW CEMETERY May 2016



VIEW, PLOT 98, OVERLOOK MOUNTAIN VIEW CEMETERY MAY 2016



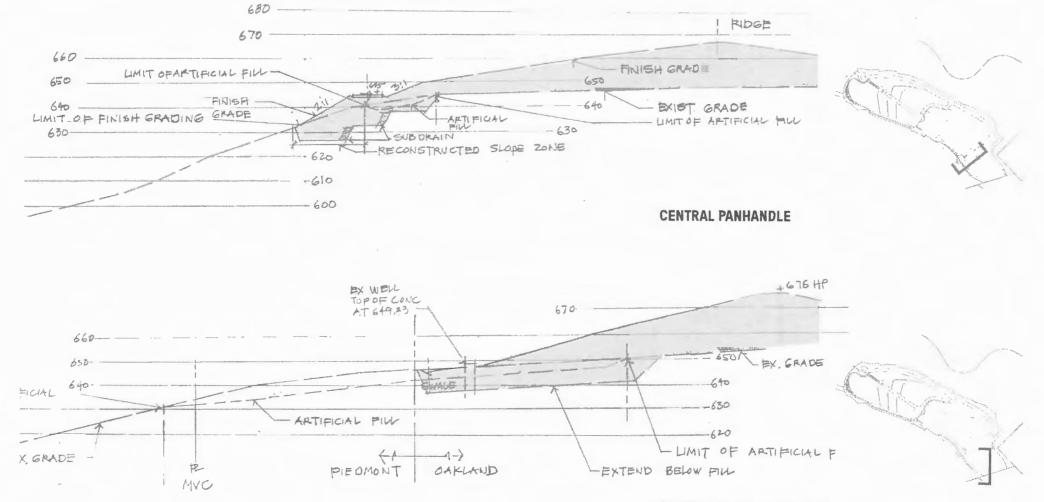


swa

[56]

CENTRAL PLOT 98

TYPICAL GRADING SECTIONS, PLOT 98



SOUTHEASTERN PANHANDLE

TYPICAL GRADING SECTIONS, PANHANDLE

MOUNTAIN VIEW CEMETERY May 2016

ATTACHMENT B: DRAFT EIR NOTICE OF AVAILABILITY

CITY OF OAKLAND



DALZIEL BUILDING • 250 FRANK H. OGAWA PLAZA • SUITE 3315 • OAKLAND, CALIFORNIA 94612

Planning and Building Department Bureau of Planning (510) 238-3941 FAX (510) 238-6538 TDD (510) 238-3254

COMBINED NOTICE OF RELEASE AND AVAILABILITY OF THE DRAFT ENVIRONMENTAL IMPACT REPORT AND NOTICE OF PUBLIC HEARINGS ON THE MOUNTAIN VIEW CEMETERY EXPANSION PROJECT

PROJECT TITLE:	Mountain View Cemetery Expansion Project
CASE NO.	ER15-001
PROJECT SPONSOR:	Mountain View Cemetery Association, Jeff Lindeman
PROJECT LOCATION:	5000 Piedmont Avenue, Oakland; APN 048A700200302

DESCRIPTION OF PROJECT:

Mountain View Cemetery seeks development of portions of the less developed upper one-third of the cemetery to accommodate projected future need for additional burial sites. The proposed project includes development plans for three separate but interrelated development plots on the Cemetery property, all of which are entirely within the City of Oakland and the cemetery property. Each of the new development sites will be connected to the others by extensions of existing on-site roadways. The intent of the project is to develop new burial lots that are moderately flat, but which provide a gentle pitch to the west, offering panoramic views of the San Francisco Bay and skyline. The environmental review process is consistent with CEQA and local requirements, as further detailed below.

ENVIRONMENTAL REVIEW: A Draft Environmental Impact Report (DEIR) was prepared for the project under the requirements of the California Environmental Quality Act (CEQA), pursuant to Public Resources Code Section 21000 *et. seq.* The DEIR analyzes potentially significant environmental impacts in the following environmental categories: Aesthetics, Air Quality, Biological Resources, Cultural and Historic Resources, Geology and Soils, Hazards and Hazardous Materials, Hydrology and Water Quality and Noise. The Draft EIR does not identify any significant and unavoidable environmental impacts potentially resulting from the proposed project. Copies of the DEIR are available for review or distribution to interested parties at no charge at the Department of Planning and Building, Bureau of Planning, 250 Frank H. Ogawa Plaza, Suite 2114, Oakland, CA 94612, Monday through Friday, 8:30 a.m. to 5:00 p.m. The Draft EIR may also be reviewed at the following websites: <u>http://www2.oaklandnet.com</u>/<u>Government/o/PBN/OurServices/Application/DOWD009157.htm</u> and http://www2.oaklandnet.com/government/o/PBN/OurOrganization/PlanningZoning/OAK05886.

PUBLIC HEARINGS: The City Planning Commission will conduct a public hearing on the Draft EIR for the project on Wednesday, July 20, 2016, at 6:00 p.m. in Sgt. Mark Dunakin Hearing Room 1, City Hall, 1 Frank H. Ogawa Plaza, Oakland, CA 94612.

The Landmarks Preservation Advisory Board will conduct a public hearing on the Draft EIR for the project on Monday, July 11, 2016, at 6:00 p.m. in Sgt. Mark Dunakin Hearing Room 1, City Hall, 1 Frank H. Ogawa Plaza, Oakland, CA 94612.

The City of Oakland is hereby releasing this Draft EIR, finding it to be accurate and complete and ready for public review. Members of the public are invited to comment on the EIR and the project. There is no fee for commenting, and all comments received will be considered by the City prior to finalizing the EIR and making a decision on the project. Comments on the Draft EIR should focus on the sufficiency of the EIR in discussing possible impacts on the physical environment, ways in which potential adverse effects might be minimized, and alternatives to the project in light of the EIR's purpose to provide useful and accurate information about such factors. Comments may be made at the public hearings described above or in writing. Please address all written comments to Catherine Payne, Planner IV, City of Oakland, Department of Planning and Building, Bureau of Planning, 250 Frank H. Ogawa Plaza, Suite 2114, Oakland, CA 94612; (510) 238-6168 (phone); (510) 238-4730 (fax); or by e-mail at cpayne@oaklnandnet.com. Comments should be received no later than 4:00 p.m. on August 1, 2016. Please reference case number ER15-001 in all correspondence. If you challenge the environmental document or project in court, you may be limited to raising only those issues raised at the Planning Commission and Landmarks Preservation Advisory Board public hearings described above, or in written correspondence received by the Department of Planning and Building on or prior to 4:00 p.m. on August 1, 2016. After all comments are received, a Final EIR will be prepared and the Planning Commission will consider certification of the Final EIR and render a decision/make a recommendation on the project at a later meeting date to be scheduled. For further information, please contact Catherine Payne, Planner IV at (510) 238-6168 or at cpayne@oaklandnet.com.

June 15, 2016 File Number: ER15-001

DARIN RANELLETTI, Deputy Director City of Oakland Bureau of Planning Environmental Review Officer

ATTACHMENT C:

Mountain View Cemetery Expansion Project Draft EIR (provided under separate cover to the Planning Commission and available to the public at the Planning Department offices and on the web at:

http://www2.oaklandnet.com/government/o/PBN/OurOrganization/PlanningZoning/OAK0
58861 and at

http://oaklandnet/home/government/o/PBN/OurServices/Application/DOWD009157