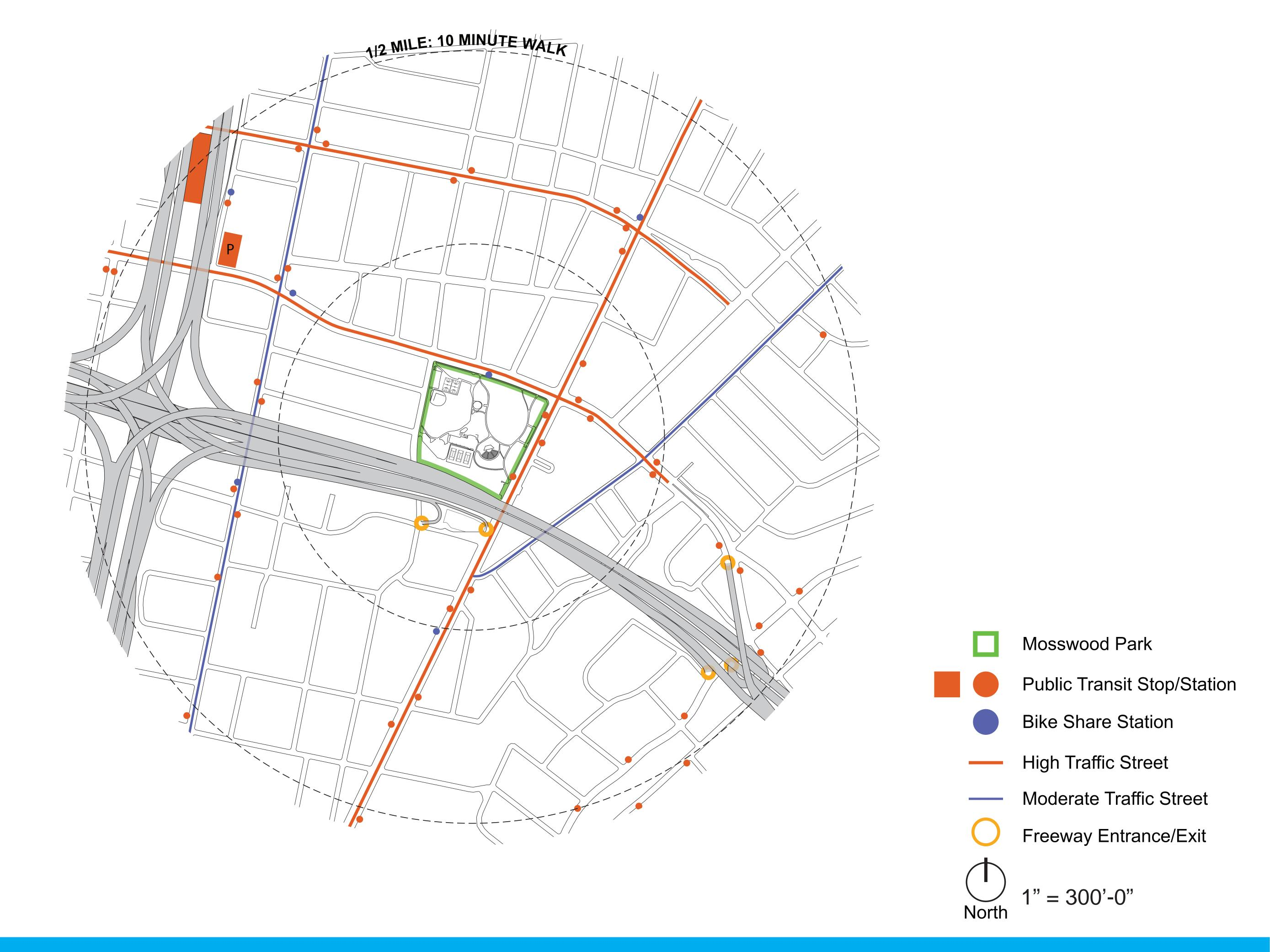
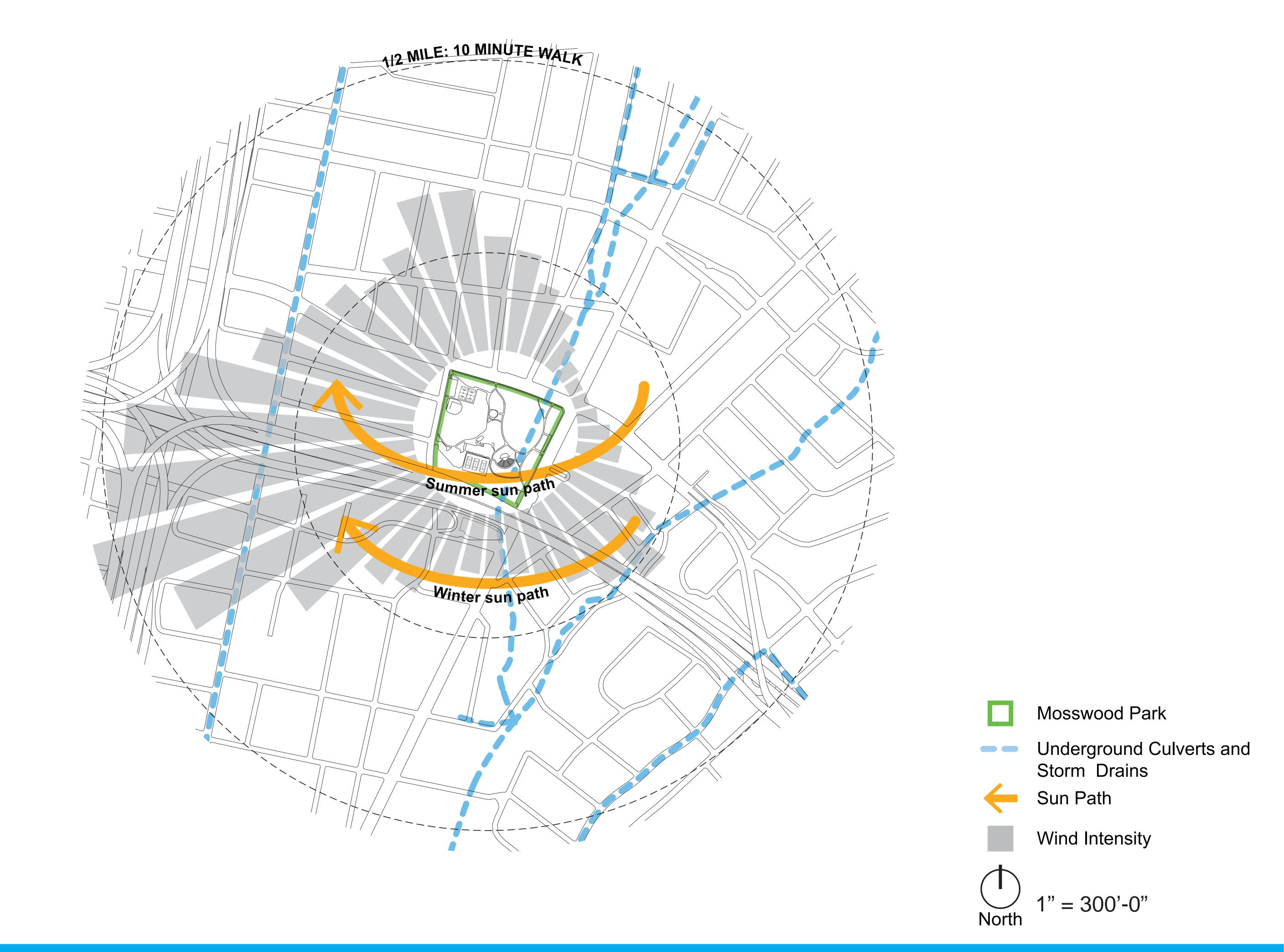
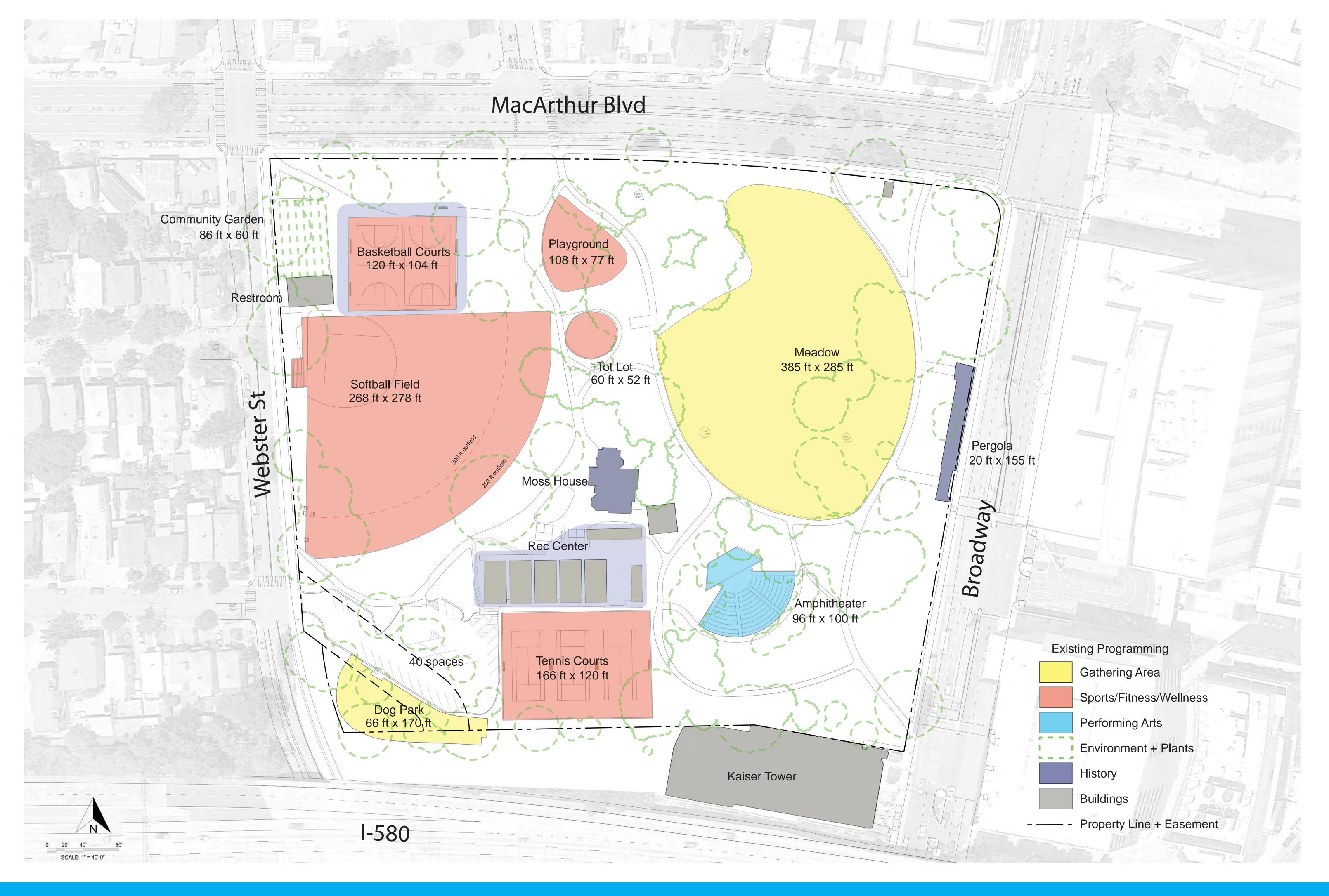


RECREATION AMENITIES NEAR MOSSWOOD PARK





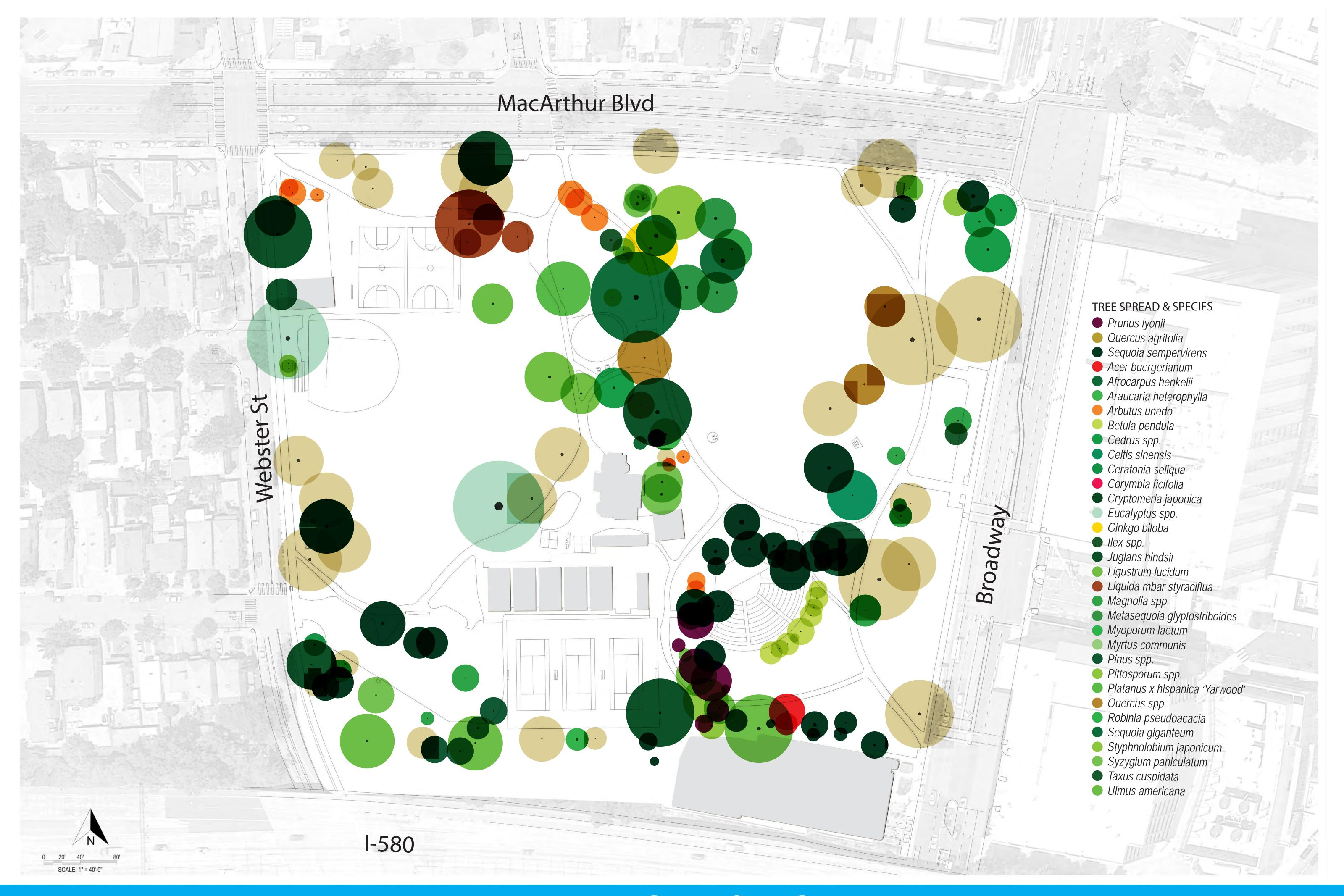




### EXISTING PROGRAMMING



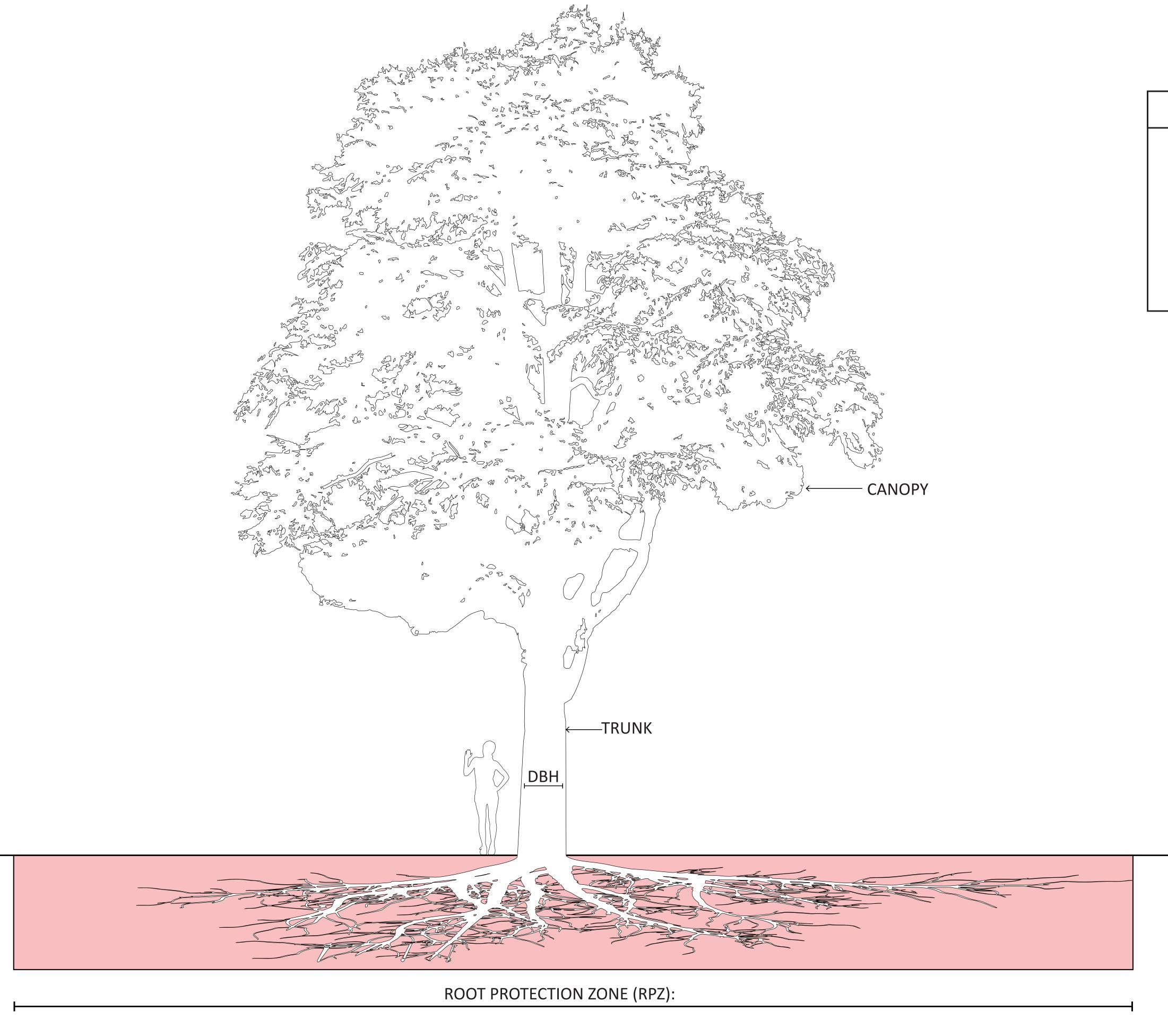
CIRCULATION



TREE SPECIES



GOOD AND FAIR TREE HEALTH WITH CRITICAL ROOT ZONE

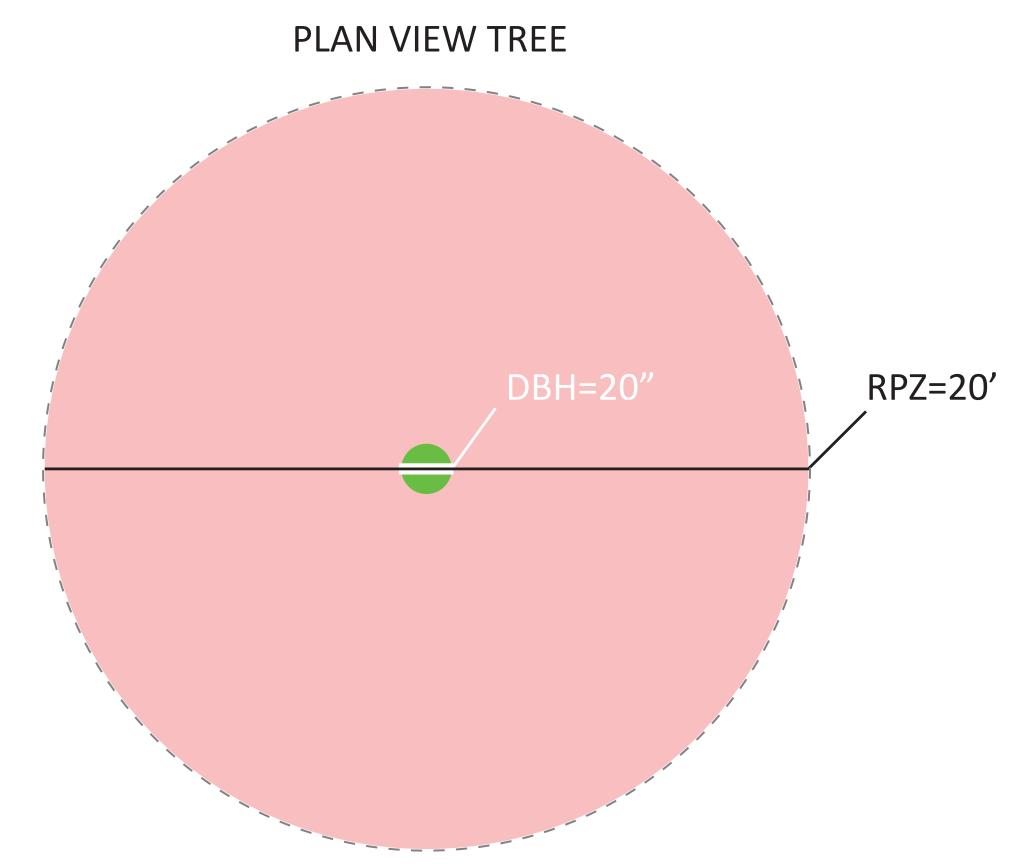


#### **RPZ INFO**

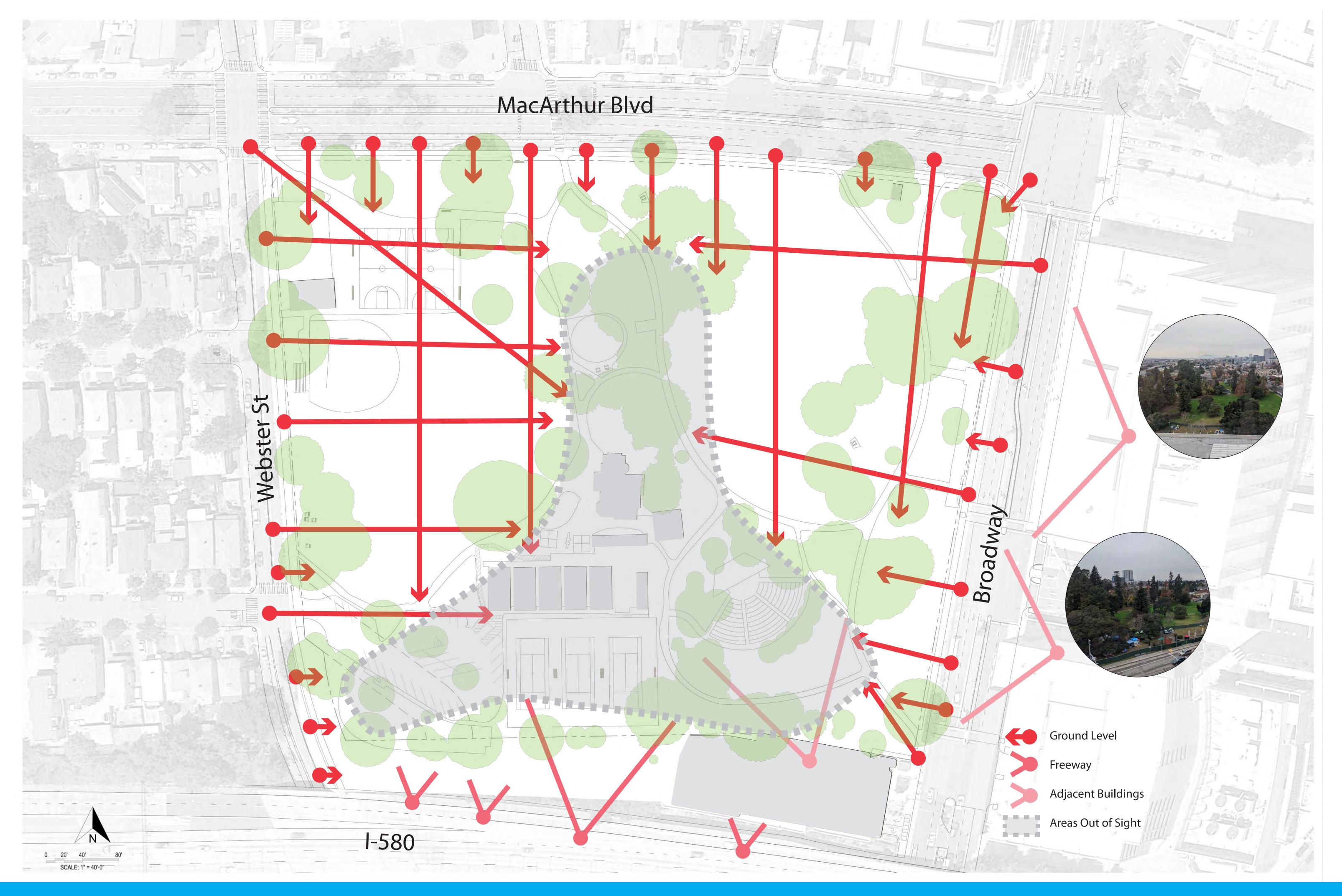
- DBH = DIAMETER AT BREAST HEIGHT
- ROOT PROTECTION ZONE (RPZ):
  One foot horizontal for every one inch of DBH
- CRITICAL ROOT ZONE: Avoid impact



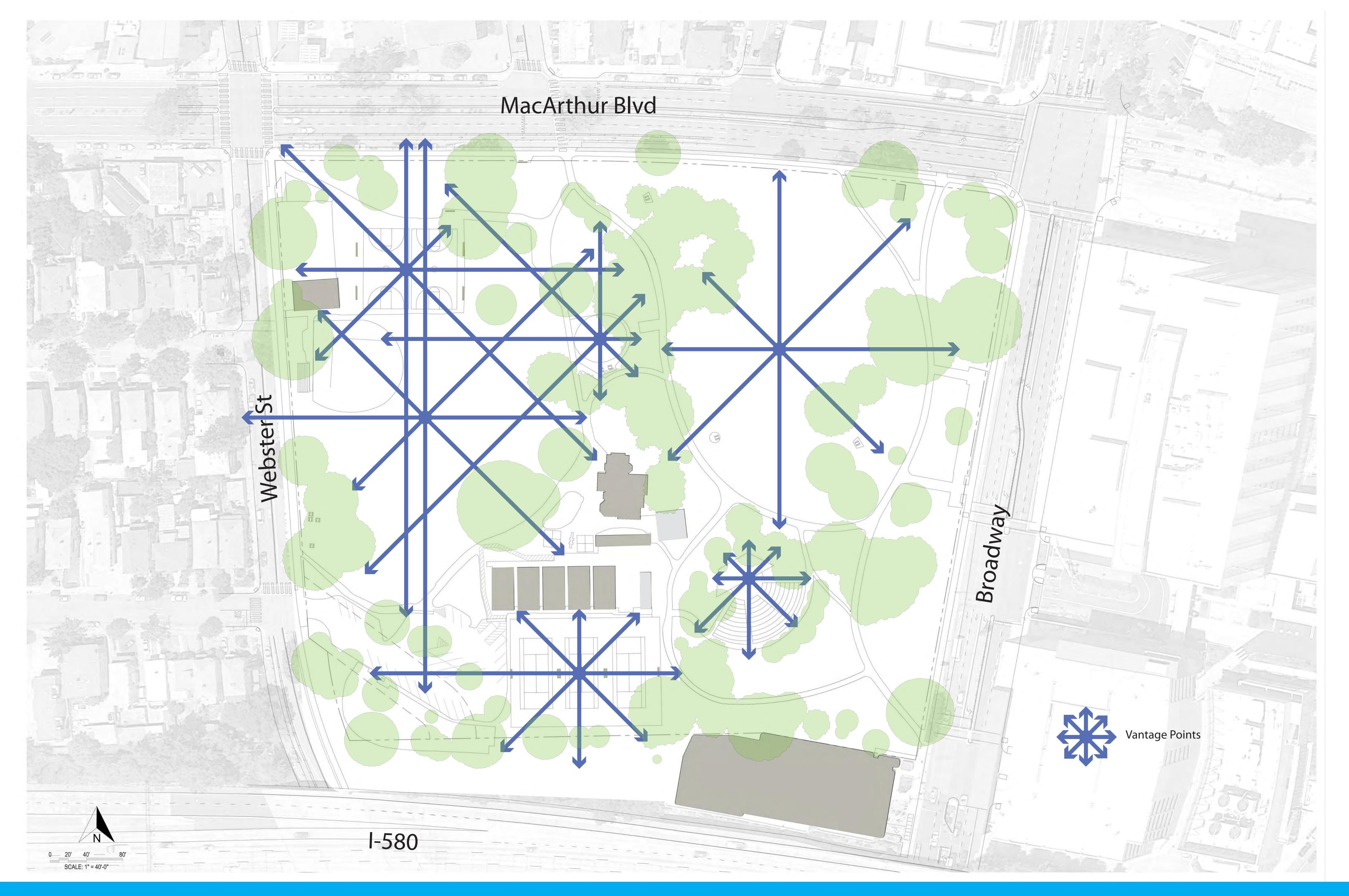
High priority trees for protection



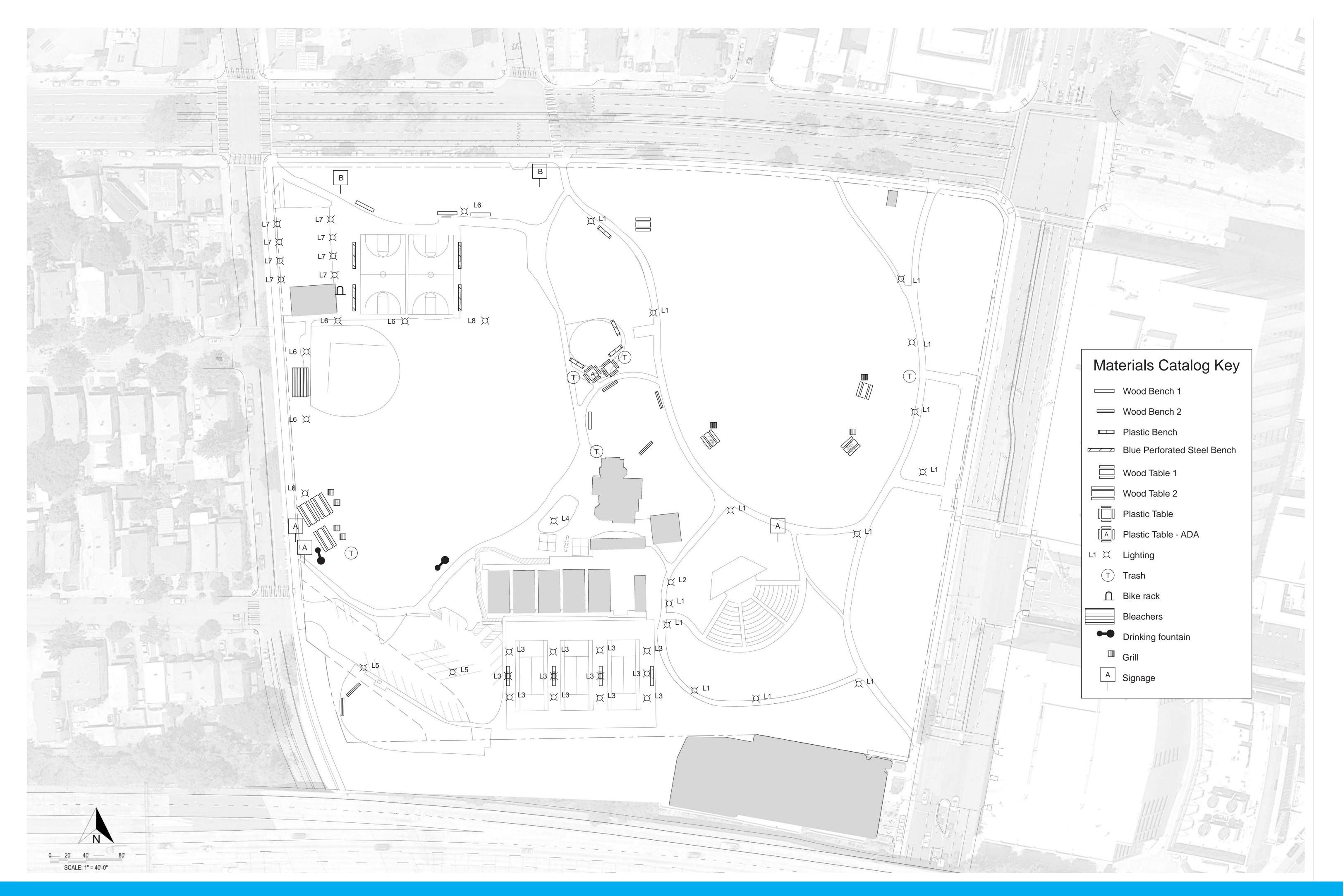
# ROOT PROTECTION ZONE



SIGHTLINES: OUTSIDE LOOKING IN



SIGHTLINES: INSIDE LOOKING OUT

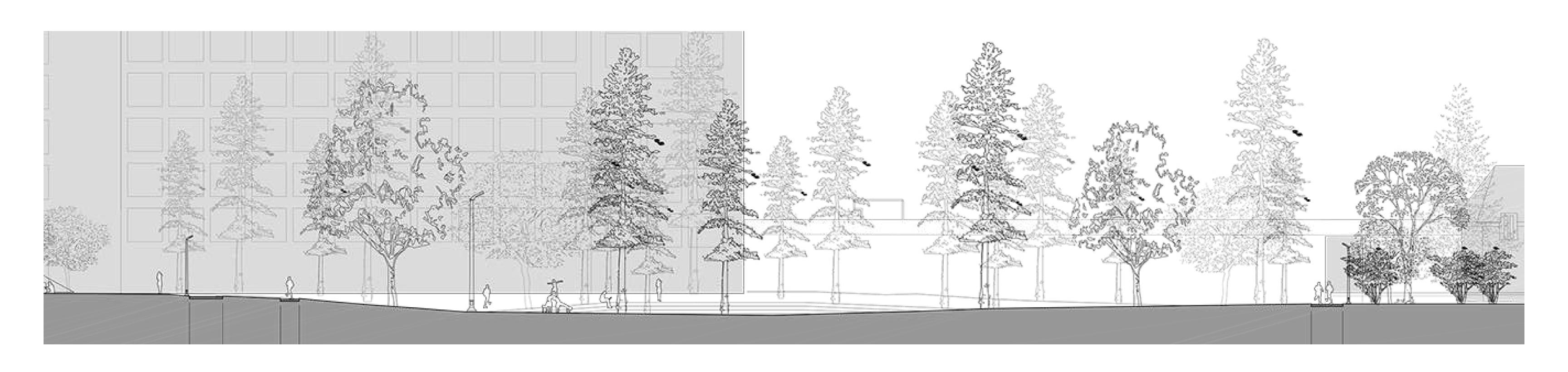


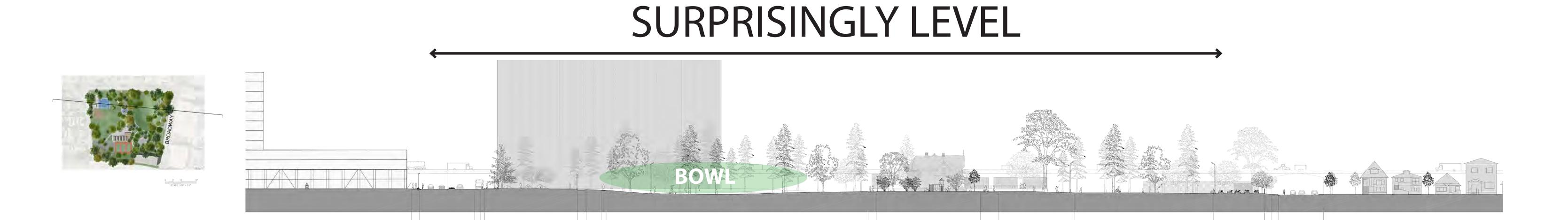
MATERIALS CATALOGUE



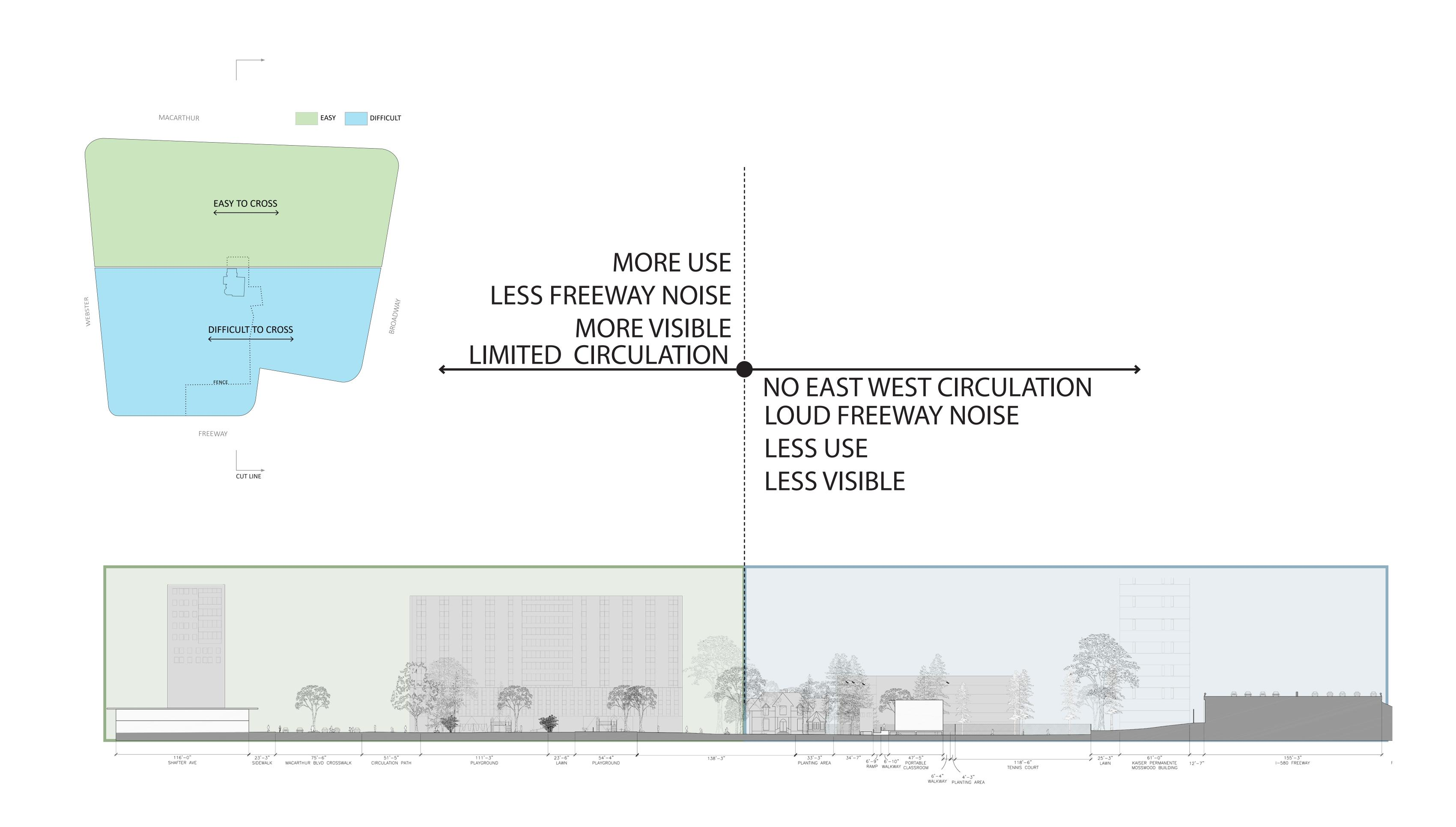
THE QUALITY OF THE LANDSCAPE IS GOOD FROM FAR AWAY, BUT AS YOU COME CLOSER THE QUALITY IS WORN OUT AND POORLY MAINTAINED

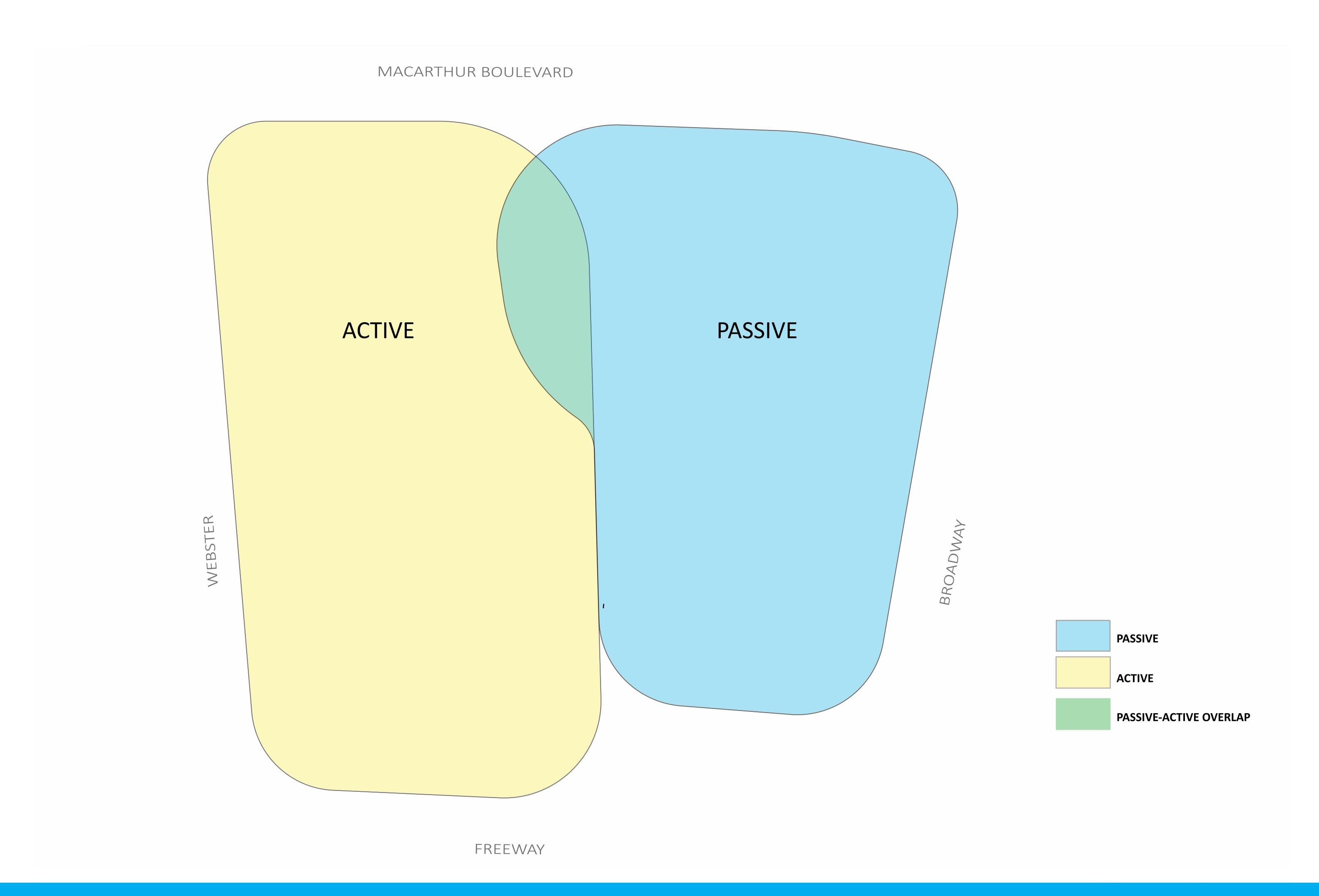
# NEAR-FAR SITE QUALITY





37TH STREET NEIGHBORHOOD





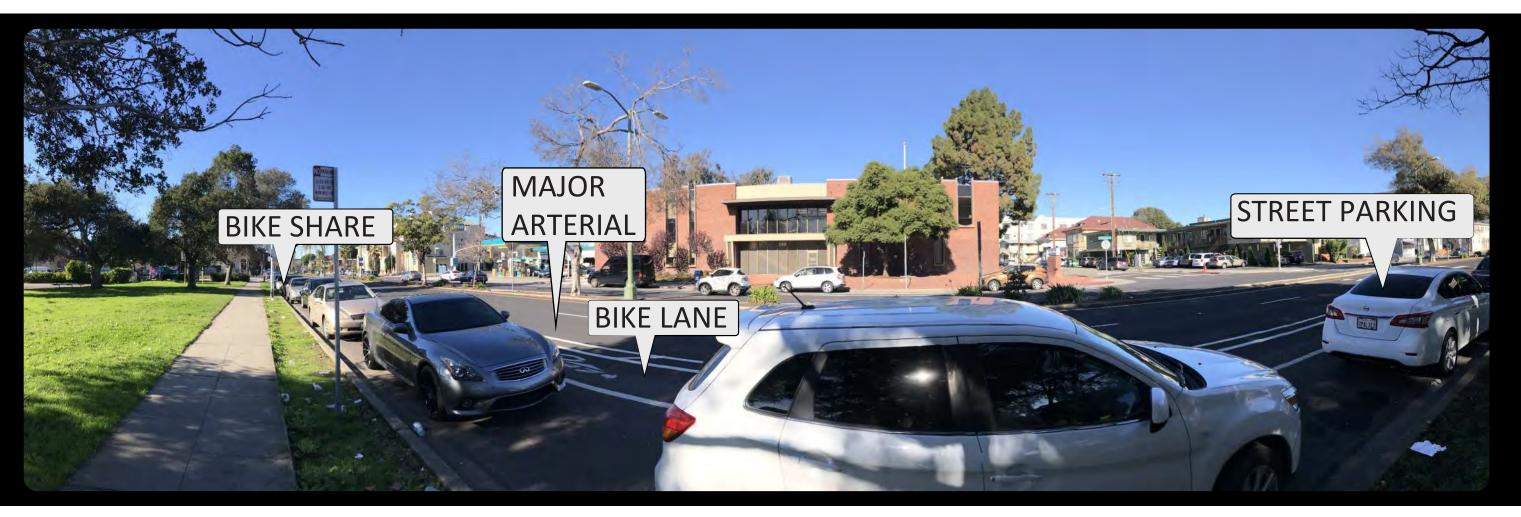
# ACTIVE-PASSIVE SITE USE



NOISE



mosswood park



# NEIGHBORHOOD COMMERCIAL

mosswood park



HOSPITAL

S HIS Mosswood park



RESIDENTIAL

mosswood park

**FREEWAY** 



FREEWAY & OFFICE



