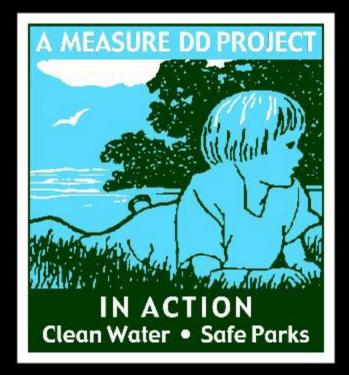
Measure DD (2002), the Oakland Trust for Clean Water and Safe Parks

Project update March 20, 2023



Completed, last updates given May 2022

Lake Merritt and Channel

- 1. Lake Merritt Improvement Project/Garden Center & Grande Ave entrance
- 2. Snow Park/Lakeside Green Street Project
- 3. Oakland Waterfront Access, Parks, and Cleanup
- 4. Harbor Master Trail Connection

No updates

- 1. Estuary Park Last update February 20, 2023
- 2. Waterfront Trail at Fruitvale (Fruitvale Bridge Gap Closure) Last update February 20, 2023
- 3. Glen Echo Creek Restoration last update Sept, 2022
- Creek Restoration of Beaconsfield Branch Sausal Creek last update May, 2022
- 5. 7th St Pedestrian Crosswalk last update February, 2023
- 6. Acquisitions last update February 20, 2023
- 7. Measure DD Coalition Administrative Support Contract *Targeting map updates in winter*

Tide Gate Operations Guidance for the 7th Street Flood Control Facility

- As of 2/15/23, the City is waiting for final comments on the memo from the District and will meet with the District to discuss the memo when District staff are available.
- Comments from the Measure DD Coalition on the memo have been shared with the District.

Lake Merritt Interpretive Signs



www.oaklandca.gov/topics/lake-merritt-interpretive-signs

Lake Merritt Interpretive Signs

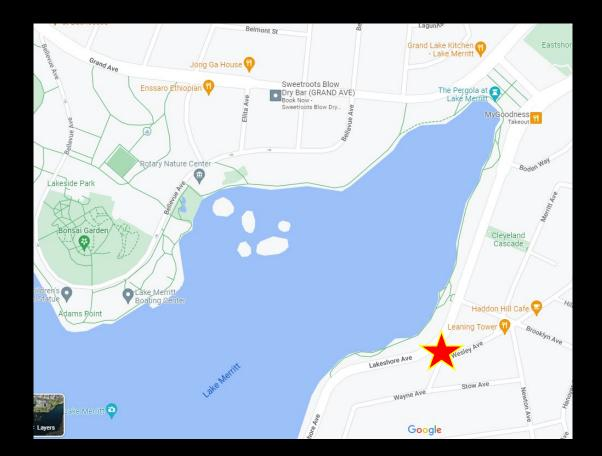
- Final signs have been delivered to the City
- View signs at webpage below
- Installation ~April 2023



www.oaklandca.gov/topics/lake-merritt-interpretive-signs

Decomposed Granite (DG) Path Repair

- Site walk with subcontractor completed on 3/14/23.
- Project manager now is waiting to receive a quote.



Lake Merritt Channel Improvements at 10th Street



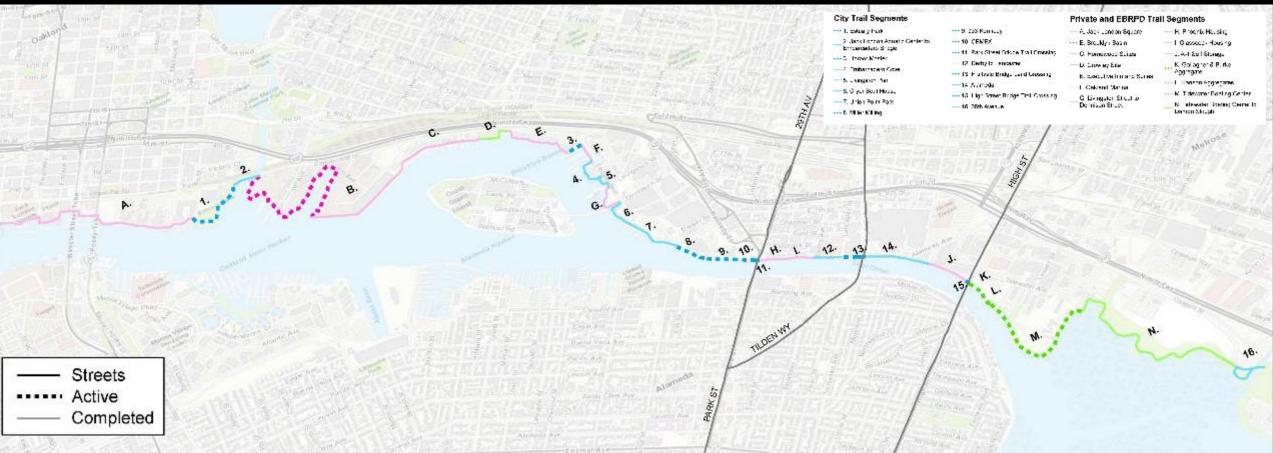


Lake Merritt Channel at 10th Street

- 1. US Army Corps of Engineers confirmed and approved on 12/13/22 the wetland delineation as detailed in the report.
- 2. Ongoing meetings and communications with Army Corps of Engineers, Water Quality Control Board, and California Department of Fish & Wildlife about mitigation and permit compliance requirements to close out.
- 3. Bid document preparation for replanting and repair of irrigation system to begin in February.



Oakland Waterfront Access, Parks, and Cleanup



https://cao-94612.s3.amazonaws.com/documents/Info-Memo-Waterfront-Trails-Update.pdf

Union Point Park to Park Street Bridge Trail aka Miller Milling to Cemex aka E. 7th St to 23rd/29th Aves

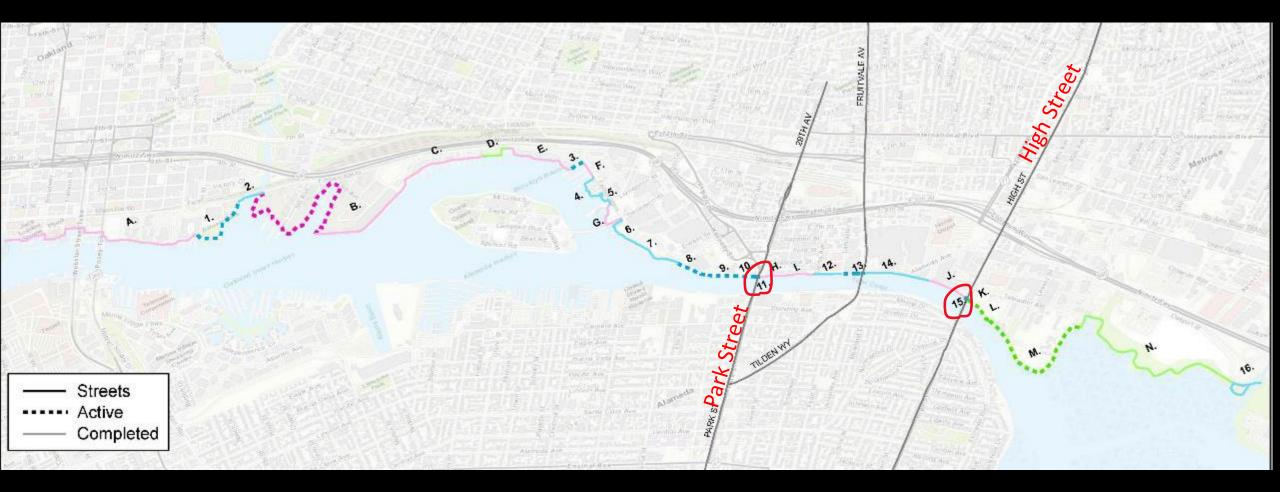


Union Point Park to 23rd Avenue Trail aka Miller Milling to Cemex E. 7th St to 23rd/29th Aves

- Phase II Environmental Site Assessment Report complete
- Draft Geotech Report under review by staff.
- CA hazardous lead levels found at Miller Milling.
- Order-of-magnitude cost estimating for acquiring easements on the three private properties in progress.
- Planning to meet with EBRPD in August 2023 to potentially transfer easement acquisition work.

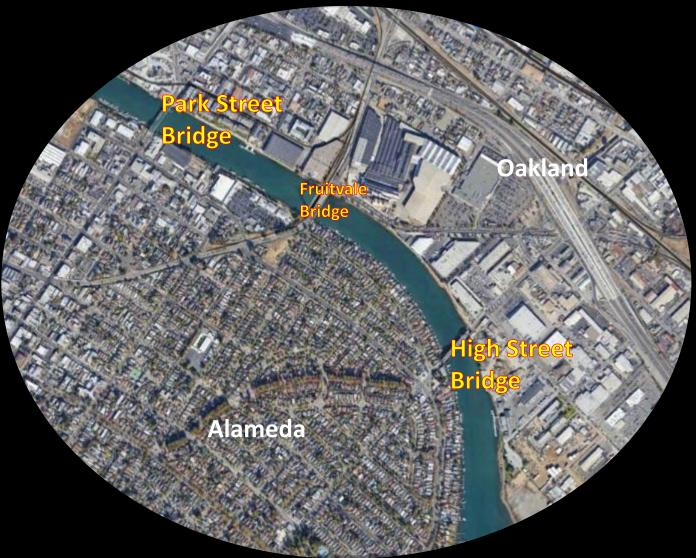


Waterfront Trail Connection at Park Street Bridge



Waterfront Trail Connection at Park Street Bridge

 Park Street Bridge design for under bridge trail connection on hold until easements can be secured north of the bridge.



East Bay Regional Park District Waterfront Trail Connection Updates

- Crowley Site -
 - East Bay Regional Park District (EBRPD) working with Port of Oakland to develop the trail, with original DD funding set aside for use by EBRPD to build a permanent trail.
 - Project in preliminary design phase, gathering site information. Plan to apply for US Department of Transportation and RAISE program funds for the trail extension.
- Gallagher & Burk (344 High Street Oliver De Silva Inc., owner)
 - Preliminary stages of assessing project feasibility.
- Hanson Aggregates (4501 Tidewater Avenue) Home Dock Properties
 - EBRPD is continuing negotiations with the property owner regarding a trail easement.

Creek and Waterway Restoration





- Tree removal completed
- Creek restoration construction RFP
 - bids due 3/30/23
 - construction to begin June/July 2023

Glen Echo Creek Restoration





- Project specs:
 - ~1,000 feet of open creek channel
 - stabilize and repair steep and eroding creek banks
 - Restore native riparian vegetation
 - Enhance Oak Glen Park

Glen Echo Creek Restoration

- Public stakeholder meetings start September/October
- Conceptual designs to be presented to the public for comment
- Funding sought



Pre-project conditions downstream of HWY 580. Natural channel with invasive ivy and native overstory vegetation.