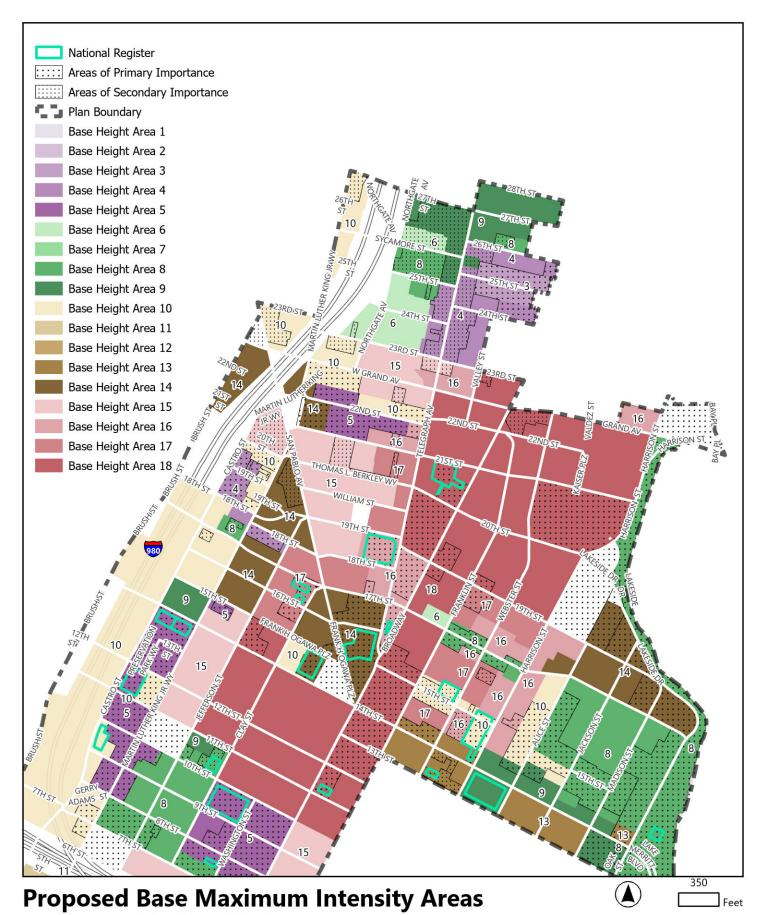
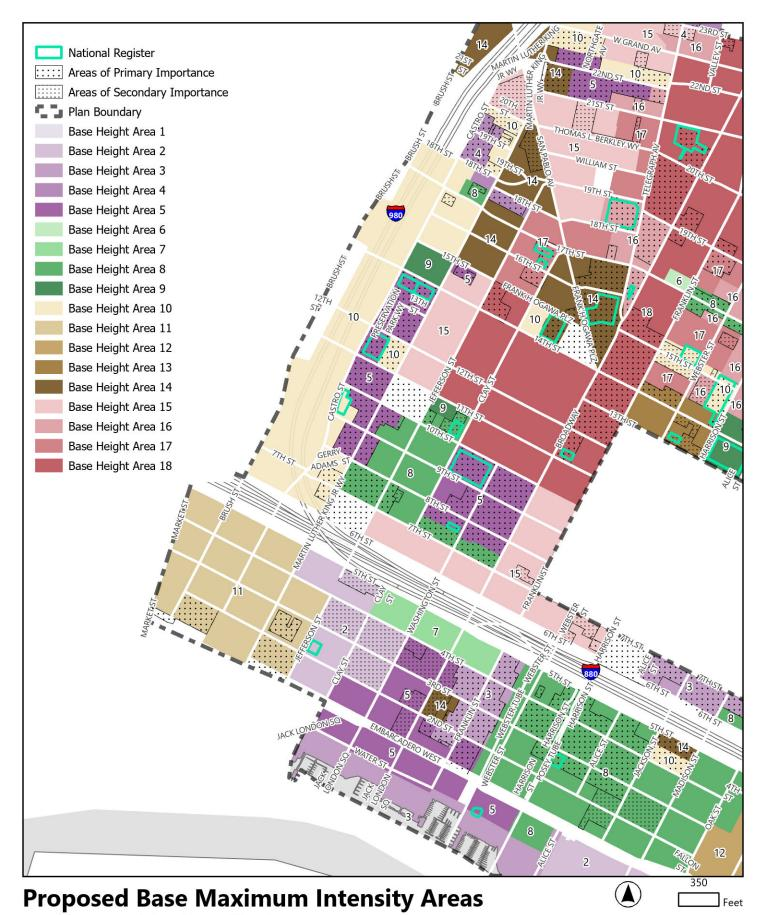
Maximum Allowed Height and Intensity Maps

Base Maximum & Zoning Incentive Program (ZIP)

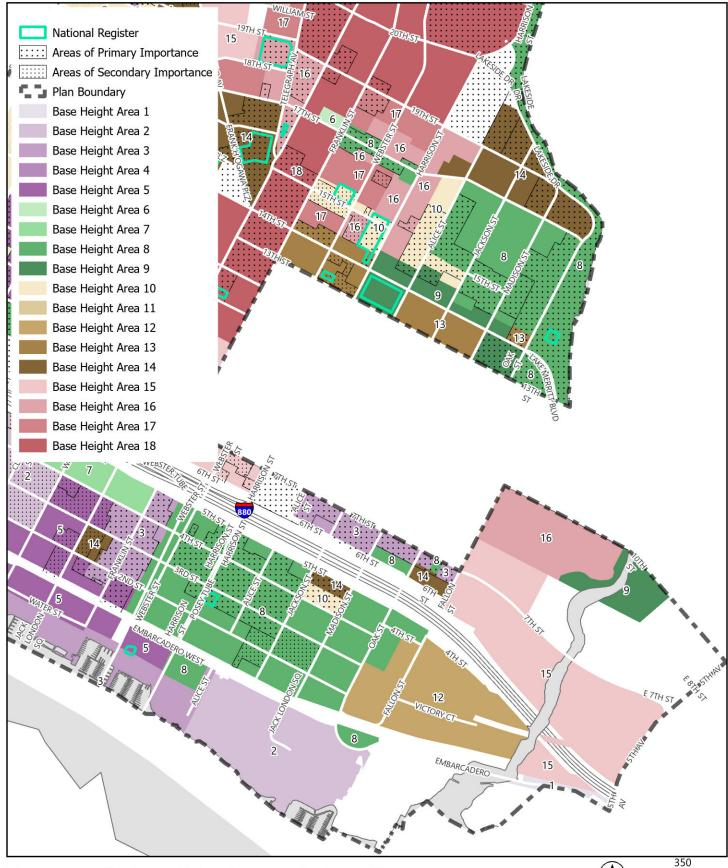
Maximum









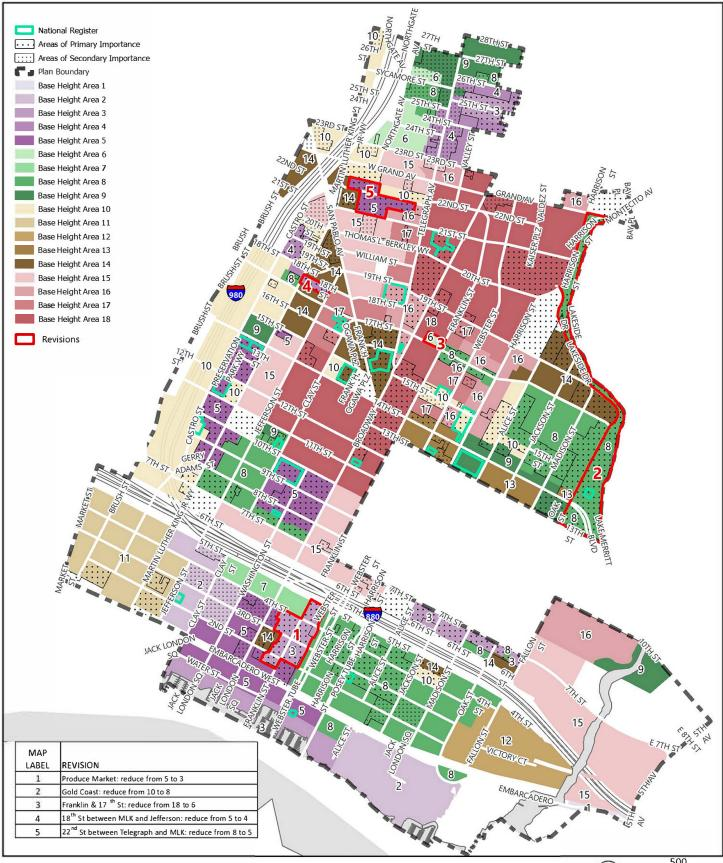


Proposed Base Maximum Intensity Areas

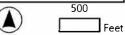
Downtown Oakland Specific Plan



Feet



Revisions to Draft Base Maximum Intensity Areas

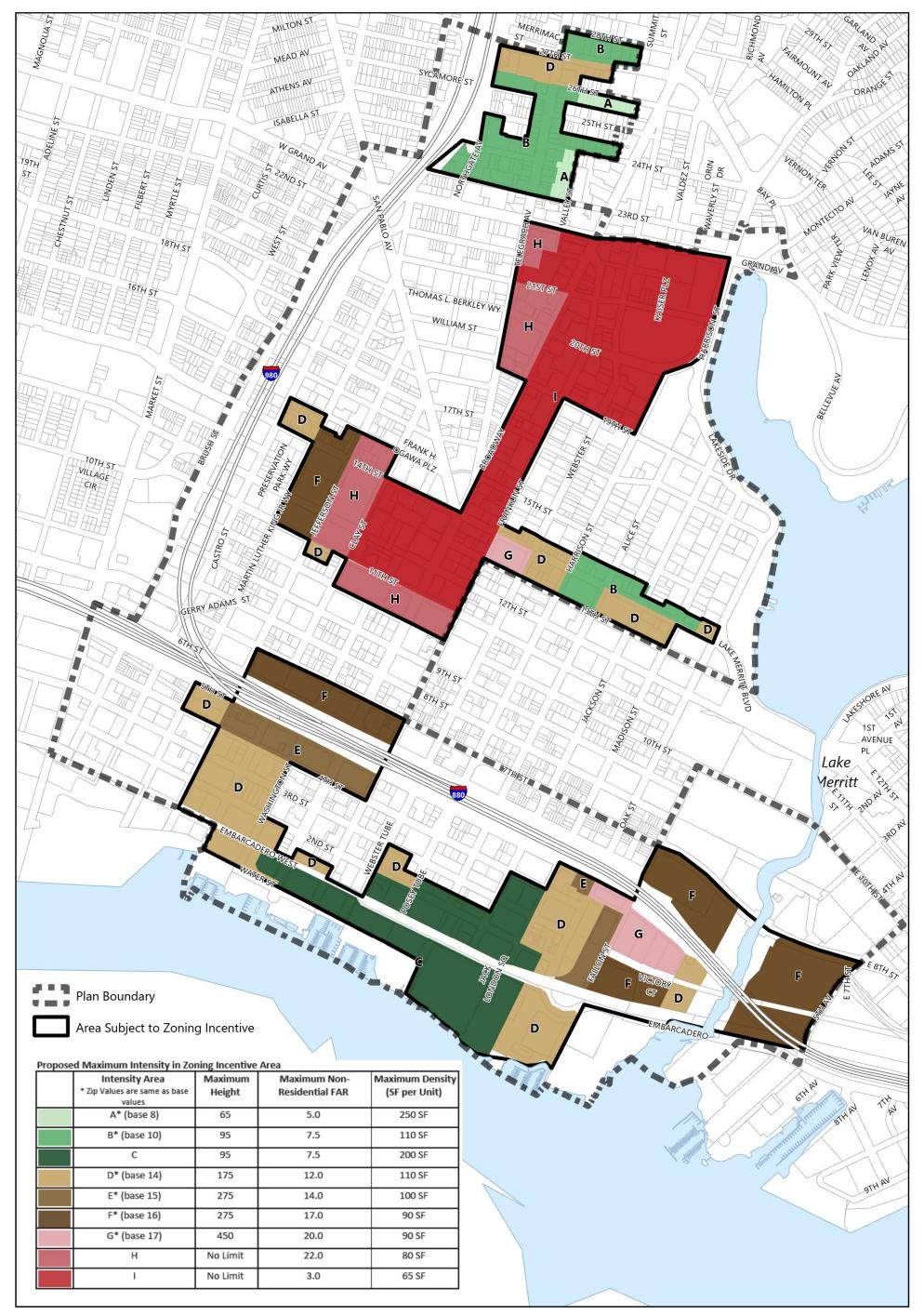


2022 to 2024 - Downtown Oakland Specific Plan



Maximum Intensity for Projects Not Participating in Zoning Incentive Program

Intensity Area	Maximum Height	Maximum Non-Residential	Maximum Density
		FAR	(SF per Unit)
1	45	1.0	1000 SF
2	45	2.0	900 SF
3	45	2.5	450 SF
4	45	2.0	300 SF
5	55	3.5	1000 SF
6	65	5.0	450 SF
7	65	7.0	260 SF
8	65	5.0	250 SF
9	95	5.0	225 SF
10	95	7.5	110 SF
11	95	7.5	N/A SF
12	135	5.0	250 SF
13	175	8.0	110 SF
14	175	12.0	110 SF
15	275	14.0	100 SF
16	275	17.0	90 SF
17	450	20.0	90 SF
18	No Limit	20.0	90 SF



Proposed Zoning Incentive Program Maximum Intensity

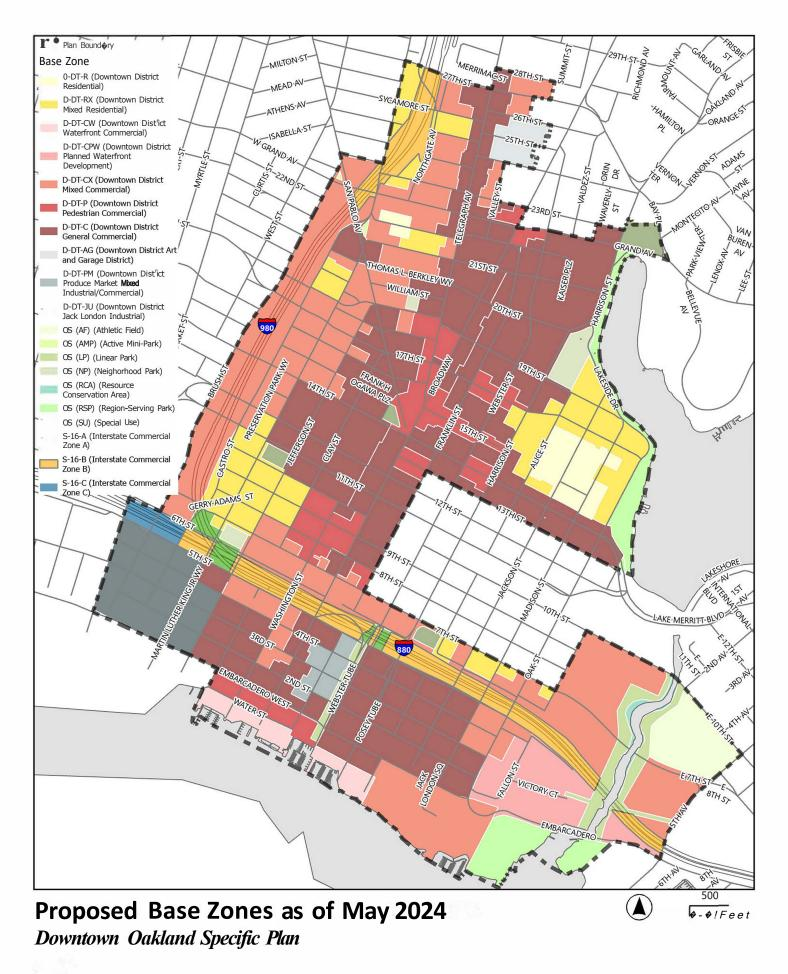
Downtown Oakland Specific Plan

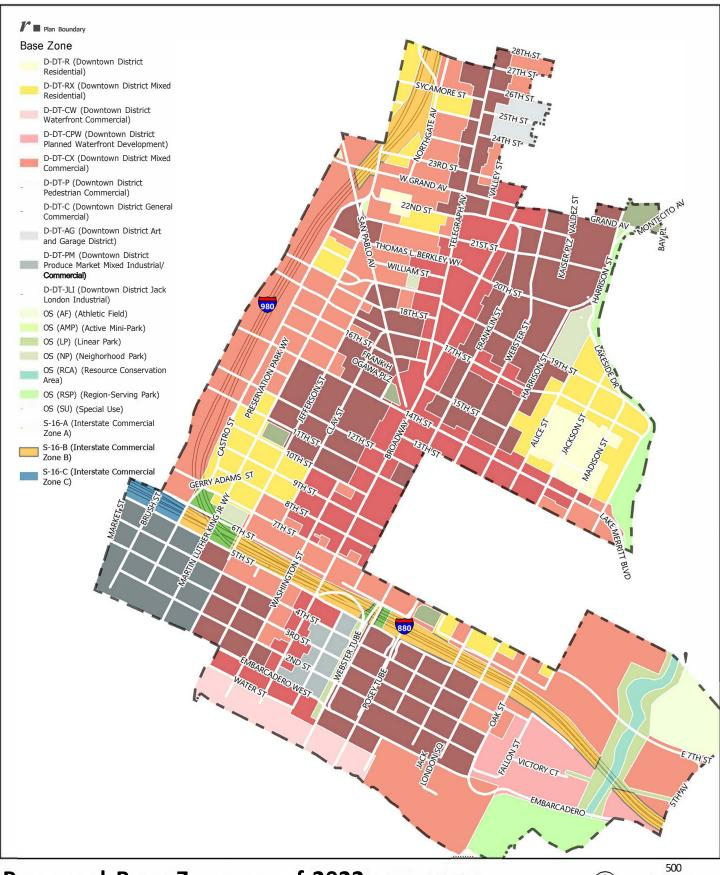


1,000 Ft

Zoning (Land Use) Maps

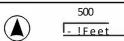
Base Zones & Combining Zones



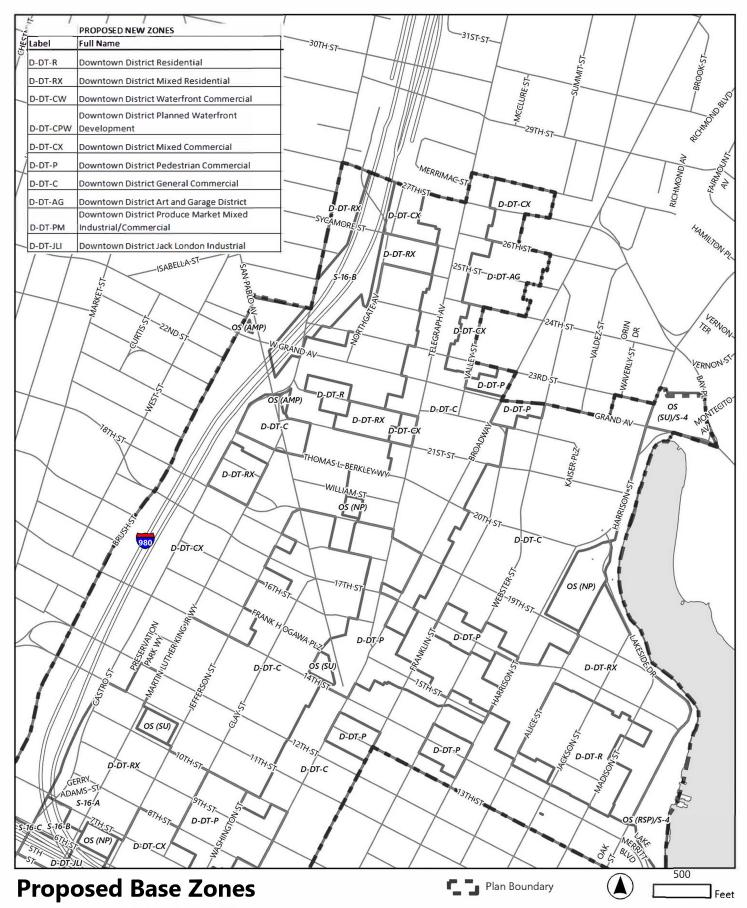


Proposed Base Zones as of 2022

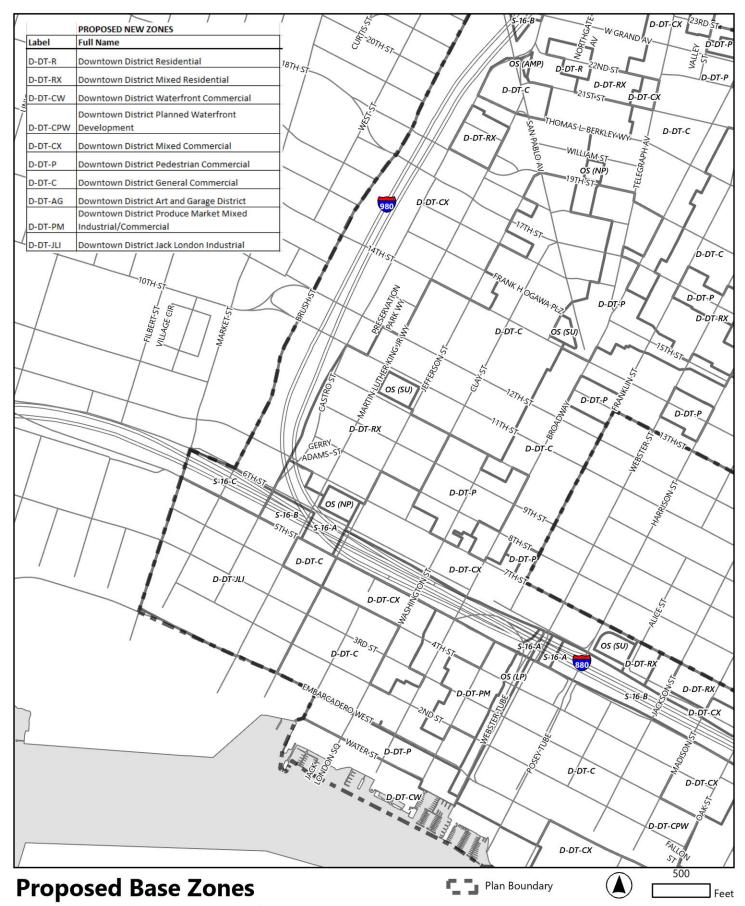
Downtown Oakland Specific Plan



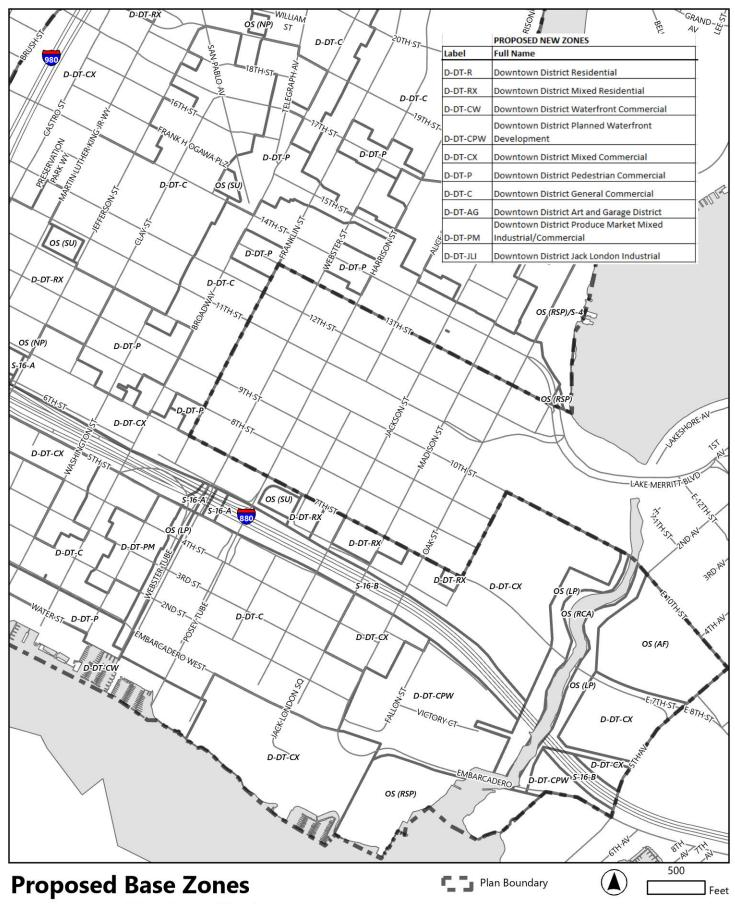




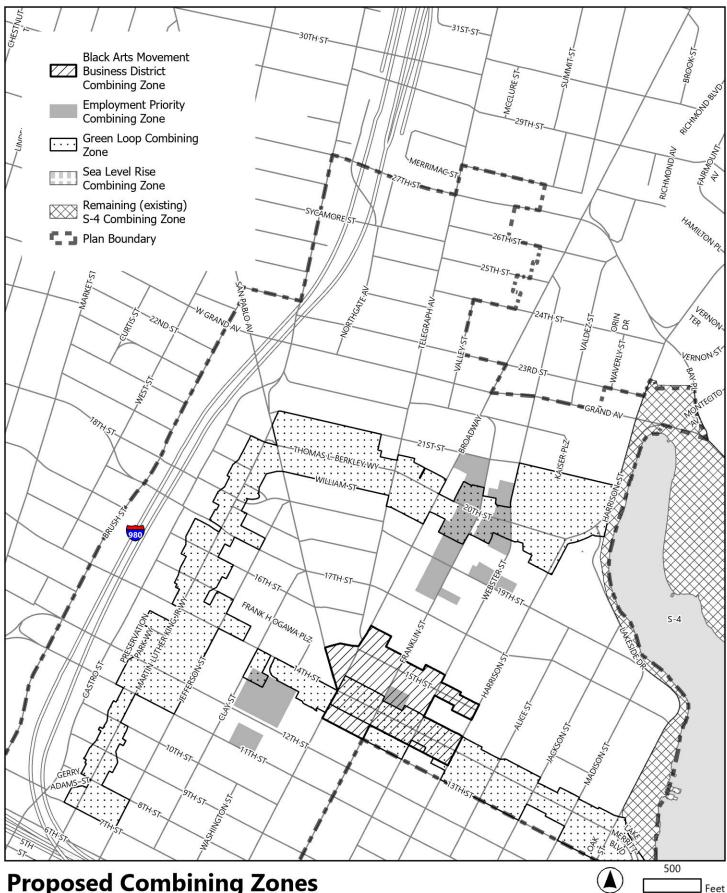






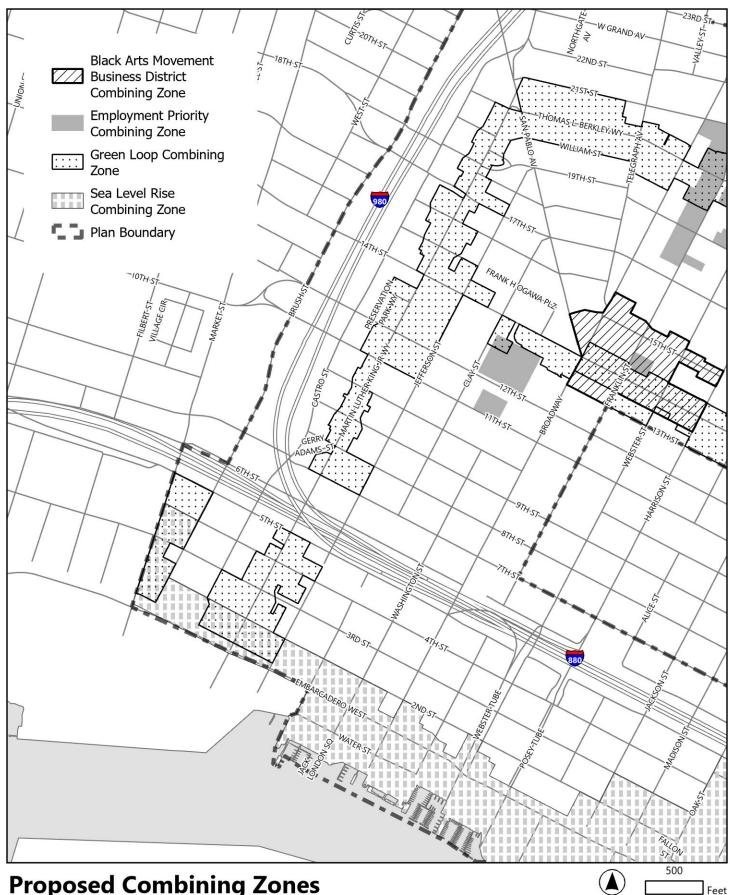






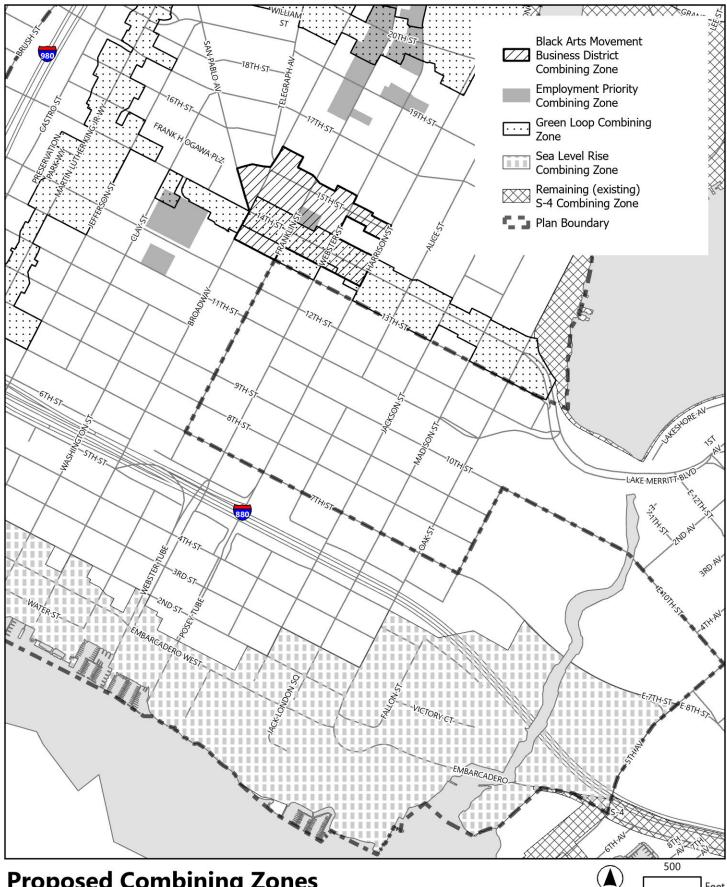
Proposed Combining Zones





Proposed Combining Zones





Proposed Combining Zones

