

PROJECT DIRECTORY

CO-OWNER

EMERALD FUND

532 FOLSOM ST.

SAN FRANCISCO, CA 94105

CONTACT: MARC BABSIN

PHONE: 415.489.1329

CO-OWNER

EQUITY COMMUNITY BUILDERS LLC

38 KEYES AVENUE, SUITE 201 SAN FRANCISCO, CA 94129 CONTACT: JOHN CLAWSON PHONE: 415.561.6200

ARCHITECT OF RECORD

SOLOMON CORDWELL BUENZ ARCHITECTS

255 CALIFORNIA STREET, 3/F SAN FRANCISCO, CA 94111 CONTACT: STRACHAN FORGAN PHONE: 415.216.2450

ARCHITECT

LEDDY MAYTUM STACY ARCHITECTS

444 SPEAR STREET, SUITE 201 SAN FRANCISCO, CA 94105 CONTACT: MARSHA MAYTUM PHONE: 415.495.1700

ARCHITECT

JENSEN ARCHITECTS

833 MARKET STREET, 7/F SAN FRANCISCO, CA 94103 CONTACT: MARK JENSEN PHONE: 415.348.9650

ARCHITECT (CLIFTON HALL)

MARK HORTON / ARCHITECTURE

135 SOUTH PARK SAN FRANCISCO, CA 94107 CONTACT: MARK HORTON PHONE: 415.543.3347

LANDSCAPE ARCHITECT

CMG LANDSCAPE ARCHITECTURE

444 BRYANT STREET SAN FRANCSICO, CA 94107 CONTACT: KEVIN CONGER PHONE: 415.495.3070

PROJECT DESCRIPTION

PROJECT SUMMARY

The proposed project would replace the existing California College of Arts campus with a mix of uses: residential, arts space, office space and community open space. The site is approximately four acres. The project would include:

- 589 homes, including 35 deeply affordable homes for artists (29 homes at 50% of AMI and 6 homes at 60% of AMI)
- The conversion of an existing dormitory building (Clifton Hall) into the 35 homes referred to above
- 24,000 sq ft of art space/live-work space
- 6,300 sq ft of office space for arts non-profits
- Preservation of 3 historic buildings and a historic entry staircase
- 400 442 auto parking spaces
- 589 bicycle parking spaces
- 1.5 acres of public open space
- Four perimeter buildings from 5-8 stories
- One 19-story building

LOCATION

The project site is located on Broadway, between Clifton, Butler (abandoned, currently a driveway leading to Safeway) and Anderson (abandoned, currently a trench separating the apartments at 225 Clifton and the project site.) The Broadway frontage measures 472 feet and the Clifton frontage measures 360 feet. Current use of the property is the Oakland campus of California College of Arts, who will be relocating its entire operation.

The property sits opposite to a variety of small scale commercial establishments along Broadway and is surrounded by a shopping mall, apartment buildings and a vacant lot (planned for a new shopping center) on the south.

TABLE OF CONTENTS

- COVER PAGE
- A0.01 PROJECT TEAM, DESCRIPTION & TABLE OF CONTENTS
- A0.02 PROJECT DATA & HEIGHT CALCULATION
- A1.01 VICINITY PLAN
- A1.02 ZONING AND CODE ANALYSIS ASSESSOR'S PARCEL MAP
- A1.03 SITE SURVEY
- A1.04 CONTEXT PHOTOS CCA CAMPUS SITE
- A1.05 CONTEXT PHOTOS SURROUNDINGS
- A1.06 DEMOLITION PLAN
- A1.07 EXCAVATION PLAN (CUT & FILL)
- A1.11 SITE PLAN (LOT COVERAGE AREA)
 A1.12 SITE PLAN (ABOVE ROOF LEVEL)
- L-1 TREE PRESERVATION & RELOCATION
- L-2 PEDESTRIAN CIRCULATION
- L-3 ILLUSTRATIVE SITE PLAN
- A2.01 FLOOR PLAN P3 (BROADWAY)
- A2.02 FLOOR PLAN P2
- A2.03 FLOOR PLAN P1
- A2.04 FLOOR PLAN L1
- A2.05 FLOOR PLAN L2
- A2.06 FLOOR PLAN L3
- A2.07 FLOOR PLAN L4
- A2.08 FLOOR PLAN L5
- A2.09 FLOOR PLAN L6 A2.10 FLOOR PLAN - L7
- A2.11 FLOOR PLAN L8 L19
- A2.11 FLOOR PLAN L8 L19
- A3.01 BUILDING ELEVATIONS WEST
- A3.02 BUILDING ELEVATIONS NORTH
 A3.03 BUILDING ELEVATIONS EAST
- A3.04 BUILDING ELEVATIONS SOUTH
- A3.11 BUILDING SECTIONS
- A3.12 BUILDING SECTIONS
- A4.11 VIEW OF GARDEN FROM BROADWAY
- A4.12 VIEW OF BROADWAY/ CLIFTON CORNER
- A4.13 VIEW OF ART SPACE/ GARDEN
- A4.14 VIEW OF GARDEN TOWARDS BAY
- A4.15 VIEW OF PROMENADE TOWARDS MACKY HALL
- A4.20 AERIAL VIEW
- A4.21 CONTEXTUAL VIEWS BROADWAY TR. & CARLTON
- A4.22 CONTEXTUAL VIEWS BROADWAY & 49TH
- A4.23 CONTEXTUAL VIEWS BROADWAY & MONROE
- A4.24 CONTEXTUAL VIEWS COLLEGE & FOREST



CALIFORNIA COLLEGE OF ARTS OAKLAND CAMPUS SITE REDEVELOPMENT PLAN PROJECT TEAM, DESCRIPTION & TABLE OF CONTENTS

| CCA site area | see A1.02 | 171,942 |
|------------------------|-----------|---------|
| Clifton Hall site area | see A1.02 | 12,230 |
| Total Site Area | | 184,172 |

| BUILDING SITE COVERAGE | | | | | | | | | |
|------------------------|-----|-----------|---------|--|--|--|--|--|--|
| New | A+E | see A1.11 | 53,742 | | | | | | |
| New | B+C | see A1.11 | 26,895 | | | | | | |
| New | D | see A1.11 | 12,094 | | | | | | |
| Clifton Hall | F | | 11,878 | | | | | | |
| Macky Hall | MH | | 2,386 | | | | | | |
| Carriage House | CH | | 1,290 | | | | | | |
| Facilities Building | FB | | 880 | | | | | | |
| Site Coverage | | | 109,165 | | | | | | |
| Site Coverage % | | | 59% | | | | | | |
| | | | • | | | | | | |

| OPEN SPACE (ex. Clifton Hall S | | |
|--------------------------------|------|--------|
| Site Grounds | Site | 74,626 |
| Various terraces | A-E | 3,000 |
| Amenity deck (L6 of Bldg A) | Α | 11,600 |
| Open space area | | 89,226 |
| Open Space coverage (CCA Site | 52% | |

| PARKING COUNT (BY BUILDING/ FLOOR) | | | | | | | | |
|------------------------------------|------|-----------|---------|--|--|--|--|--|
| | Bldg | floor | parking | | | | | |
| | А | L5 | 14 | | | | | |
| | А | L4 + L4.5 | 53 | | | | | |
| | Α | L3 + L3.5 | 53 | | | | | |
| | Α | L2 + L2.5 | 53 | | | | | |
| | Α | L1 + L1.5 | 53 | | | | | |
| | Α | P1 | 45 | | | | | |
| | Α | P2 | 58 | | | | | |
| | В | P1 | 38 | | | | | |
| New Residential Parking | A+B | Subtotal | 367 | | | | | |
| Existing Clifton Hall Parking | F | LEVEL 1 | 12 | | | | | |
| Existing Clifton Hall Parking | F | LEVEL 2 | 21 | | | | | |
| Additional on-site Parking | | | 42 | | | | | |
| total parking count (0.75/ unit) | | | 442 | | | | | |

New Buildings: A, B, C, D, E
Existing Buildings: F, MH, CH, FB

| GSF AND UNIT COUN | IT SUMMARY (BY BUILDI | NG) | | | | | | | | | | | | |
|--------------------------|----------------------------|------------|--------------|---------------|-------------|------------------------|------|-----|-----|-----|------|-----|------------|---------|
| RESIDENTIAL | | | | | | unit type | 2+ | 2 | 1+D | 1 | 1 JR | ST | unit count | GSF |
| | Bldg. | #/flrs | grade plane | roof | height (Ft) | approx. unit size (SF) | 1100 | 950 | 800 | 700 | 550 | 470 | | |
| New Residential | A | 6-7 | 183.5 | 257.3 | 73.8 | | 25 | 20 | 19 | 48 | 11 | 10 | 133 | 143,700 |
| New Residential | В | 8 | 202.3 | 276.3 | 74.1 | | 15 | 15 | 7 | 53 | 11 | 4 | 105 | 101,900 |
| New Residential | С | 8 | 208.5 | 286.0 | 77.5 | | 14 | 19 | 0 | 25 | 9 | 8 | 75 | 87,600 |
| New Residential | D | 6-8 | 186.0 | 240.8/260.8 | 58-78 | | 26 | 15 | 8 | 24 | 0 | 6 | 79 | 83,800 |
| New Residential | E | 14 | 199.0 | 388.0 | 189.0 | | 53 | 14 | 14 | 53 | 28 | 0 | 162 | 139,000 |
| Renovation | F (Clifton Hall) | 4 | 170.0 | 215.0 | 45.0 | | 11 | | | 17 | | 7 | 35 | 26,010 |
| RESIDENTIAL | subtotal | | | | | | 144 | 83 | 48 | 220 | 59 | 35 | 589 | 582,010 |
| | unit mix | | | | | | 24% | 14% | 8% | 37% | 10% | 6% | 100% | |
| | | | | | | | | | | | | | | |
| AMENTIES/ ARTS | | | | | | | | | | | | | | |
| New Art Space | A | 2 | | | | | | | | | | | | 24,000 |
| Renovation | Macky Hall (MH) | 2 | | | | | | | | | | | | 6,500 |
| Renovation | Carriage House (CH) | 2 | | | | | | | | | | | | 2,580 |
| Renovation | Facilities Building (FB) | 2 | <- renovate | ed as history | interpreti | ve center | | | | | | | | 1,200 |
| AMENTIES/ ARTS | Subtotal | | | | | | | | | | | | | 34,280 |
| | | | | | | | | | | | | | | |
| BUILDING SUPPORT | | | | | | | | | | | | | | |
| New Parking & BOH | Α | 6 | | | | | | | | | | | | 160,900 |
| New Parking & BOH | В | 1 | | | | | | | | | | | | 12,000 |
| Ex. Parking | F (Clifton Hall) | 2 | | | | | | | | | | | | 19,100 |
| | | | | | | | | | | | | | | |
| BUILDING SUPPORT | Subtotal | | | | | | | | | | | | | 192,000 |
| | | | | | | | | | | | | | | |
| PROJECT | Total (Residential + Ameni | ities/Arts | + Building S | Support) | | | 144 | 83 | 48 | 220 | 59 | 35 | 589 | 808,290 |
| | | | | | | unit type | 2+ | 2 | 1+D | 1 | 1 JR | ST | unit count | GSF |





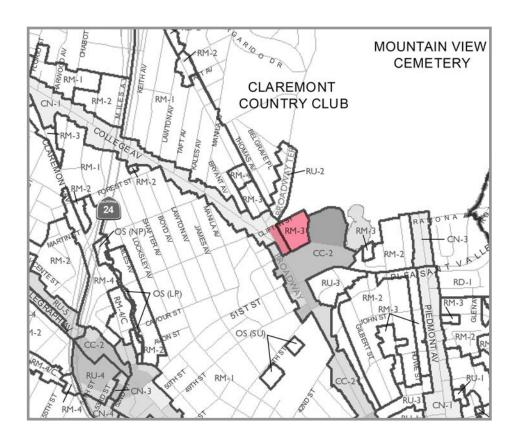
CALIFORNIA COLLEGE OF ARTS OAKLAND CAMPUS SITE REDEVELOPMENT PLAN PROJECT DATA & HEIGHT CALCULATION





VICINITY PLAN





Project Parameters

Current Zoning District:

Mixed Housing Type Residential Zone 3 (RM-3) & Neighborhood Commercial Zone (CN-1)

CCA CAMPUS SITE

Address: 5200 Broadway, Oakland, CA 94618

APN: 14-1243-1-1

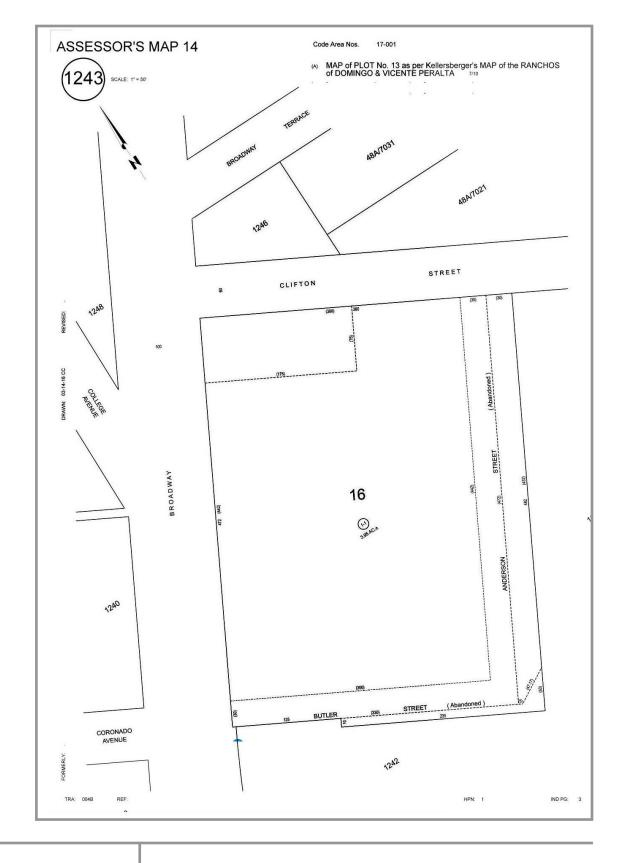
Lot Area: 171,942 SF

CLIFTON HALL SITE

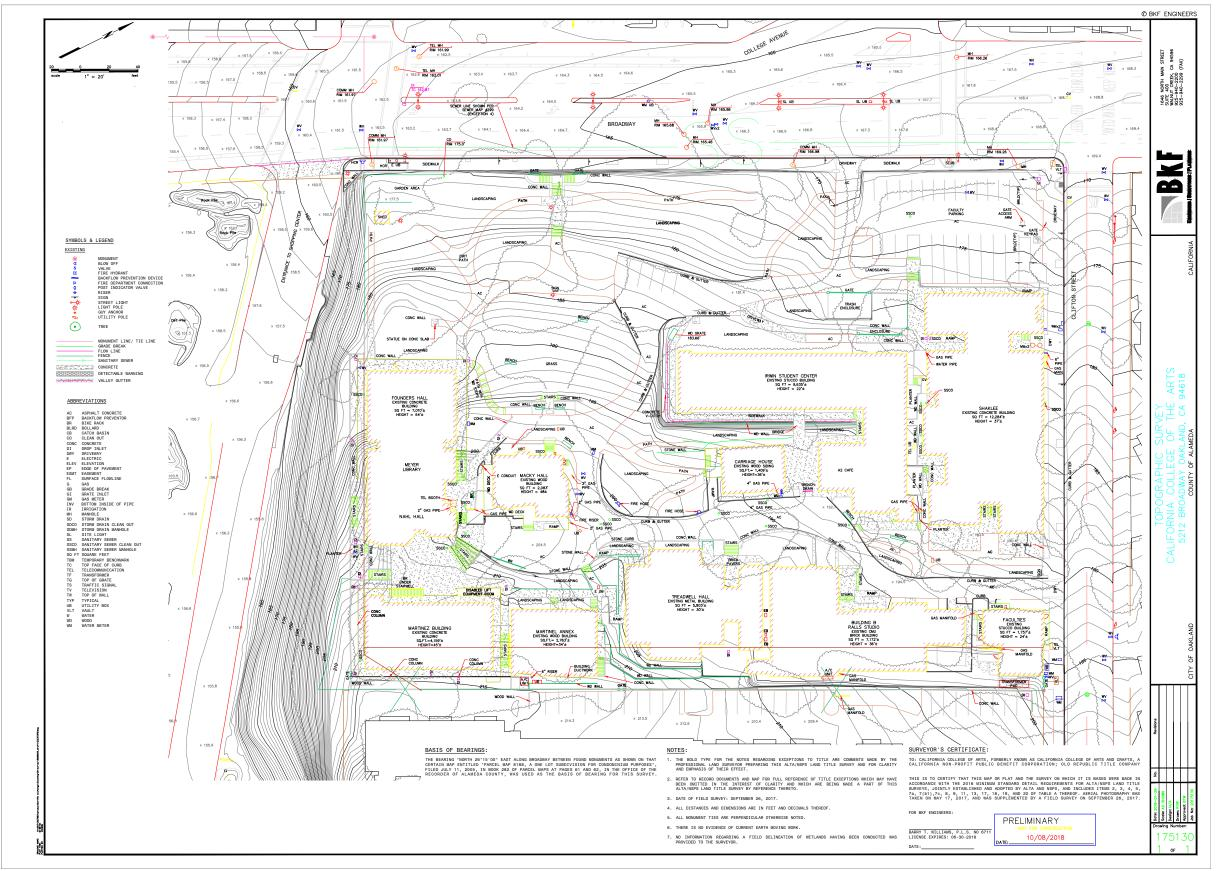
Address: 5276 Broadway, Oakland, CA 94618

APN: 14-1246-2 (Clifton Hall)

Lot Area: 12,230 SF







Note: the survey is oriented differently (Broadway is at the top of the page relative to the campus site) from the architectural and landscape plans (Broadway is at the bottom of the page relative to the campus site.)



CALIFORNIA COLLEGE OF ARTS OAKLAND CAMPUS SITE REDEVELOPMENT PLAN SITE SURVEY









MACKY HALL (BROADWAY SIDE)

FACILITIES BUILDING

CARRIAGE HOUSE





VIEW OF HISTORIC STAIRS FROM ACROSS BROADWAY



CLOSEUP VIEW OF HISTORIC STAIRS AT BROADWAY



CONTEXT PHOTOS -CCA CAMPUS SITE







CLIFTON HALL



RETAILS ON BROADWAY ACROSS SITE



SHOPPING MALL



VIEW TOWARDS COLLEGE AVE.



VIEW OF SITE FROM BROADWAY



VIEW OF SITE FROM BROADWAY



SOUTH SIDE OF SITE/ ACCESS ROAD TO SHOPPING MALL



VIEW TOWARDS NORTHWEST CORNER OF CCA SITE



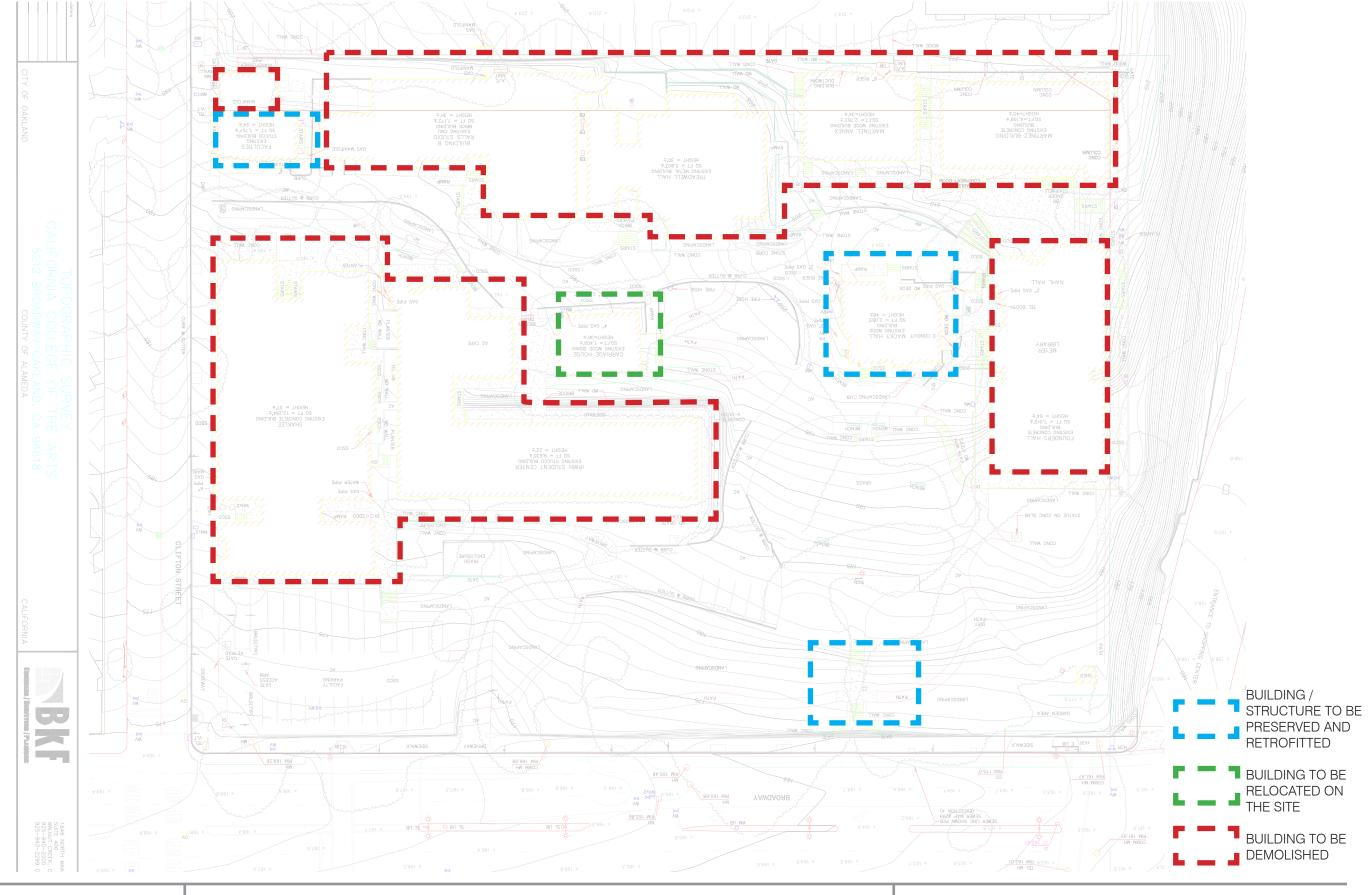
CLIFTON STREET



UNDEVELOPED LOT SOUTH OF SITE



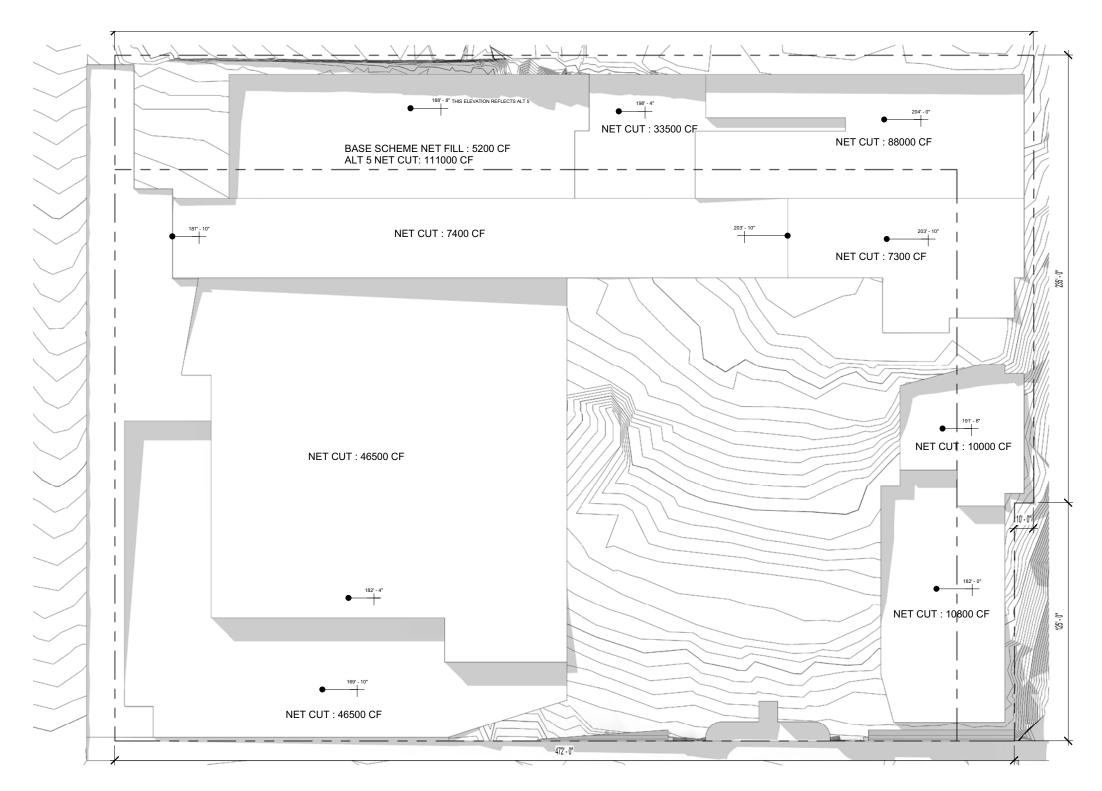
CONTEXT PHOTOS -SURROUNDINGS





ENVIRONMENTAL APPLICATION PLAN SET (MARCH 20, 2019)

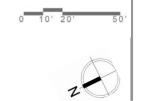
DEMOLITION PLAN



THE CUT & FILL CALCULATIONS ARE PRELIMINARY ESTIMATE. DETAILED CALCULATIONS CAN ONLY BE PERFORMED AFTER DESIGN IS FINALIZED.





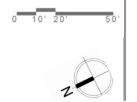


BROADWAY

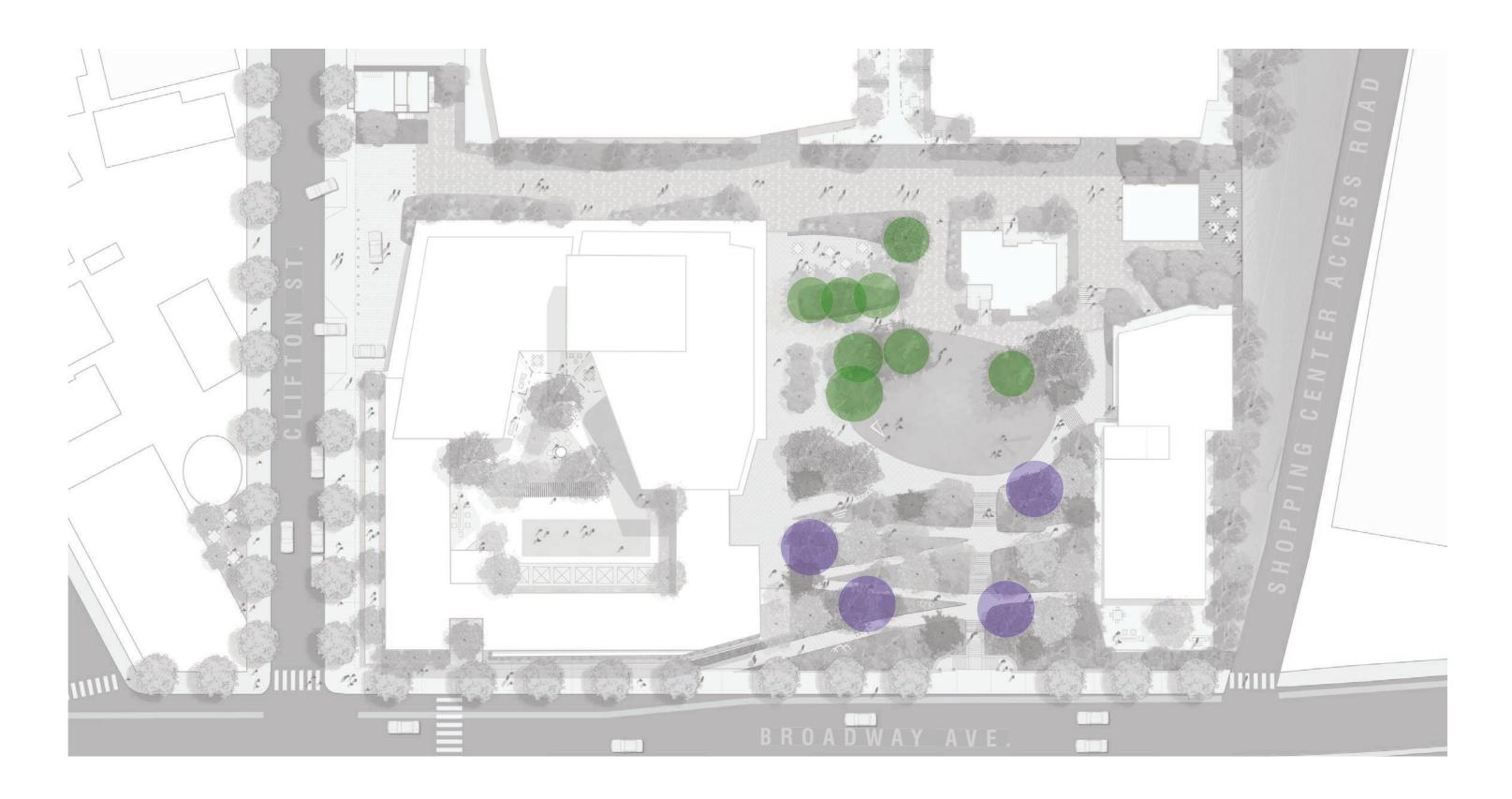
SITE PLAN (LOT COVERAGE AREA)







SITE PLAN (ABOVE ROOF LEVEL)





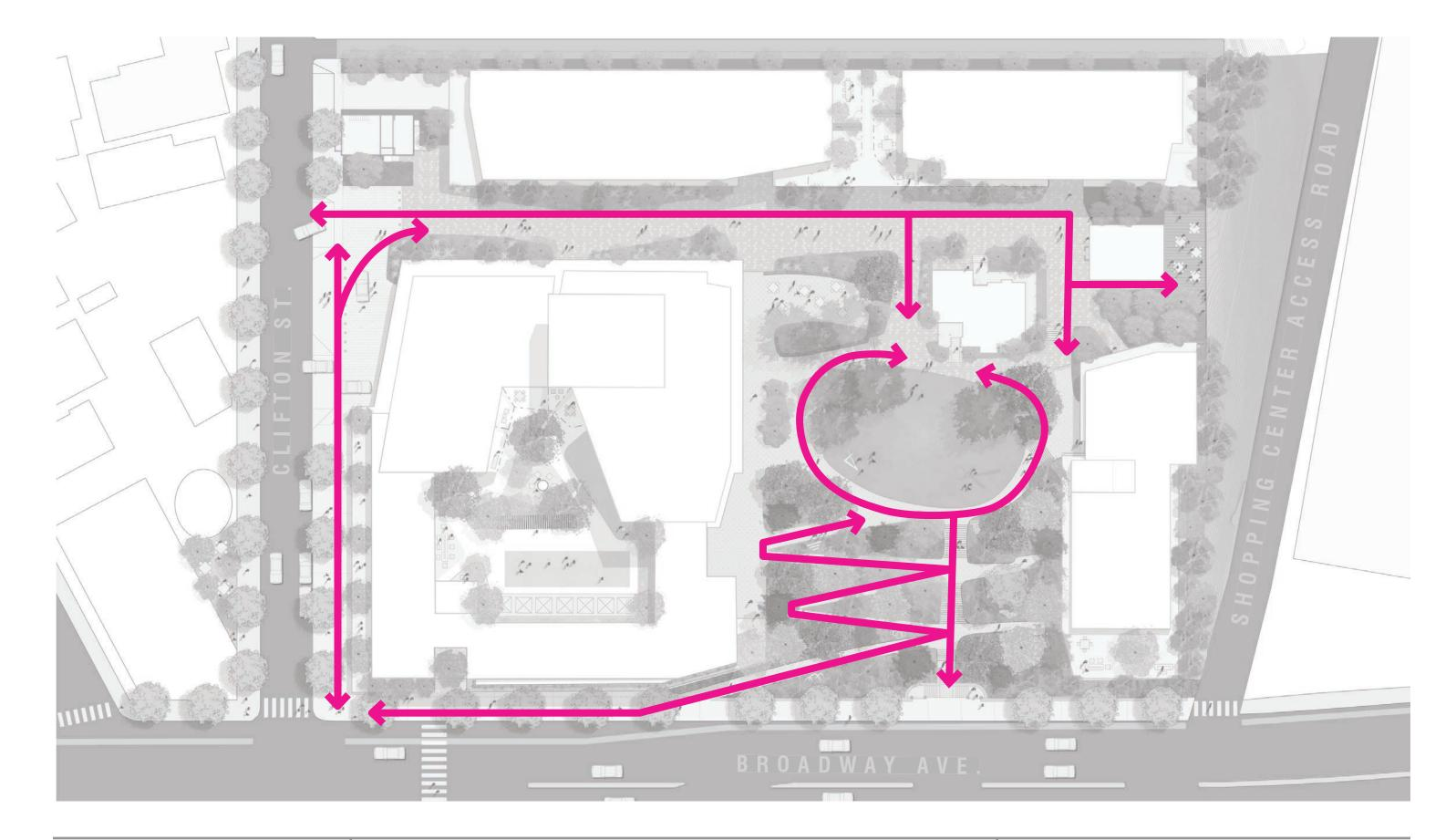


Preserve In Place (green swatch):
(7) Sequioa Sempervirens-Redwood
(1) Magnolia Grandiflora-Magnolia



Box & Transplant (purple swatch):
(4) Quercus Agrifolia-Coast Live Oak

TREE PRESERVATION & RELOCATION





PEDESTRIAN CIRCULATION







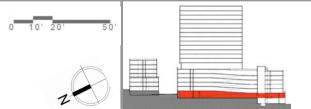


10' 20' 50'

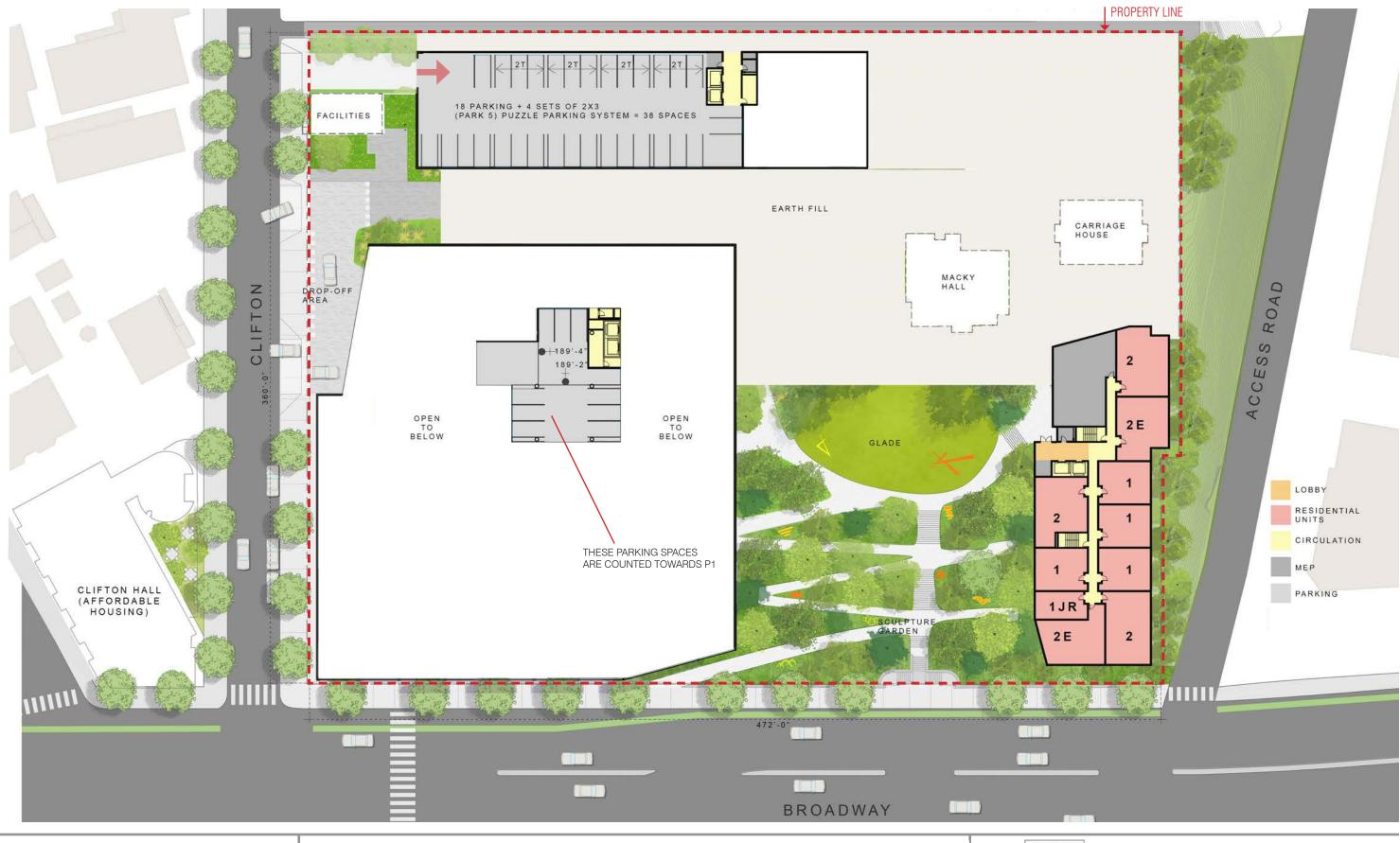
FLOOR PLAN - P3 (BROADWAY) EL +170'-0"



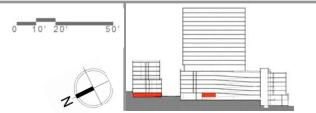




FLOOR PLAN - P2



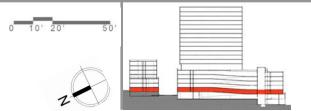




FLOOR PLAN - P1



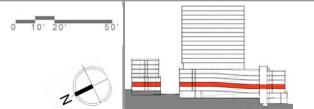




FLOOR PLAN - L1

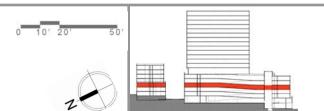






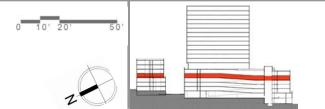






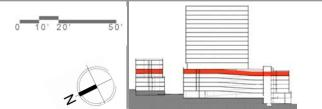


















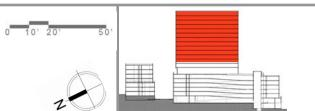












FLOOR PLAN - L8 - L19









BUILDING ELEVATIONS - WEST


















































VIEW OF GARDEN FROM BROADWAY







ENVIRONMENTAL APPLICATION PLAN SET (MARCH 20, 2019)

CALIFORNIA COLLEGE OF ARTS

OAKLAND CAMPUS SITE

















VIEW OF GARDEN TOWARDS BAY














AERIAL VIEW

















CONTEXTUAL VIEWS -COLLEGE & FOREST