

# Bay Trail and the Port of Qakland

Presented by
Lee Huo, Bay Trail Planner, ABAG
Bill Threlfall, Administrator, Oakland Measure DD Community Coalition

### The Bay Trail



- \*500-Mile Trail Planned Around the Bay
- \*9 Bay Area Counties, 47 Cities, and 7 Toll Bridges
- \*Recreation and Green Transportation Corridor
- \*330 Miles Complete
- \*Planned and coordinated by ABAG's Bay Trail Project



### Benefits of the Bay Trail



- \*Recreation along the Bay Shoreline
- \*Reduce Green House Gases and other Emissions
- \*Improve Public Health
- \*Increase Value and Desirability of Development Projects along the Bay



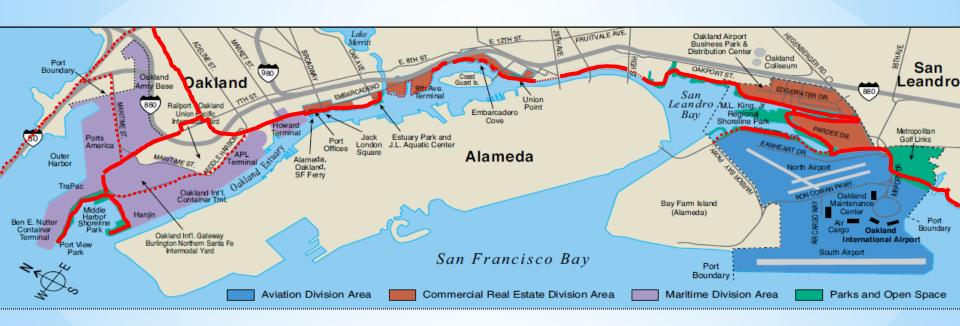
### Planning the Bay Trail



- \*Bay Trail Plan
- \*Oakland Estuary Policy Plan
- \*Oakland Measure DD Bond Passed by over 80% of voters
- \*Oakland Bicycle and Pedestrian Master Plans
- \*Alameda County Bicycle and Pedestrian Master Plans
- \*East Bay Parks Trail Master Plan
- \*MTC's Regional Bicycle Plan

### Bay Trail in Qakland





Bay Trail
Planned future segment

### Key Gaps





### The Bay Trail



- \*How does it grow and fill gaps?
  - \*As a condition of permit or development agreement (BCDC, City of Oakland, Port of Oakland)
  - \*Public agency collaboration & funding (e.g. Measure DD bond funds or public agency grants)



### Bay Trail Progress -Development Example





### Bay Trail Progress -Development Example





### Bay Trail Progress -Public Agency Funding



\*Tidewater Aquatic Center, East Bay Regional Parks



#### Bay Trail Progress -Public Agency Funding



\*Measure DD Bay Trail projects



### Bay Trail Progress -Measure DD Project Examples



\*Derby-Lancaster Pocket Park





### Bay Trail Progress -Measure DD Project Examples



\*Fruitvale-High Street Gap





Before

#### Bay Trail Progress -Measure DD Project Examples



\*Cryer Boatworks Site



\*Union Point Park



\*Alameda Ave. Bay Trail



\*66<sup>th</sup> Ave. Gateway



#### Bay Trail Progress -Model Collaborative Project



- \*Bill Lockyer Bay Trail Bridge
  - \*Port of Oakland, San Leandro\*, ABAG\*, EBRPD\*, Coastal Conservancy\*, State Parks\*, ACTC\*, BCDC
  - \*Goal: Serve and Benefit the Public
  - \*Lots of Positive Press





#### Bay Trail Progress -Measure DD Role



- \*What is Measure DD?
  - \*Bond issue approved in 2002 by 80% of Oakland voters
  - \* Goals: improve water quality and shoreline public access
  - \*Scope includes closing gaps in the "Oakland Waterfront Trail", a 6.6 mile portion of the Bay Trail along the Estuary.
  - \*\$19.5 million is allocated for

    "pedestrian and bicycle trail acquisition and construction along

    Estuary waterfront to provide continuous public access from Jack

    London Square to Martin Luther King, Jr. Regional Shoreline."

    (2002 Bond measure language)

\*Six key gaps closed to date.





\*Coast Guard Island Area









\*Brooklyn Basin gap closure design







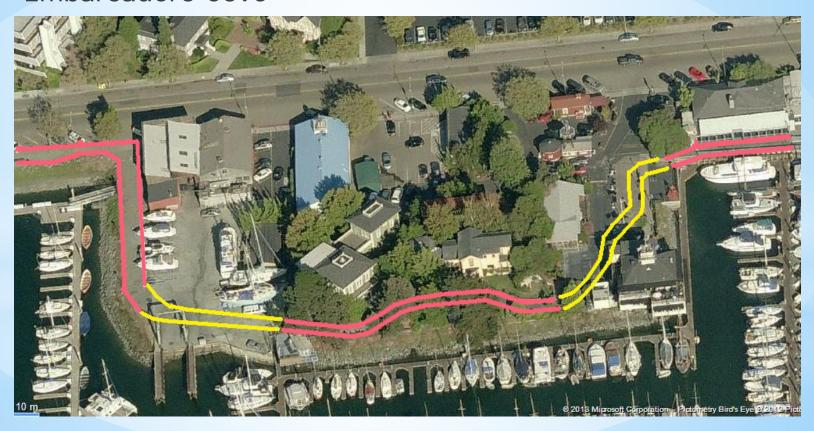


\*Harbormaster's Office

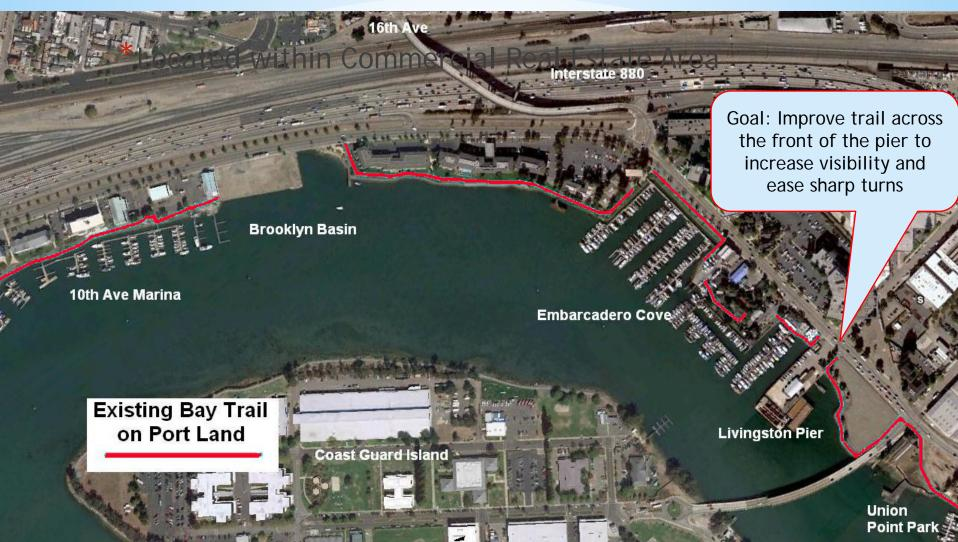




\*Embarcadero Cove









\*Livingston Pier gap improvement

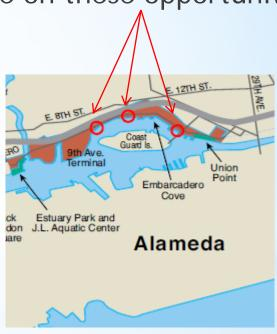




\*What is needed to capitalize on these opportunities?

\* Funding

\*Agreements



#### Questions?



- \*Lee Huo, Bay Trail Planner, ABAG
- \*Bill Threlfall, Administrator, Oakland Measure DD Community Coalition

