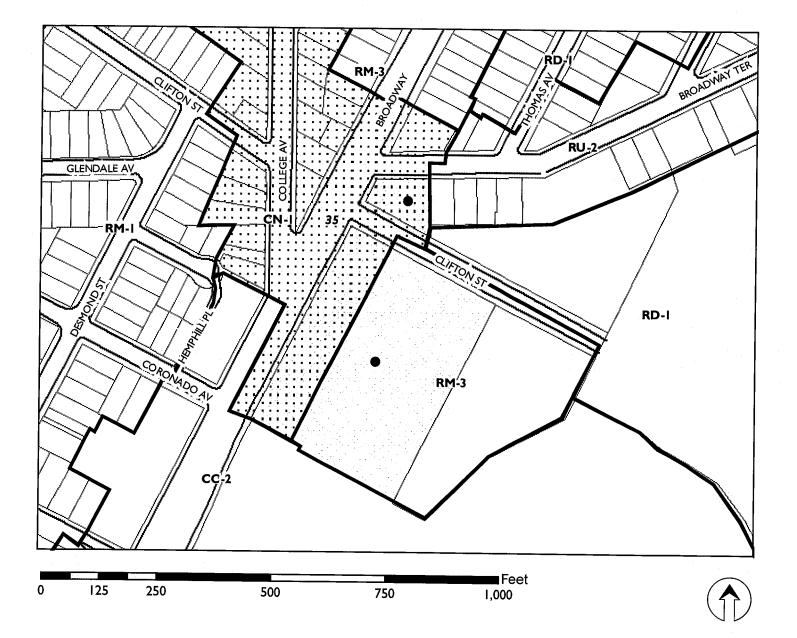
Case File Number ER19003

August 12, 2019

5. Location:	5200, 5276 Broadway							
Assessor's Parcel Number(s):								
Proposal:	: Scoping session for environmental review of a proposal to redevelop the California College of Arts Oakland Campus property (Parcel 1) and the adjacent Clifton Hall property (Parcel 2) which requires a General Plan Amendment and Rezoning. The project subject to CEQA includes:							
	 Development on Parcel 1: Current Campus 							
	• Demolition of 10 buildings;							
	• New Construction: 554 residential units;							
	• Four perimeter residential buildings ranging from 5 to 8 stories;							
	• One residential tower at 19 stories;							
	• 24,000 square feet of affordable arts production space;							
	• 367 space automobile parking garage; 554 bicycle parking spaces.							
	Renovation of 3 historic structures;							
	 6,500 square feet of office space for arts non-profits; 							
	 3,780 square feet office/interpretative center; 							
	• 1.71-acres of public open space; 0.34-acres of group-usable open space.							
	 Development on Parcel 2: Clifton Hall 							
	• Convert a 120 bed/57 room dormitory to 35 affordable residential units for artists.							
	 General Plan Amendment 							
	• Parcel 1 from Institution Land Use to Community Commercial Land Use;							
	 Parcel 2 from Urban Residential Use on Parcel 2 to Community Commercial Land Use. 							
	 Rezoning: From RM 3/CN-1 to CC 2 for both parcels 							
	• Parcel 1: Change from a 35-foot Height Area to 90 and 160-foot Height Areas;							
	• Parcel 2: Change from a 35-foot Height Area to a 45-foot Height Area.							
Applicant:	Arts Campus LLC							
Contact Person/Phone Number:	Marc Babsin 415-489-1313							
Case File Number: General Plan:	ER19003							
Zoning:	Institutional, Urban Residential CN-1, RM-3							
Planning Permits								
Environmental Determination:	Design Review, Planned Unit Development (PUD), Tree Permit Staff has determined that an Environmental Impact Report (EIR) will be prepared for this							
Zarra challentar Detter malation.	project. A NOP to prepare the EIR was published on June 21, 2019. The comment period for the NOP ends on August 23, 2019.							
Historic Status:	B-1+ Local Register, API							
City Council District:	1							
Action to be Taken:	Receive public and Landmarks Board comments about what information and analysis should be							
For Further Information:	included in the EIR.							
	Contact Case Planner Rebecca Lind at (510) 238-3472 or by email at rlind@oaklandca.gov.							

LANDMARKS PRESERVATION ADVISORY BOARD



Case File:	ER 19003
Applicant:	Marc Babsin / Arts Campus LLC
Address:	5200 & 5276 Broadway
Zone:	CN-1, RM-3
Height Area:	35 ft

SUMMARY

Arts Campus LLC has filed a request for environmental review of redevelopment of the California College of Arts Oakland Campus, located on Parcel 1, as a residential/ arts production facility and for redevelopment of the Clifton Hall, located on Parcel 2, with 35 units of affordable housing for artists. The proposal includes demolition of 10 existing buildings and preservation and renovation of two landmarked buildings for office/non-profit use.

In compliance with the California Environmental Quality Act (CEQA), staff has determined that project impacts may be significant and an Environmental Impact Report (EIR) will be prepared. The City will be the lead agency pursuant to CEQA. As such, the City has the responsibility to prepare an EIR for the project. The EIR Notice of Preparation (NOP) was published on June 21, 2019. This scoping session is being held to solicit public and Landmarks Board comments on what information and analysis should be included in the EIR. Specifically, comments should focus on discussing possible impacts on the physical environment, ways in which potential adverse effects might be minimized, and alternatives to the project considering the EIR's purpose to provide useful and accurate information about such factors. In addition to the oral and written comments may be submitted by mail to Rebecca Lind, Planner III, City of Oakland Bureau of Planning, 250 Frank H Ogawa Plaza, Suite 2114, Oakland, CA 94612 or by e-mail to rlind@oakland.ca.gov.

PROJECT DESCRIPTION

The proposal is to redevelop the existing campus (Parcel 1) with a residential development of 554 units, and 24,000 square feet of art production space. The project concept includes 4 perimeter residential buildings ranging from 5 to 8 stories and one residential tower at 19 stories. The proposal for Clifton Hall (Parcel 2), is to redevelop the existing 120 bed 57 room dormitory into 35 affordable housing units.

The project would require a General Plan Amendment and rezone. For Parcel 1, the proposed General Plan change would be from Institutional Land Use to Community Commercial Land Use with rezoning from CN-1 and RM-3 to CC-2. The zoning request includes a height area change from 35 feet to a combination of 90 feet and 160 feet. For Parcel 2 the request is to amend the General Plan from Urban Residential Land Use to Community Commercial Land Use and to rezone from RM-3 to CC-2 with a height area change from 35 to 45 feet.

The proposal would demolish 10 existing buildings on campus, demolish existing landscaping except for 7 Sequoia, 1 Magnolia, and 4 Live Oak trees, and demolish the entry arch and entry wall on Broadway except the portion of the wall adjacent to the entry staircase.

The proposal would preserve and renovate the two landmarked buildings, Carriage Hall and Mackey Hall, and the historic entry staircase. The potentially rated Facilities Building would be partially restored and renovated.

SITE DESCRIPTION

The California College of Arts Campus (CCA) is located on the east side of Broadway, a major arterial corridor in the Upper Broadway neighborhood. The parcel slopes up from Broadway with a significant change in grade across the site. Clifton Hall is also located on Broadway at the corner of Clifton St. and Broadway. Existing development includes 12 buildings on Parcel 1 used for college educational programs for the arts, support services and institutional functions such as library, student center and performance center. Several buildings are dedicated to arts production such as welding and ceramics. The site was identified in 1986 by the Oakland City Historic Survey as the California College of Arts & Crafts District

and was designated as an Area of Primary Importance (API). The API includes two City Landmarks. These buildings, Mackey Hall and the Carriage House have individual B1+ ratings.

GENERAL PLAN

The General Plan 's Land Use and Transportation Element (LUTE) classifies the project site as **"Institution Land Use"** for 5200 Broadway (Parcel 1, CAA Campus). and **"Urban Residential Land Use"** for 5276 Broadway (Parcel 2 Clifton Hall).

The intent of the "Institutional Land Use" classification is to create, maintain, and enhance areas appropriate for educational facilities, cultural and institutional uses, health services, and medical uses as well as other uses of similar character. The intent of the "Urban Residential Land Use" classification is to create, maintain, and enhance areas of the city that are appropriate for multi-unit, mid-rise or high-rise residential structures in locations with good access to transportation and other services. Future development is to remain residential in character. Mixed use buildings that house ground floor commercial uses and public facilities of compatible character are also encouraged.

ZONING

Parcel 1 is Mixed Housing Residential Zone 3 (RM-3) and Commercial Neighborhood -1(CN-1) Parcel 2 is Mixed Housing Residential Zone 3 (RM-3).

ENVIRONMENTAL REVIEW PROCESS

The EIR Notice of Preparation (NOP) was published on June 21, 2019. This scoping session is being held to solicit public and Landmarks Board member's comments on what information and analysis should be included in the EIR. Specifically, comments should focus on discussing possible impacts on the physical environment, ways in which potential adverse effects might be minimized, and alternatives to the project considering the EIR's purpose to provide useful and accurate information about such factors. Comments related to policy considerations and the merits of the project will be the subject of future, duly noticed public meetings.

The public comment period closes August 23, 2019. The schedule for the Draft EIR will be determined after completion of scoping. Once the DEIR is published, staff will continue to work with the project sponsor to refine their project, respond to the information and analysis contained in the DEIR, and move ahead toward the final consideration of the project once the FEIR is completed. As with previous projects, and as permitted by CEQA (Section 15004), the EIR process and project review, to the maximum extent feasible, should be coordinated and run concurrently. The environmental impact report will address potential environmental impacts associated with construction and operation of the project including construction of the proposed project and obtainment of all necessary zoning, grading and building permits, and any other discretionary actions required by the City of Oakland and other governmental agencies.

It is anticipated that the project may have significant environmental impacts related to the following environmental topic areas, which will be evaluated in the Draft EIR: air quality, aesthetics, biological resources and vegetation management, cultural resources including prehistoric and historic context as relevant to potential archaeological sensitivity, geology and soils, greenhouse gas emissions, historic resources, hydrology, land use, noise, population and housing, transportation and traffic.

The project is not anticipated to have significant environmental impacts related to **agricultural and forestry resources, mineral resources, recreation, public services utilities and service systems, and historic and cultural resources for Parcel 2, Clifton Hall.** A brief discussion of these topics and documentation as to why impacts related to these topics will not be significant will be provided in the Draft EIR. The level and analysis and discussion for these topics is anticipated to be like what would typically be included in an Initial Study. The City's Standard Conditions of Approval will be referenced where

applicable. The Draft EIR will also examine a reasonable range of alternatives to the project, including the CEQA-mandated No Project alternative, and other potential alternatives that may can reduce or avoiding potential environmental effects.

PROPOSED HISTORIC RESOURCE ANALYSIS

As a local designated API, the campus is a CEQA resource. Consequently, the scope of work will include preparing an Historic Resource Evaluation consisting of a Significance Evaluation and Project Analysis for the API. The analysis will include an Historical Resource Evaluation (HRE) for the project, which will inform the Cultural Resource chapter of the EIR. The Historic Resource Evaluation will record landscape and architectural descriptions, discuss the property's historic context through the present, and evaluate the potential significance of all resources, including individual objects in the landscape and the campus as a historic district inclusive of cultural landscape. The integrity of the property will be assessed and character defining features of any identified historic resources outlined as follows:

- Evaluate the buildings for California Register eligibility;
- Evaluate the buildings for eligibility as City of Oakland Designated Historic Properties;
- Evaluate the campus for eligibility to the California Register and local register as a historic district, inclusive of cultural landscape;
- Evaluate whether any objects within the landscape may be individually eligible;
- Evaluate natural features related to human presence which are introduced by or significantly influenced by human activity or associated with significant persons, events, or historic patterns;
- Evaluate activities characterized by distinctive or unusual merchandise, materials, manner of operation or by historical or cultural associations;
- List the character-defining features and analyze the integrity of all historic resources on the site and in the API.

The analysis will include a Secretary of the Interior's Standards Analysis of the proposed project for individually significant resources within the subject property.

CONCLUSION

Staff requests the public and the Landmarks Board to provide comments on what types of information and analysis, including alternatives, should be considered in the EIR.

Prepared by: lebersatt Cind

Rebecca Lind Planner III

Reviewed by: Catherine Payne Acting Development Planning Manager Bureau of Planning

ATTACHMENTS: A. Notice of Preparation B. Preliminary Plans



DALZIEL BUILDING • 250 FRANK H. OGAWA PLAZA • SUITE 3315 • OAKLAND, CALIFORNIA 94612

CITY OF OAKLAND

Planning and Building Department Bureau of Planning

(510) 238-3941 FAX (510) 238-6538 TDD (510) 238-3254

NOTICE OF PREPARATION (NOP) OF A ENVIRONMENTAL IMPACT REPORT CALIFORNIA COLLEGE OF THE ARTS REDEVELOPMENT PROJECT

The City of Oakland's Planning and Building Department, Bureau of Planning, is preparing an Environmental Impact Report (EIR) on the California College of the Arts (CCA) and Clifton Hall Redevelopment Project (the project) as identified below and is requesting comments on the scope and content of the EIR. The EIR will address the potential physical and environmental effects that the Project may have on each of the environmental topics outlined in the California Environmental Quality Act (CEQA). The City has <u>not</u> prepared an Initial Study. Under CEQA, a Lead Agency may proceed directly with EIR preparation without an Initial Study if it is clear that an EIR will be required. The City has made such determination for the project.

The City of Oakland is the Lead Agency for the project and is the public agency with the greatest responsibility for approving the project or carrying it out. This notice is being sent to Responsible Agencies and other interested parties. Responsible Agencies are those public agencies, besides the City of Oakland, that also have a role in approving or carrying out the project. When the EIR is published, it will be sent to all Responsible Agencies and to others who respond to this NOP or who otherwise indicate that they would like to receive a copy.

Responses to this NOP and any questions or comments should be directed in writing or via email to: Rebecca Lind, Planner III, City of Oakland, Bureau of Planning, 250 Frank H. Ogawa, Suite 3315 Oakland, CA 94612; (510) 238-6472 (phone); or by e-mail at <u>RLind@oaklandca.gov</u>. Written comments on the NOP must be received at the above mailing or e-mail address <u>by 4:00 p.m. on August 23, 2019</u>. Please reference case number ER19003 in all correspondence. In addition, comments may be provided at the EIR Scoping Session Public Hearings to be held before the Landmarks Preservation Advisory Board and the City Planning Commission.

All comments should focus on potential impacts on the physical environment, ways in which potential adverse effects might be minimized, and alternatives to the project in light of the EIR's purpose to provide useful and accurate information about such factors.

EIR SCOPING SESSION PUBLIC HEARINGS:

(1) The Landmarks Preservation Advisory Board Monday August 12, 2019 at 6:00pm Oakland City Hall, Council Chambers 1 Frank H. Ogawa Plaza

> 2) City Planning Commission Wednesday, August 21, 2019 at 6:00pm Oakland City Hall, Council Chambers 1 Frank H. Ogawa Plaza

PROJECT TITLE: California College of the Arts and Clifton Hall Redevelopment Project (Case File No. ER19003)

PROJECT LOCATION: The approximately 4.2-acre project site is in the Rockridge Neighborhood of the greater Oakland area, and is composed of two parcels with the following Assessor's Parcel Numbers: 14-1243-1-1 and 14-1246-2. The proposed project site to be analyzed in the EIR is split into two separate development sites, both of which front Broadway, but are separated by Clifton Street. Parcel 1 is a 3.9-acre site located at 5200 Broadway (APN 14-1243-1-1) and is bound by Broadway to the west, Clifton Street to the north, a multi-family apartment complex to the east, and the Rockridge Shopping Center access road to the south. Parcel 2 is a 0.3-acre site located at 5276 Broadway (APN 14-1246-2) and is bound by Broadway to the west, Broadway Terrace to the north, a multi-family residential building and the Oakland Technical High School (Upper Campus) to the east, and Clifton Street to the south (see Figure 1, Project Location and Regional Overview and Figure 2, Project Site). For the purposes of CEQA, the two development sites will be considered the whole project, but each site may be developed separately.

PROJECT SPONSOR: Arts Campus Holdings, LLC

EXISTING CONDITIONS: Parcel 1 consists of Oakland branch of the California College of the Arts, an educational institution that is a center for art. The California College of the Arts campus includes a complex of fifteen educational-use buildings and grounds. The buildings are between one and three stories in height, and range in date of construction from circa 1880 to 1992. Parcel 2 consists of a current 100-bed dormitory serving CCA students, known as Clifton Hall. Parcel 1 was identified in 1986 by the Oakland City Historic Survey as the California College of Arts & Crafts District and an Area of Primary Importance (API). The main campus is within the API and includes two City Landmarks with individual B1+ ratings within it. Parcel 2 is not within the API. Two landmarked properties, Mackey Hall and the Carriage House are located in the API as noted. The API also contains several individual buildings and elements that might be considered historic resources under the National Register of Historic Places, the California Register of Historical Resources, and/or by the City of Oakland, including:

- Two Sequoia trees
- Broadway Wall and Stairs
- Facilities Building
- B Building
- Founder's Hall
- Martinez Hall
- Noni Eccles Treadwell Ceramic Arts Center

In addition to the entirety of the Broadway Wall, the Carnegie bricks edging paths near Mackey Hall and the row of eucalyptus trees that runs from the vehicular entry at Broadway toward Mackey Hall are also associated with the Treadwell Estate and are also considered secondary associated landscape features of Mackey Hall.

The project site is approximately 0.6-miles south of Rockridge Bay Area Rapid Transit District (BART) Station and approximately 600 feet east of the Claremont Country Club. The project site is also approximately 0.6-miles south of Highway 24, 1-mile north of Interstate 580, and 1.4-miles west of Highway 13.

Parcel 1 containing the main campus (APN 14-1243-1-1) has a General Plan land use designation of "Institution" and is zoned as "Neighborhood Commercial Zone (CN-1)" and "Mixed Housing Residential Zone 3 (RM-3)". Parcel 2 containing Clifton Hall (APN 14-1246-2) has a General Plan land use designation of "Urban Residential" and is zoned as "Neighborhood Commercial Zone (CN-1)".

The project site is not included in the list of Hazardous Waste and Substances sites in the Department of Toxic Substances Control (DTSC) EnviroStor database, one of the lists meeting the "Cortese List" requirements (http://www.calepa.ca.gov/sitecleanup/corteselist/, accessed April 2019).

PROJECT DESCRIPTION: The applicant proposes to develop the CCA Oakland Campus property and the adjacent Clifton Hall property with the following key initial plan elements:

- 1. Change in Land Use and Zoning.
 - Parcel 1 General Plan: The application requests a General Plan Amendment from Institution Land Use on Parcel 1 to Community Commercial Land Use.
 - Parcel 2 General Plan: The application also requests a General Plan Amendment from Urban Residential Use on Parcel 2 to Community Commercial Land Use.
 - Rezoning: The application requests a Rezoning from Mixed Housing Residential Zone 3 and CN-1 to CC 2 on Parcels 1 and 2.
 - Parcel 1 Height: The rezone request includes a change from a 35-foot Height Area to a combination of 90-foot and 160-foot Height Areas.
 - Parcel 2 Height: The rezone request includes a change from 35-foot Height Area to a 45foot Height Area.
- 2. Redevelopment of the California College of Arts and Crafts "main campus" on Parcel 1 including the following proposal:
 - Demolition of 10 of the existing buildings on the campus.
 - Demolition of existing landscaping except for 7 Sequoia, 1 Magnolia, and 4 Live Oak (to be transplanted).
 - Demolition of the entry arch and entry wall on Broadway except the portion of the wall adjacent to the entry staircase.
 - Preservation and renovation of the two landmarked buildings, Carriage Hall and Mackey Hall, and historic entry staircase. Partial restoration and renovation of the potentially rated Facilities Building.
 - Box and Transplant 4 Live Oak.
 - Development of:
 - o Four perimeter residential buildings ranging from 5 to 8 stories
 - One residential tower at 19 stories
 - Residential units on main campus: 554
 - o 24,000 square feet of affordable arts production space
 - o 6,300 square feet of affordable office space for arts non-profits
 - o 1.71-acres of public open space
 - o 0.34-acres of group-usable open space

- 367 automobile parking garage
- o 554 bicycle parking spaces
- 3. Renovations to convert Clifton Hall to residential on Parcel 2 including the following proposals:
 - Conversion from a 120-bed/57-room dormitory to 35 affordable residential units for artists at 50-60% of AMI.
 - Retention of 33 automobile underground parking spaces.
 - 35 bicycle parking spaces.

PROBABLE ENVIRONMENTAL EFFECTS: It is anticipated that the project may have significant environmental impacts to the following: Aesthetics and Shade and Shadow, Air Quality, Biological Resources, Geology and Soils, Greenhouse Gas Emissions, Hazards and Hazardous Materials, Historic and Cultural Resources (related to the CCA "main campus"), Hydrology and Water Quality, Land Use and Planning Policy, Noise and Vibration, Population and Housing, Traffic and Transportation. All of the noted environmental factors will be analyzed in the EIR.

The Project, as currently understood, does not have the potential for significant impacts on the following environmental factors, and, as a result, these environmental factors will receive limited analysis in this EIR: Agriculture and Forest Resources, Mineral Resources, Recreation, Public Services and Utility Systems, and Historic and Cultural Resources (related to Clifton Hall).

The Draft EIR will also examine a reasonable range of alternatives to the project, including the CEQA-mandated No Project Alternative and other potential alternatives that may be capable of reducing or avoiding potential environmental effects.

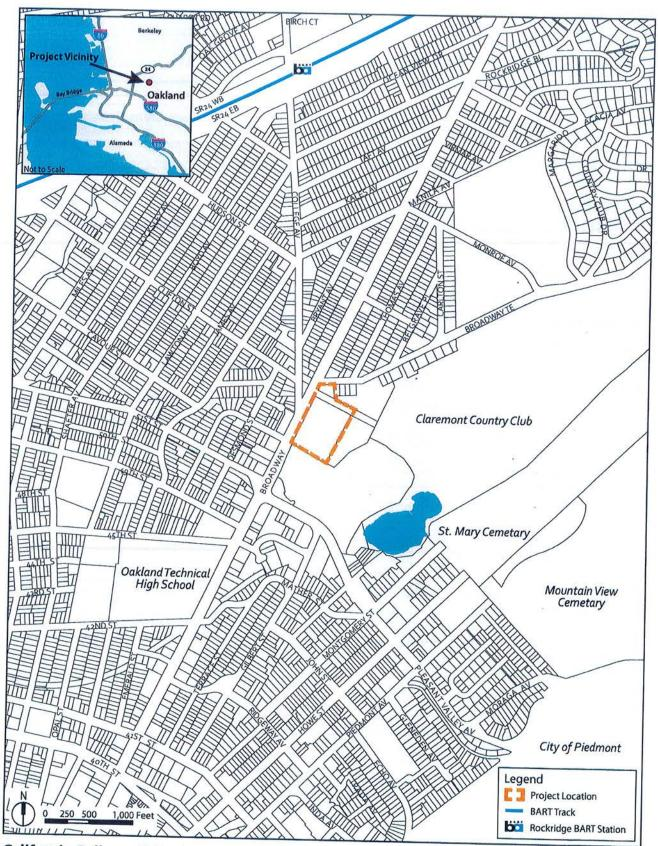
June 21, 2019 Case File Number: ER19003

mathland

Rebecca Lind City of Oakland Planner III

Attachments:

Figure 1: Project Location and Regional Overview Map Figure 2: Project Site



California College of the Arts and Clifton Hall Redevelopment Project Notice of Preparation



California College of the Arts and Clifton Hall Redevelopment Project Notice of Preparation Source: Google, 2018.

> Figure 2 Project Site



PROJECT DIRECTORY

CO-OWNER

EMERALD FUND 532 FOLSOM ST. SAN FRANCISCO, CA 94105 CONTACT: MARC BABSIN PHONE: 415.489.1329

CO-OWNER

EQUITY COMMUNITY BUILDERS LLC 38 KEYES AVENUE, SUITE 201 SAN FRANCISCO, CA 94129 CONTACT: JOHN CLAWSON PHONE: 415.561.6200

ARCHITECT OF RECORD

SOLOMON CORDWELL BUENZ ARCHITECTS 255 CALIFORNIA STREET, 3/F SAN FRANCISCO, CA 94111 CONTACT: STRACHAN FORGAN PHONE: 415.216.2450

ARCHITECT

LEDDY MAYTUM STACY ARCHITECTS

444 SPEAR STREET, SUITE 201 SAN FRANCISCO, CA 94105 CONTACT: MARSHA MAYTUM PHONE: 415,495,1700

ARCHITECT

JENSEN ARCHITECTS 833 MARKET STREET, 7/F SAN FRANCISCO, CA 94103 CONTACT: MARK JENSEN PHONE: 415.348.9650

ARCHITECT (CLIFTON HALL) MARK HORTON / ARCHITECTURE 135 SOUTH PARK SAN FRANCISCO, CA 94107 CONTACT: MARK HORTON PHONE: 415.543.3347

LANDSCAPE ARCHITECT CMG LANDSCAPE ARCHITECTURE 444 BRYANT STREET SAN FRANCSICO, CA 94107 CONTACT: KEVIN CONGER PHONE: 415,495,3070

CMG | JENSEN | LMS

PROJECT DESCRIPTION

PROJECT SUMMARY

The proposed project would replace the existing California College of Arts campus with a mix of uses: residential, arts space, office space and community open space. The site is approximately four acres. The project would include:

- 589 homes, including 35 deeply affordable homes for artists (29 homes at 50% of AMI and 6 homes at 60% of AMI)
- The conversion of an existing dormitory building (Clifton Hall) into the 35 homes referred to above
- 24,000 sq ft of art space/live-work space
- 6,300 sq ft of office space for arts non-profits
- Preservation of 3 historic buildings and a historic entry staircase
- 400 442 auto parking spaces
- 589 bicycle parking spaces .
- 1.5 acres of public open space .
- Four perimeter buildings from 5-8 stories
- One 19-story building

LOCATION

The project site is located on Broadway, between Clifton, Butler (abandoned, currently a driveway leading to Safeway) and Anderson (abandoned, currently a trench separating the apartments at 225 Clifton and the project site.) The Broadway frontage measures 472 feet and the Clifton frontage measures 360 feet. Current use of the property is the Oakland campus of California College of Arts, who will be relocating its entire operation.

The property sits opposite to a variety of small scale commercial establishments along Broadway and is surrounded by a shopping mall, apartment buildings and a vacant lot (planned for a new shopping center) on the south.

TABLE OF CONTENTS

- A0.01 A0.02 A1.01 A1.02 A1.03 A1.04 A1.05 A1.06 A1.07 A1.11 A1.12 L-1 L-2 L-3 A2.01 A2.02 A2.03 A2.04 A2.05 A2.06 A2.07 A2.08 A2.00 A2.01 A2.02 A2.03 A2.04 A2.05 A2.06 A2.07 A2.08 A2.00 A2.10 A2.01 A2.02 A2.03 A2.04 A2.05 A2.06 A2.07 A2.08 A2.00 A2.10 A2.01 A2.02 A2.03 A2.04 A2.05 A2.06 A2.07 A2.08 A2.00 A2.10 A2.01 A3.01 A3.02 A3.01 A3.02 A3.01 A3.02 A3.03 A3.04 A3.11 A3.12 A4.11 A4.12 A4.12 A4.12 A4.23 A4.20 A3.12 A4.11 A3.12 A4.12 A4.12 A4.23 A4.20 A3.2	FLOOR PLAN - L4 FLOOR PLAN - L5 FLOOR PLAN - L6 FLOOR PLAN - L7 FLOOR PLAN - L7 FLOOR PLAN - L8 - L19 BUILDING ELEVATIONS - WEST BUILDING ELEVATIONS - NORTH BUILDING ELEVATIONS - EAST BUILDING ELEVATIONS - SOUTH BUILDING SECTIONS BUILDING SECTIONS VIEW OF GARDEN FROM BROADWAY VIEW OF GARDEN FROM BROADWAY VIEW OF BROADWAY/ CLIFTON CORNER VIEW OF GARDEN TOWARDS BAY VIEW OF GARDEN TOWARDS BAY VIEW OF PROMENADE TOWARDS MACKY HALL AERIAL VIEW CONTEXTUAL VIEWS - BROADWAY & 49TH CONTEXTUAL VIEWS - BROADWAY & MONROE

CALIFORNIA COLLEGE OF ARTS OAKLAND CAMPUS SITE REDEVELOPMENT PLAN

ENVIRONMENTAL APPLICATION PLAN SET (MARCH 20, 2019)

ITENTS

CEL MAP

PROJECT TEAM, DESCRIPTION & TABLE OF CONTENTS

A0.01

CCA site area	see A1.02	171,942
Clifton Hall site area	see A1.02	12,230
Total Site Area		184,172

New Buildings:	A, B, C, D, E					
Existing Buildings:	F, MH, CH, FB					

BUILDING SITE COVERAGE								
New	A+E	see A1.11	53,742					
New	B+C	see A1.11	26,895					
New	D	see A1.11	12,094					
Clifton Hall	F		11,878					
Macky Hall	MH		2,386					
Carriage House	CH		1,290					
Facilities Building	FB		880					
Site Coverage			109,165					
Site Coverage %			59%					

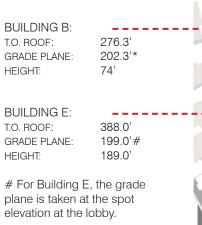
OPEN SPACE (ex. Clifton Hall S				
Site Grounds	Site		74,626	
Various terraces	A-E		3,000	
Amenity deck (L6 of Bldg A)	Amenity deck (L6 of Bldg A) A			
Open space area		89,226		
Open Space coverage (CCA Site	only)		52%	

PARKING COUNT (BY BUILDING/ FLOOR)								
	Bldg	floor	parking					
	A	L5	14					
	A	L4 + L4.5	53					
	A	L3 + L3.5	53					
	A	L2 + L2.5	53					
	A	L1 + L1.5	53					
	A	P1	45					
	A	P2	58					
	В	P1	38					
New Residential Parking	A+B	Subtotal	367					
Existing Clifton Hall Parking	F	LEVEL 1	12					
Existing Clifton Hall Parking	F	LEVEL 2	21					
Additional on-site Parking			42					
total parking count (0.75/ unit)			442					

RESIDENTIAL						unit type	2+	2	1+D	1	1 JR
	Bldg.	#/flrs	grade plane	roof	height (Ft)	approx. unit size (SF)	1100	950	800	700	550
New Residential	A	6-7	183.5	257.3	73.8		25	20	19	48	11
New Residential	В	8	202.3	276.3	74.1		15	15	7	53	11
New Residential	С	8	208.5	286.0	77.5		14	19	0	25	9
New Residential	D	6-8	186.0	240.8/260.8	58-78		26	15	8	24	0
New Residential	E	14	199.0	388.0	189.0		53	14	14	53	28
Renovation	F (Clifton Hall)	4	170.0	215.0	45.0		11			17	
RESIDENTIAL	subtotal						144	83	48	220	59
	unit mix						24%	14%	8%	37%	10%

AMENTIES/ ARTS									
New Art Space	A	2							
Renovation	Macky Hall (MH)	2							
Renovation	Carriage House (CH)	2							
Renovation	Facilities Building (FB)	2	<- renovat	ed as history	interpreti	ve center			
AMENTIES/ ARTS	Subtotal								

					unit type	2+	2	1+D	1	1 JR	ST	unit count	GSF
PROJECT	Total (Residential + Amen	Support)		144	83	48	220	59	35	589	808,290		
BUILDING SUPPORT	Subtotal												192,000
Ex. Parking	F (Clifton Hall)	2											19,100
New Parking & BOH	В	1											12,000
New Parking & BOH	A	6											160,900
BUILDING SUPPORT													



257.3'

183.5'*

73.8'



CALIFORNIA COLLEGE OF ARTS OAKLAND CAMPUS SITE REDEVELOPMENT PLAN

BUILDING A:

GRADE PLAN:

T.O. ROOF:

HEIGHT:

CCol ecb estimate Emerald SCE CMG JENSEN LMS

ENVIRONMENTAL APPLICATION PLAN SET (MARCH 20, 2019)

2	ST	unit count	GSF
50	470		
.1	10	133	143,700
.1	4	105	101,900
9	8	75	87,600
0	6	79	83,800
8	0	162	139,000
	7	35	26,010
59	35	589	582,010
%	6%	100%	
			24,000
			6,500
			2,580
			1,200
			34,280
			160,900
			12,000
			19,100
			192,000



BUILDING C: T.O. ROOF: GRADE PLANE: HEIGHT:

286.0' 208.5'* 77.5'

BUILDING D: T.O. ROOF: GRADE PLANE: HEIGHT:

240.8'/260.8' 186.0'* 58'-78' (this height range is measured at multiple spots.)

* Grade plane elevation for each building is calculated independently by averaging the spot elevations of proposed grade at the four points 5' away from the each building corner.

PROJECT DATA & HEIGHT CALCULATION

A0.02



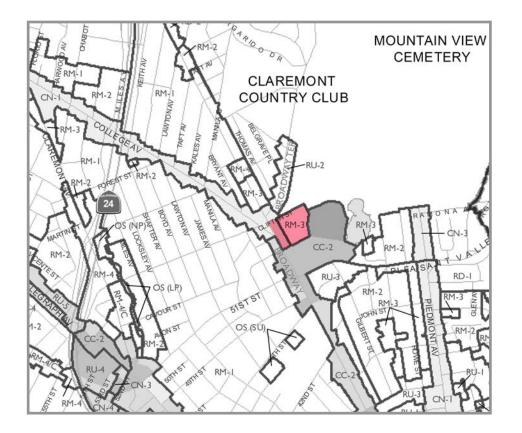




ENVIRONMENTAL APPLICATION PLAN SET (MARCH 20, 2019)

A1.01

VICINITY PLAN

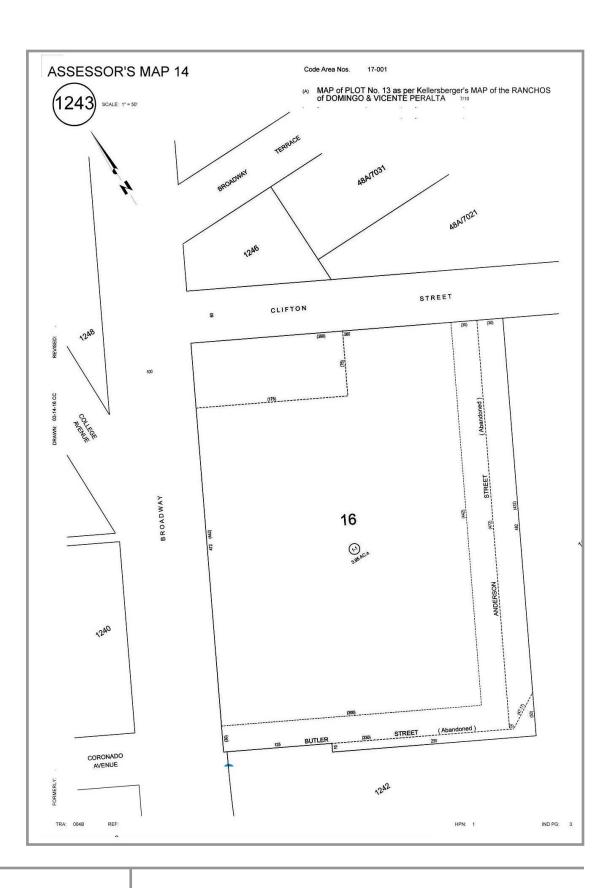


Project Parameters

Current Zoning District: Mixed Housing Type Residential Zone 3 (RM-3) & Neighborhood Commercial Zone (CN-1)

CCA CAMPUS SITE

- Address: 5200 Broadway, Oakland, CA 94618
- APN: 14-1243-1-1
- Lot Area: 171,942 SF
- CLIFTON HALL SITE
- Address: 5276 Broadway, Oakland, CA 94618
- APN: 14-1246-2 (Clifton Hall)
- Lot Area: 12,230 SF



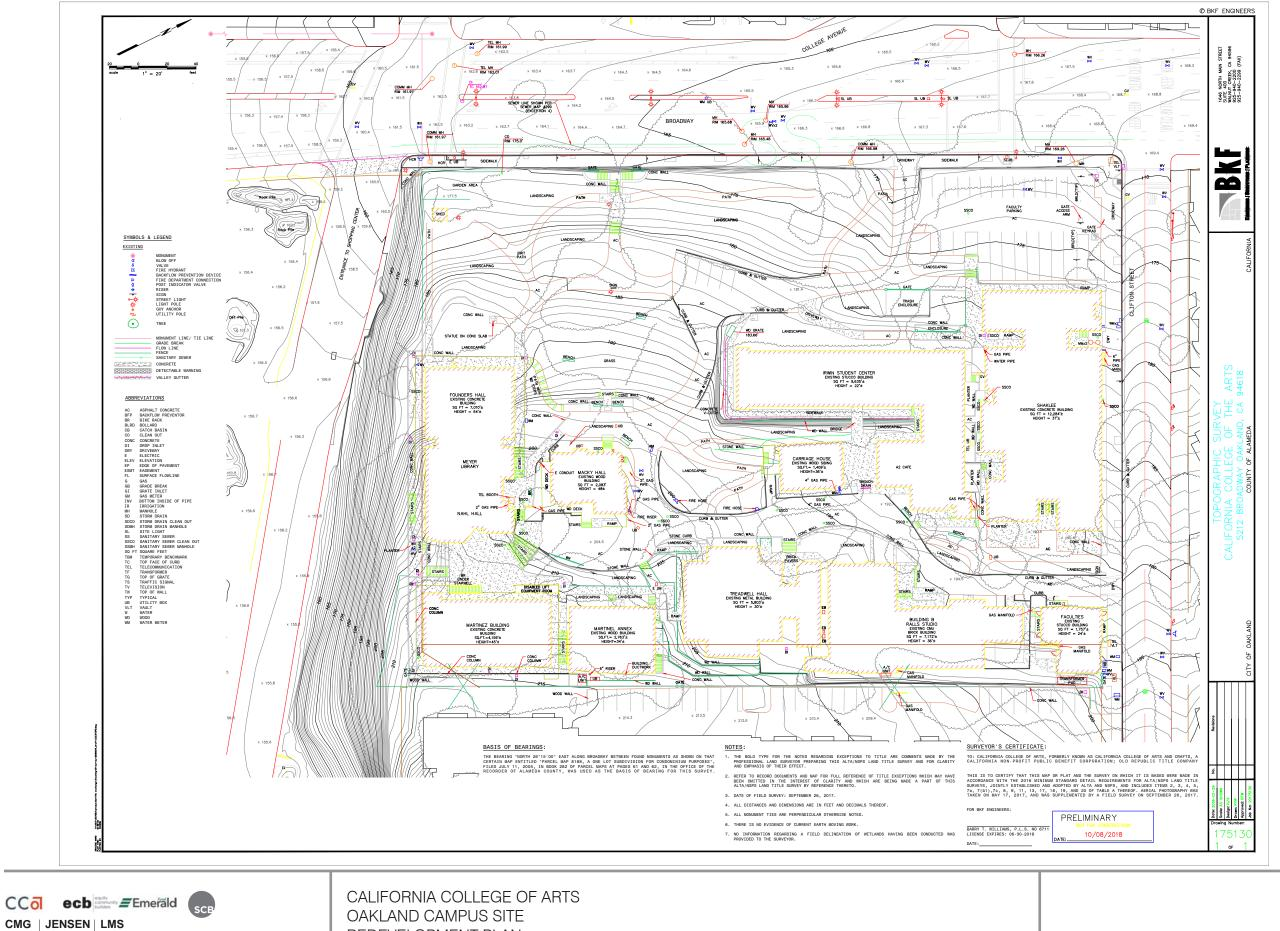
CCol ecb Contraction Contracti

CALIFORNIA COLLEGE OF ARTS OAKLAND CAMPUS SITE REDEVELOPMENT PLAN

ENVIRONMENTAL APPLICATION PLAN SET (MARCH 20, 2019)

A1.02

ZONING AND CODE ANALYSIS ASSESSOR'S PARCEL MAP



ENVIRONMENTAL APPLICATION PLAN SET (MARCH 20, 2019)

REDEVELOPMENT PLAN



SITE SURVEY

Note: the survey is oriented differently (Broadway is at the top of the page relative to the campus site) from the architectural and landscape plans (Broadway is at the bottom of the page relative to the campus site.)







MACKY HALL (PROMENADE SIDE)



GENERAL CONTEXT ON CAMPUS SITE

CCol ecb Contraction CMG JENSEN LMS

CALIFORNIA COLLEGE OF ARTS OAKLAND CAMPUS SITE REDEVELOPMENT PLAN

© 2018 SOLOMON CORDWELL BUENZ

ENVIRONMENTAL APPLICATION PLAN SET (MARCH 20, 2019)



CONTEXT PHOTOS -CCA CAMPUS SITE

CLOSEUP VIEW OF HISTORIC STAIRS AT BROADWAY



VIEW OF HISTORIC STAIRS FROM ACROSS BROADWAY



MACKY HALL (BROADWAY SIDE)









SENIOR HOUSING BUILDING ON BROADWAY



VIEW OF SITE FROM BROADWAY



VIEW OF SITE FROM BROADWAY



VIEW TOWARDS COLLEGE AVE.







VIEW TOWARDS NORTHWEST CORNER OF CCA SITE

CCol ecb

CALIFORNIA COLLEGE OF ARTS OAKLAND CAMPUS SITE REDEVELOPMENT PLAN

© 2018 SOLOMON CORDWELL BUENZ

ENVIRONMENTAL APPLICATION PLAN SET (MARCH 20, 2019)



RETAILS ON BROADWAY ACROSS SITE

SHOPPING MALL



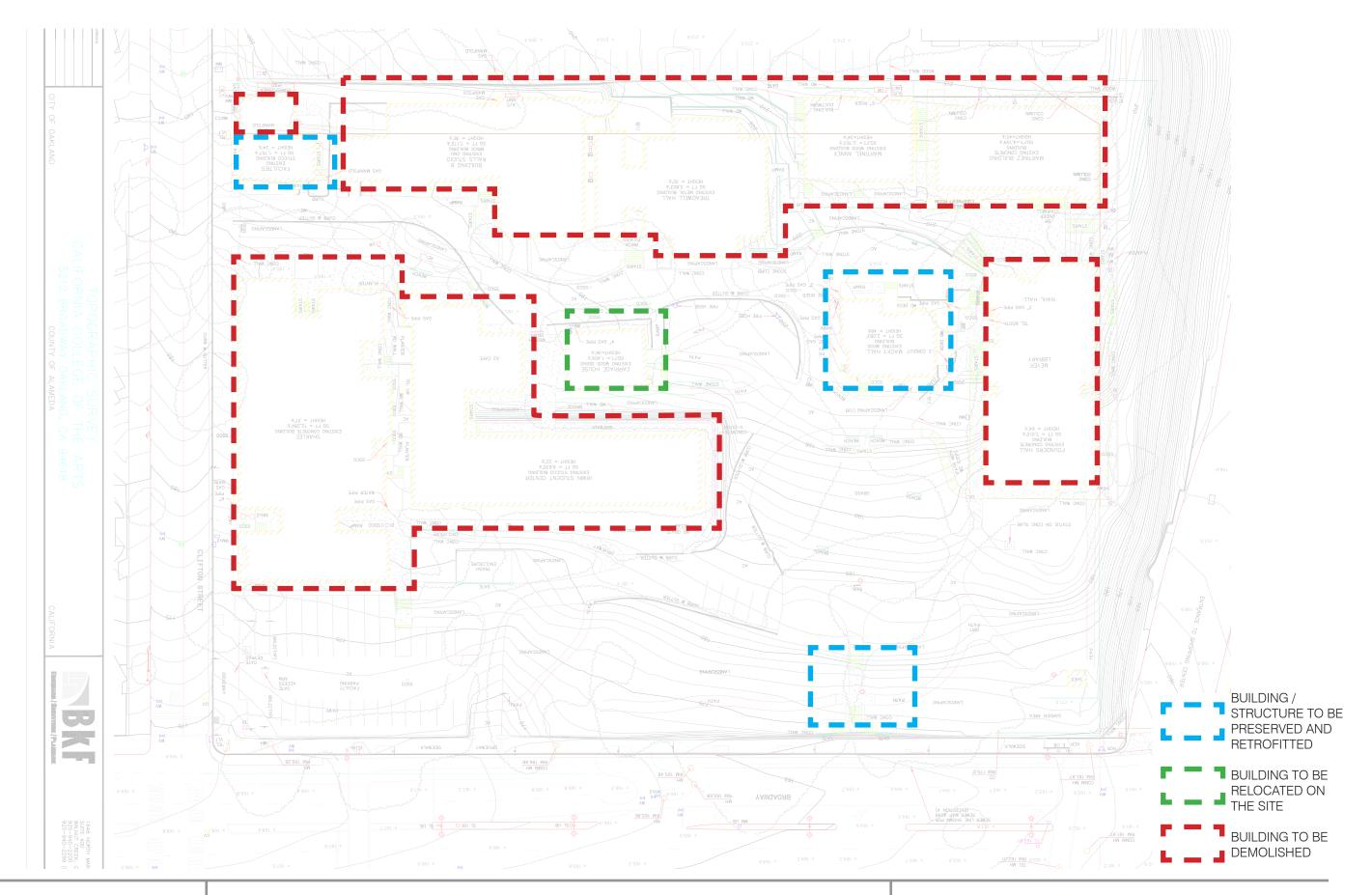
SOUTH SIDE OF SITE/ ACCESS ROAD TO SHOPPING MALL



UNDEVELOPED LOT SOUTH OF SITE

CONTEXT PHOTOS -SURROUNDINGS



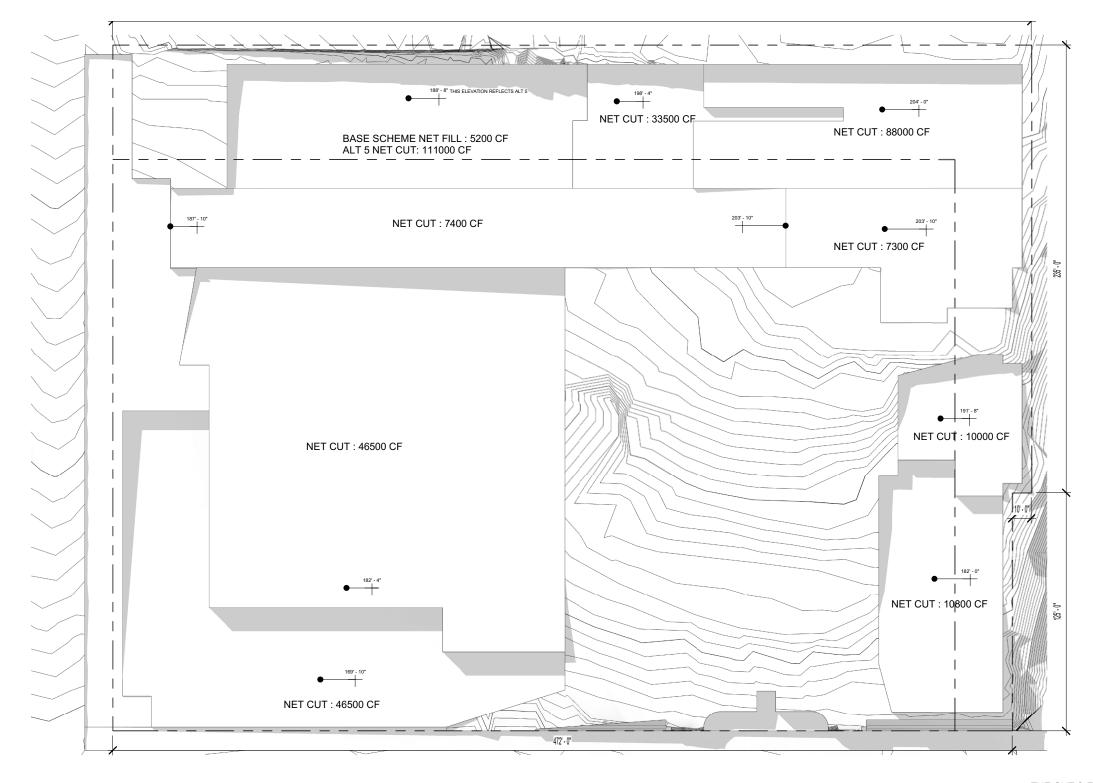




ENVIRONMENTAL APPLICATION PLAN SET (MARCH 20, 2019)

DEMOLITION PLAN







A1.07

EXCAVATION PLAN (CUT & FILL)

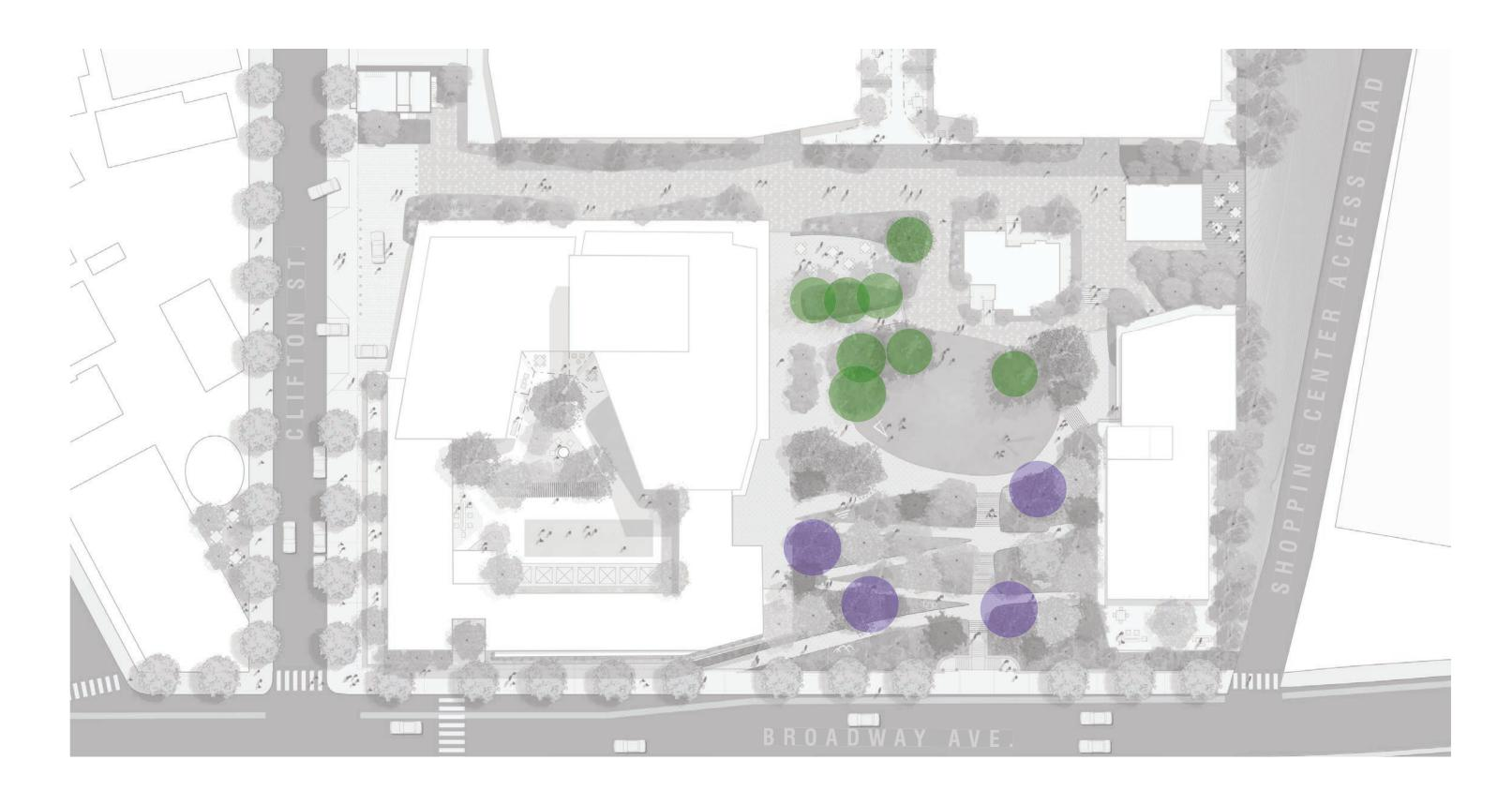
THE CUT & FILL CALCULATIONS ARE PRELIMINARY ESTIMATE. DETAILED CALCULATIONS CAN ONLY BE PERFORMED AFTER DESIGN IS FINALIZED.





ENVIRONMENTAL APPLICATION PLAN SET (MARCH 20, 2019)

A1.12



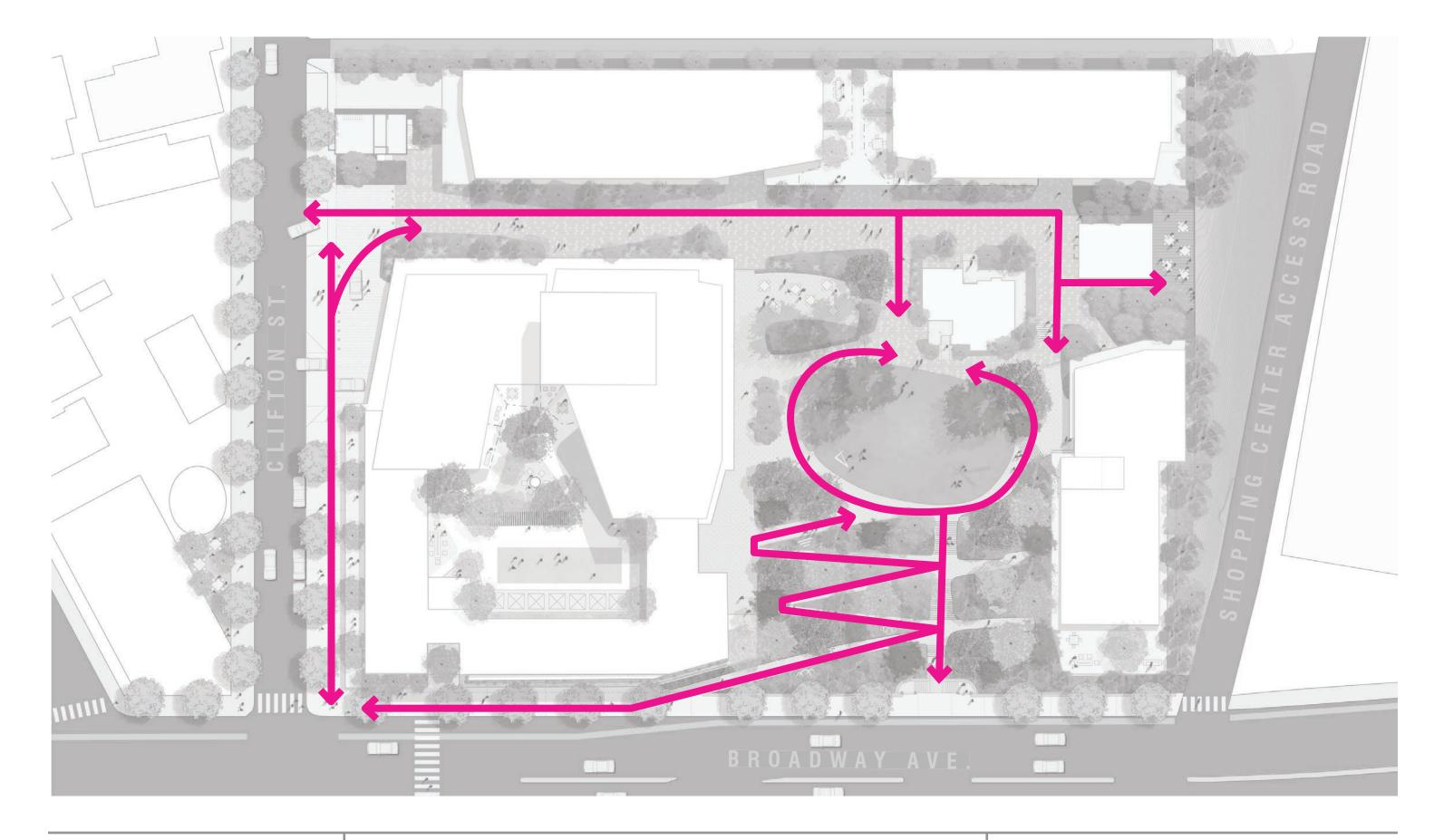


ENVIRONMENTAL APPLICATION PLAN SET (MARCH 20, 2019)

Preserve In Place (green swatch): (7) Sequioa Sempervirens-Redwood (1) Magnolia Grandiflora-Magnolia

Box & Transplant (purple swatch): (4) Quercus Agrifolia-Coast Live Oak

TREE PRESERVATION & RELOCATION





ENVIRONMENTAL APPLICATION PLAN SET (MARCH 20, 2019)

PEDESTRIAN CIRCULATION





ENVIRONMENTAL APPLICATION PLAN SET (MARCH 20, 2019)

ILLUSTRATIVE SITE PLAN



ENVIRONMENTAL APPLICATION PLAN SET (MARCH 20, 2019)





ENVIRONMENTAL APPLICATION PLAN SET (MARCH 20, 2019)








CMG | JENSEN | LMS

ENVIRONMENTAL APPLICATION PLAN SET (MARCH 20, 2019)

REDEVELOPMENT PLAN






CMG | JENSEN | LMS

ENVIRONMENTAL APPLICATION PLAN SET (MARCH 20, 2019)

REDEVELOPMENT PLAN








ENVIRONMENTAL APPLICATION PLAN SET (MARCH 20, 2019)

REDEVELOPMENT PLAN






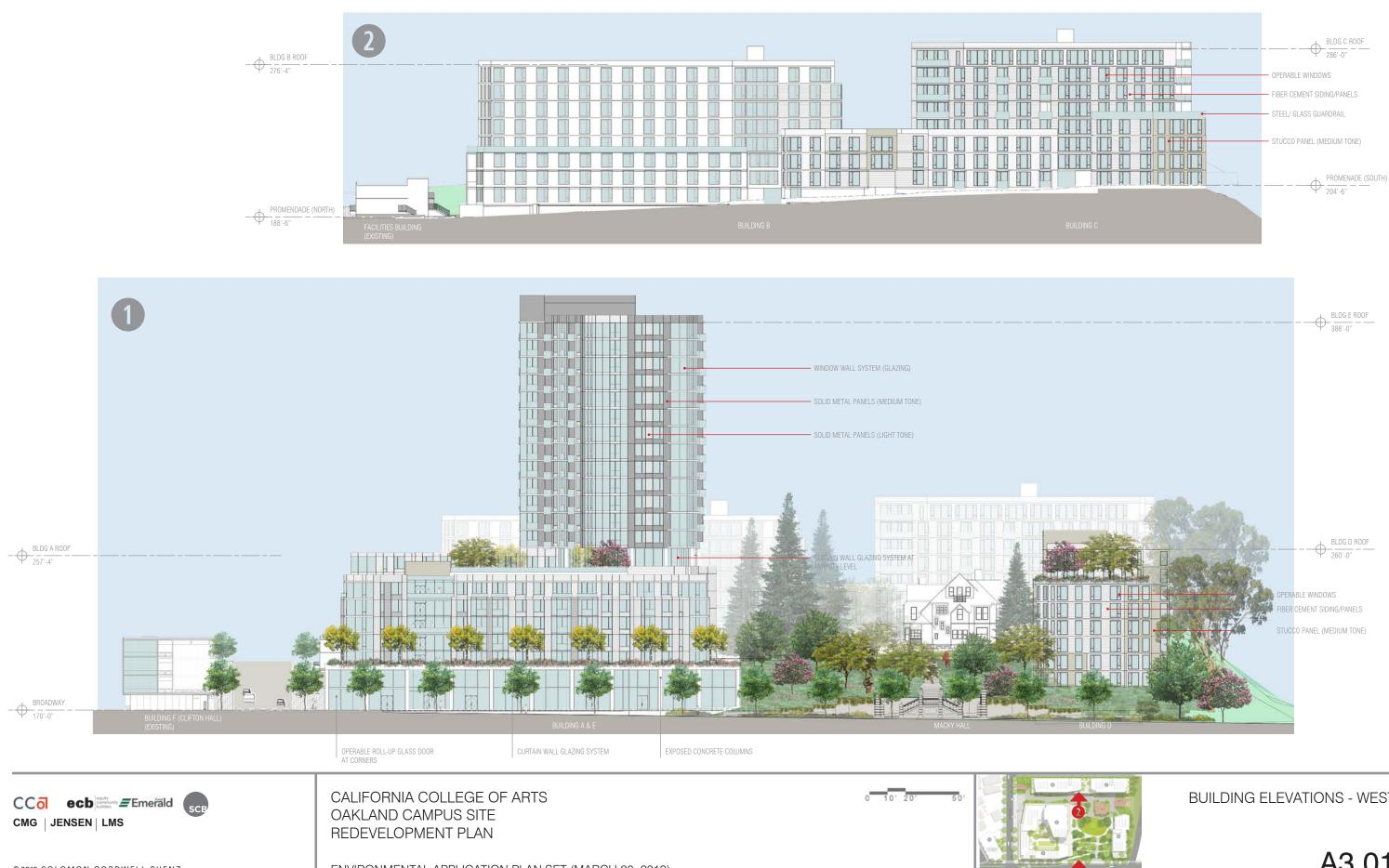












© 2018 SOLOMON CORDWELL BUENZ

ENVIRONMENTAL APPLICATION PLAN SET (MARCH 20, 2019)



A3.01

BUILDING ELEVATIONS - WEST





0 10' 20'



ENVIRONMENTAL APPLICATION PLAN SET (MARCH 20, 2019)



A3.02

BUILDING ELEVATIONS - NORTH







0 10' 20'

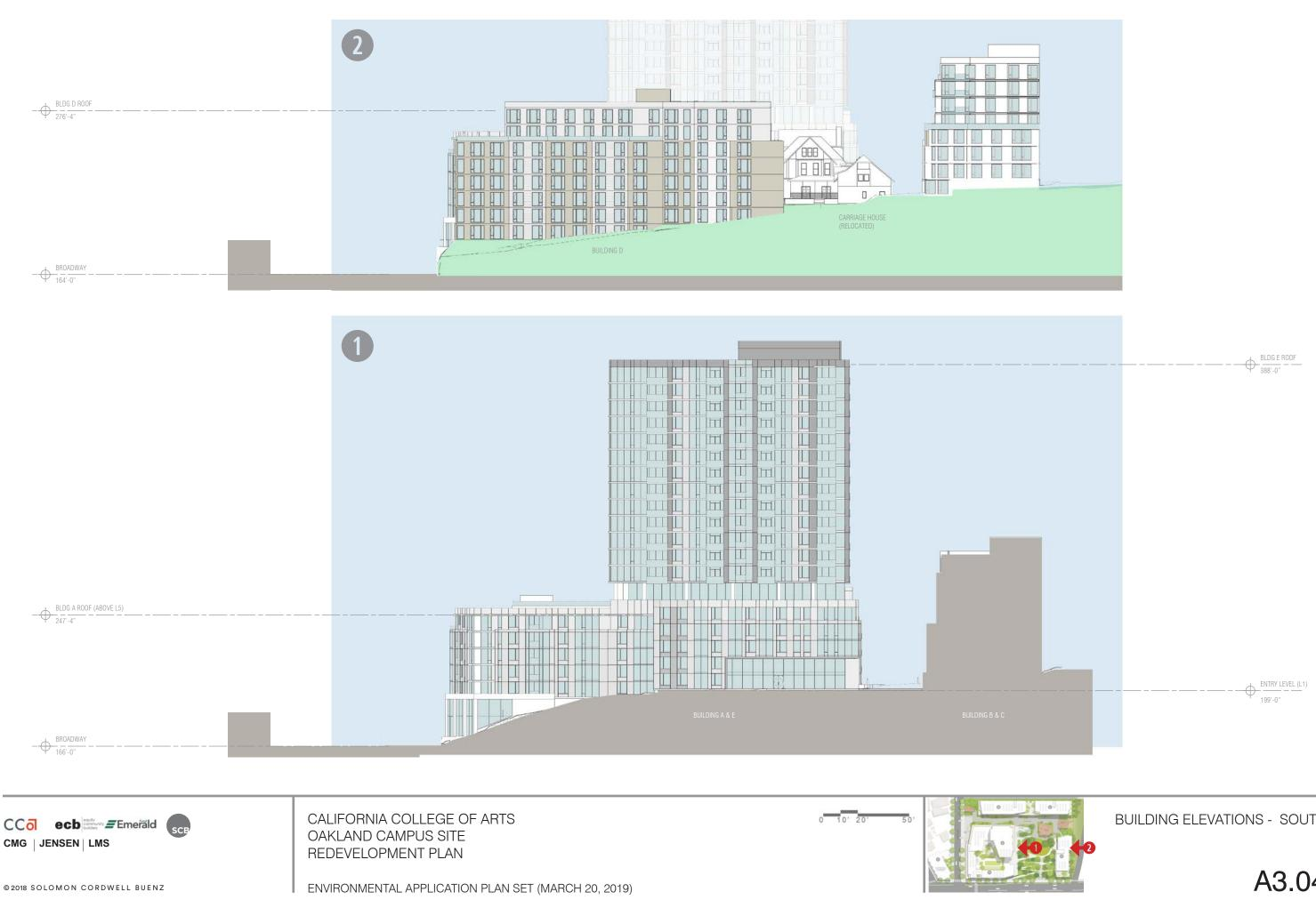


ENVIRONMENTAL APPLICATION PLAN SET (MARCH 20, 2019)



A3.03

BUILDING ELEVATIONS - EAST

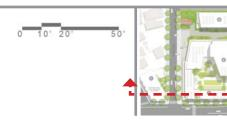


A3.04

BUILDING ELEVATIONS - SOUTH





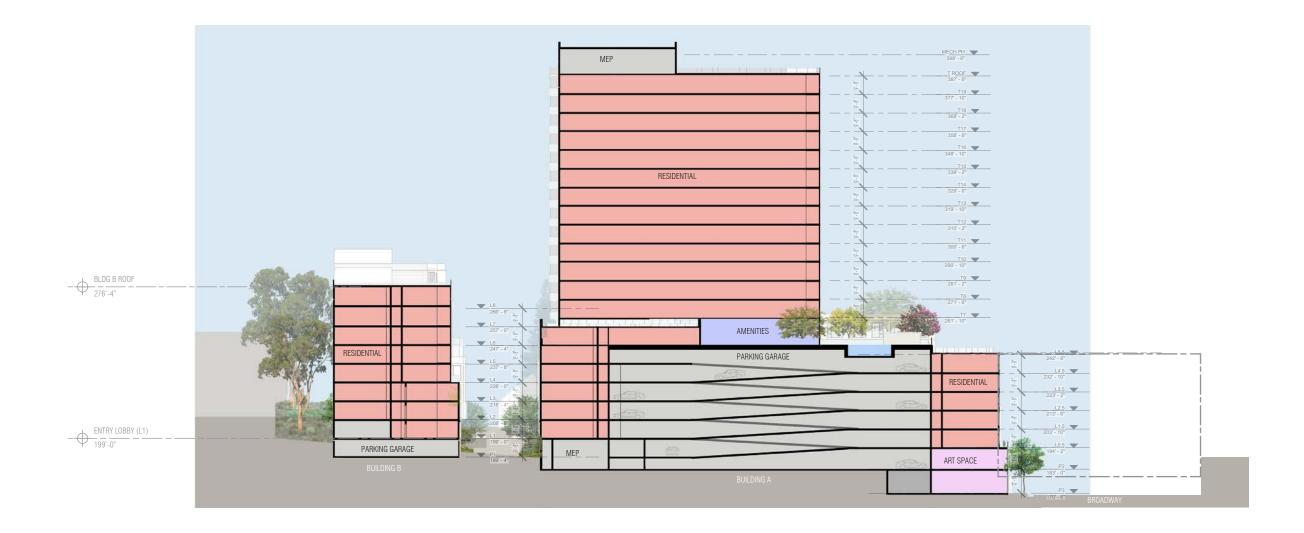


ENVIRONMENTAL APPLICATION PLAN SET (MARCH 20, 2019)





BUILDING SECTIONS







BUILDING SECTIONS



CCol ecb Construction CMG JENSEN LMS

CALIFORNIA COLLEGE OF ARTS OAKLAND CAMPUS SITE REDEVELOPMENT PLAN



ENVIRONMENTAL APPLICATION PLAN SET (MARCH 20, 2019)





A4.11







© 2018 SOLOMON CORDWELL BUENZ

ENVIRONMENTAL APPLICATION PLAN SET (MARCH 20, 2019)



A4.12







ENVIRONMENTAL APPLICATION PLAN SET (MARCH 20, 2019)



VIEW OF ART SPACE/ GARDEN







ENVIRONMENTAL APPLICATION PLAN SET (MARCH 20, 2019)

VIEW OF GARDEN TOWARDS BAY











ENVIRONMENTAL APPLICATION PLAN SET (MARCH 20, 2019)



VIEW OF PROMENADE TOWARDS MACKY HALL






ENVIRONMENTAL APPLICATION PLAN SET (MARCH 20, 2019)



AERIAL VIEW





ENVIRONMENTAL APPLICATION PLAN SET (MARCH 20, 2019)



CONTEXTUAL VIEWS -BROADWAY TR. & CARLTON





ENVIRONMENTAL APPLICATION PLAN SET (MARCH 20, 2019)

CONTEXTUAL VIEWS -BROADWAY & 49TH







ENVIRONMENTAL APPLICATION PLAN SET (MARCH 20, 2019)



CONTEXTUAL VIEWS -BROADWAY & MONROE





ENVIRONMENTAL APPLICATION PLAN SET (MARCH 20, 2019)



CONTEXTUAL VIEWS -COLLEGE & FOREST