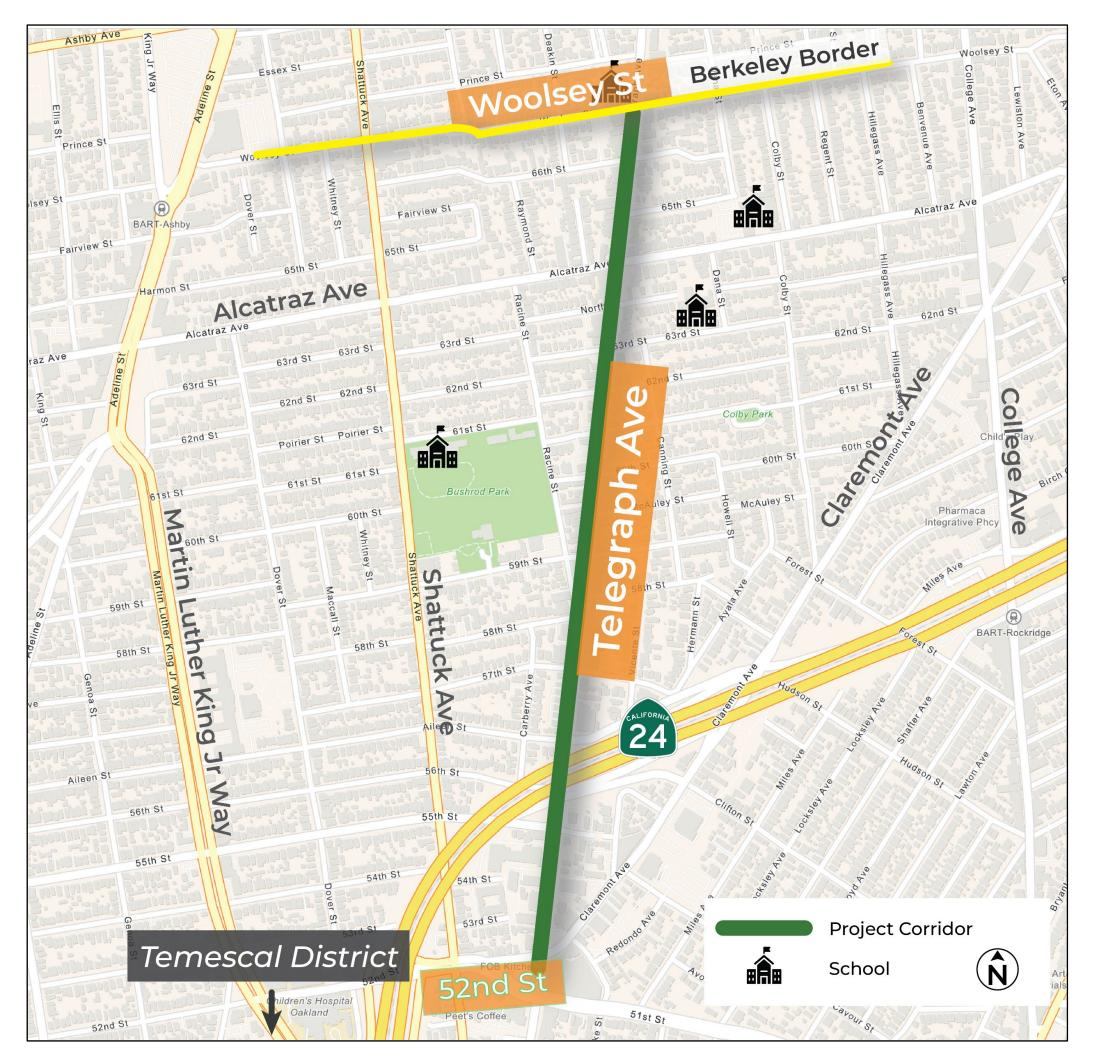
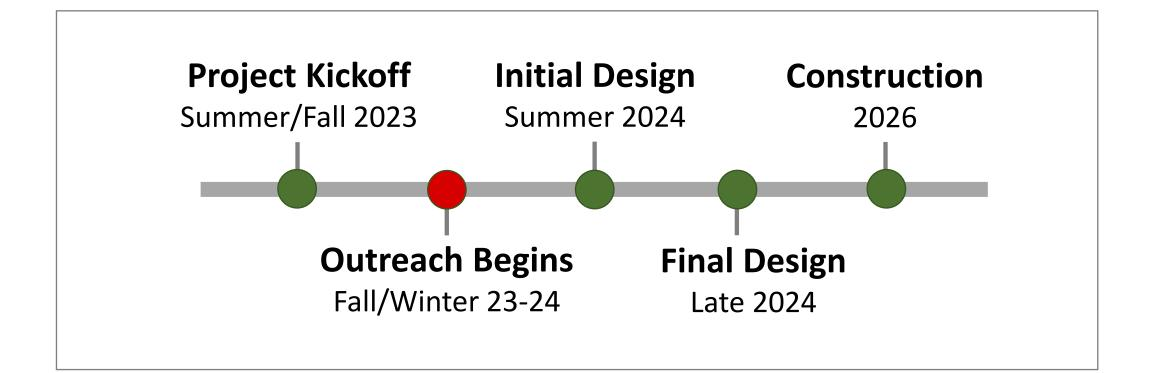
PROJECT MAP: 52nd St to Woolsey St



PROJECT GOALS

- Enhance safety for all street users
- Install accessibility improvements



Bicycling

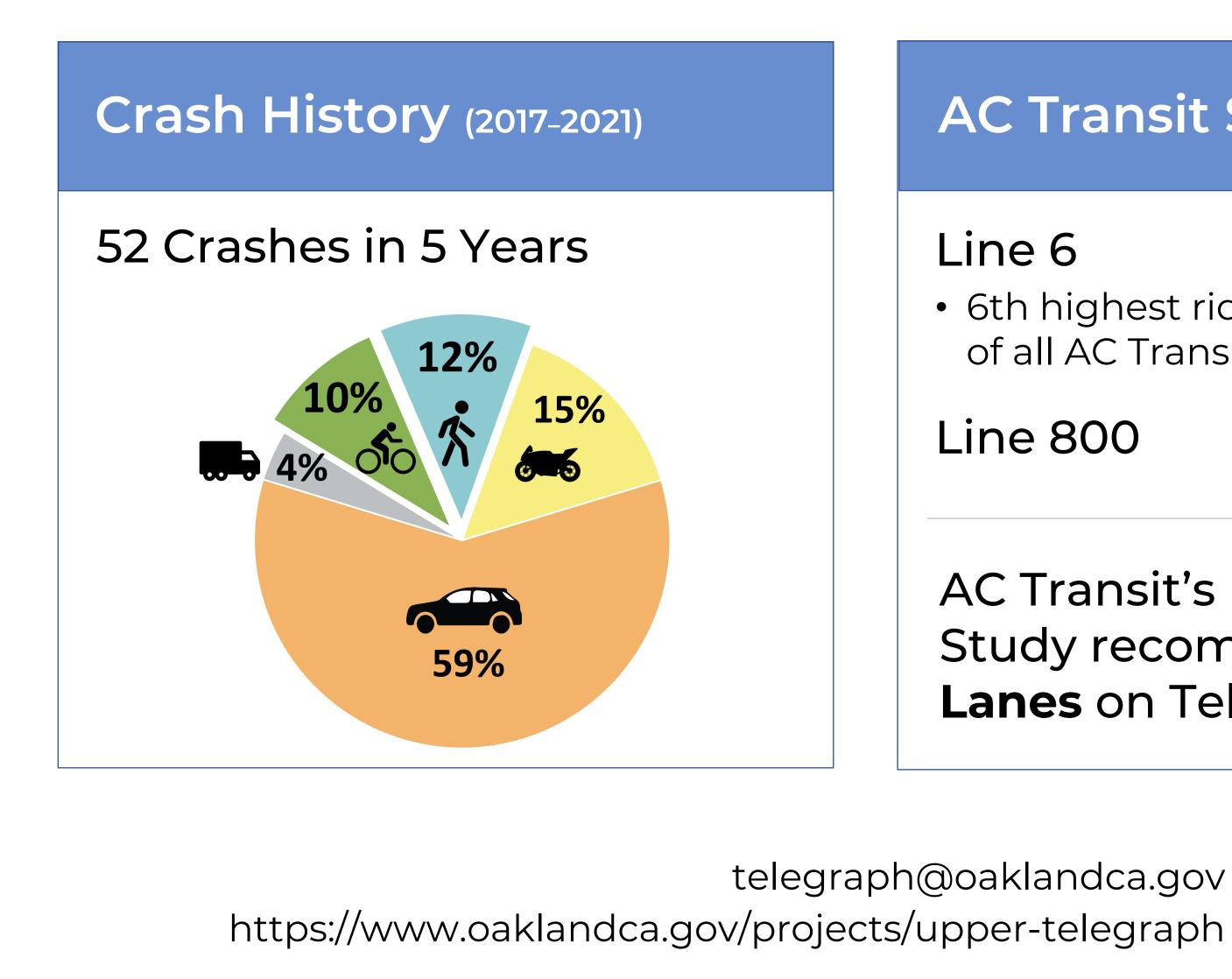
Oakland's 2019 Bike **Plan** recommends separated bike lanes on Telegraph



Current Conditions



No bike lanes from 52nd to Aileen





Paint-only bike lanes from Aileen to Woolsey

AC Transit Service ____

- Line 6
- 6th highest ridership of all AC Transit lines

Line 800

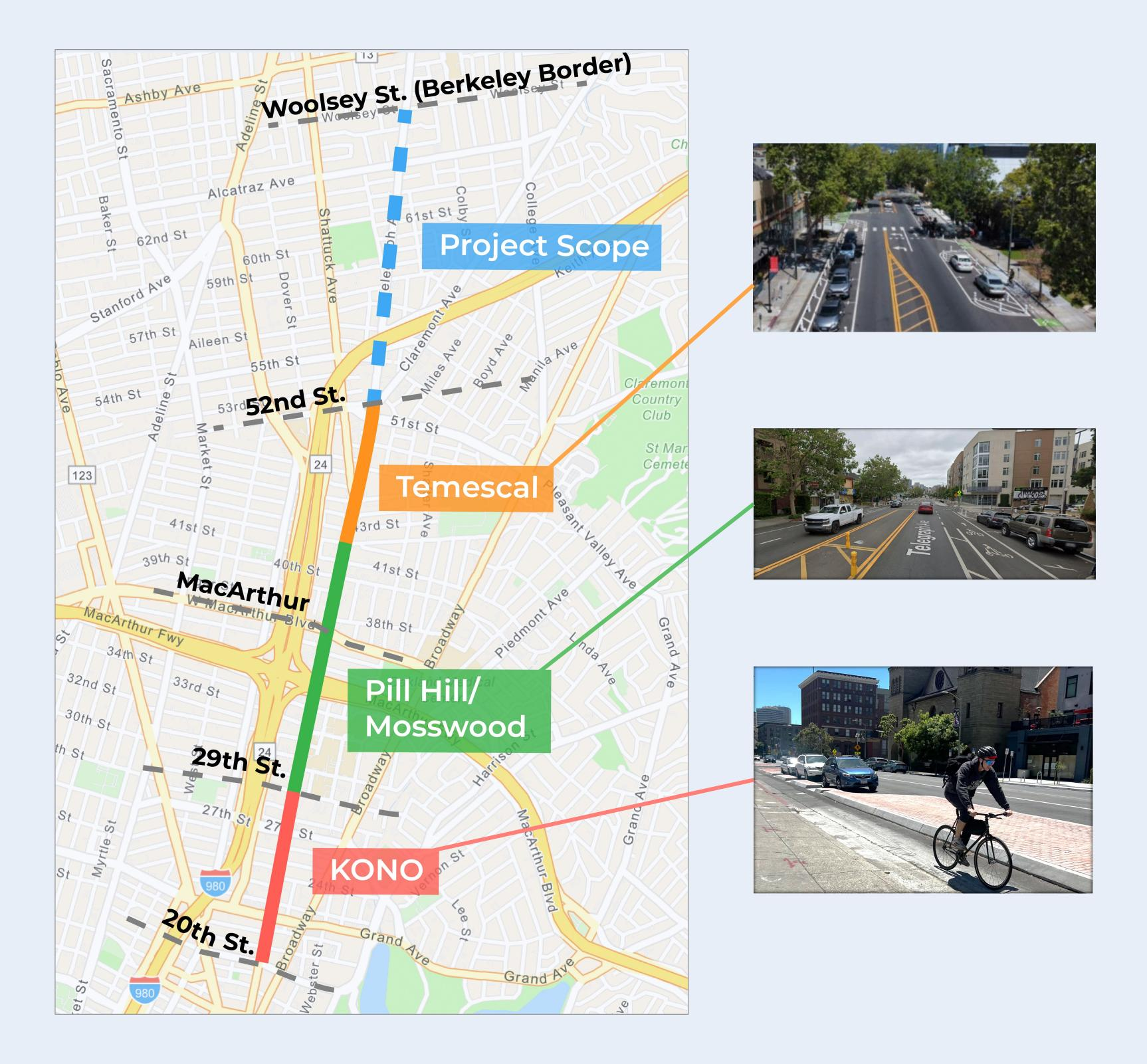


AC Transit's Major Corridors Study recommends **Bus-only** Lanes on Telegraph

telegraph@oaklandca.gov

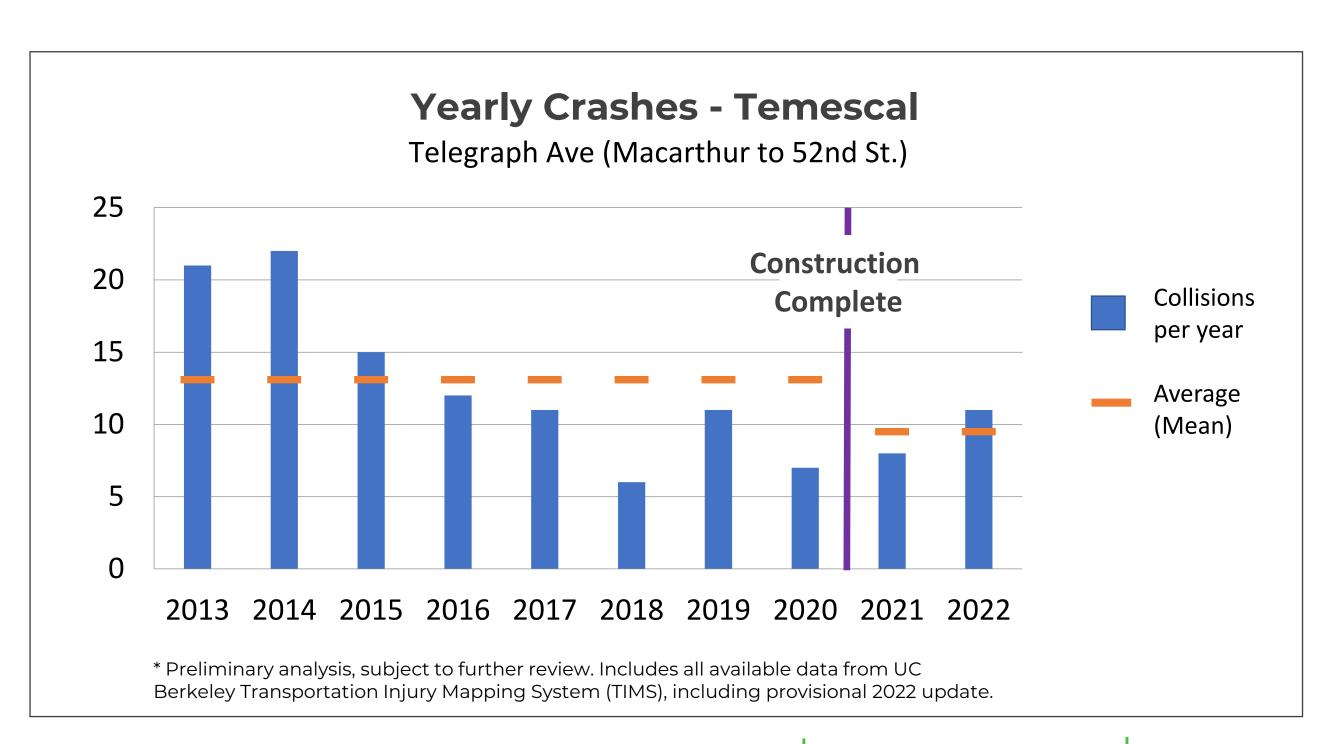


PAST TELEGRAPH PROJECTS



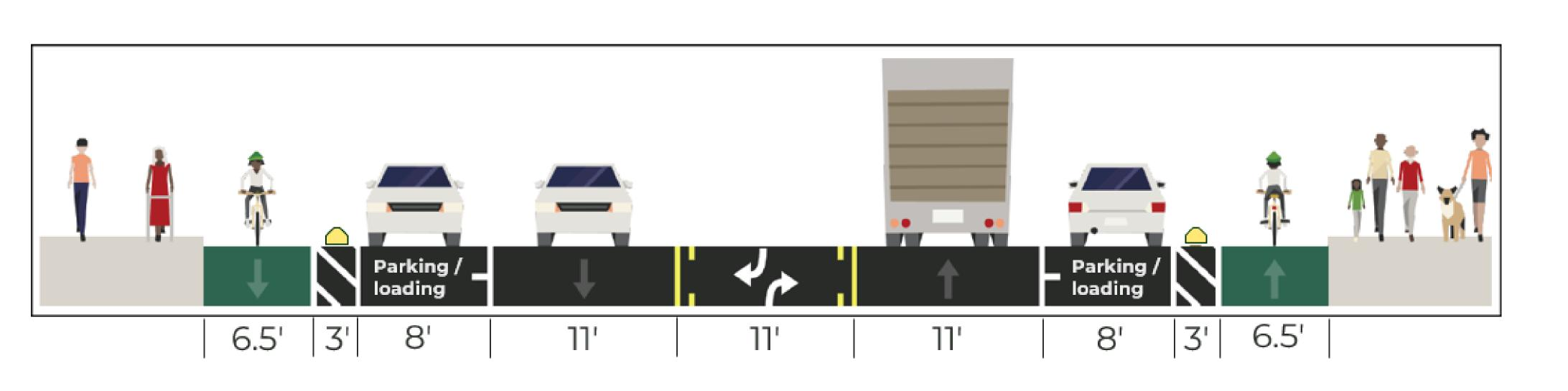
- Calmed traffic by reducing # of travel lanes (aka Road Diet)
- Separated bike lane from traffic, or added buffer
- Built bus boarding islands (reduces bus delay due to in-lane stops)
- Enhanced pedestrian safety

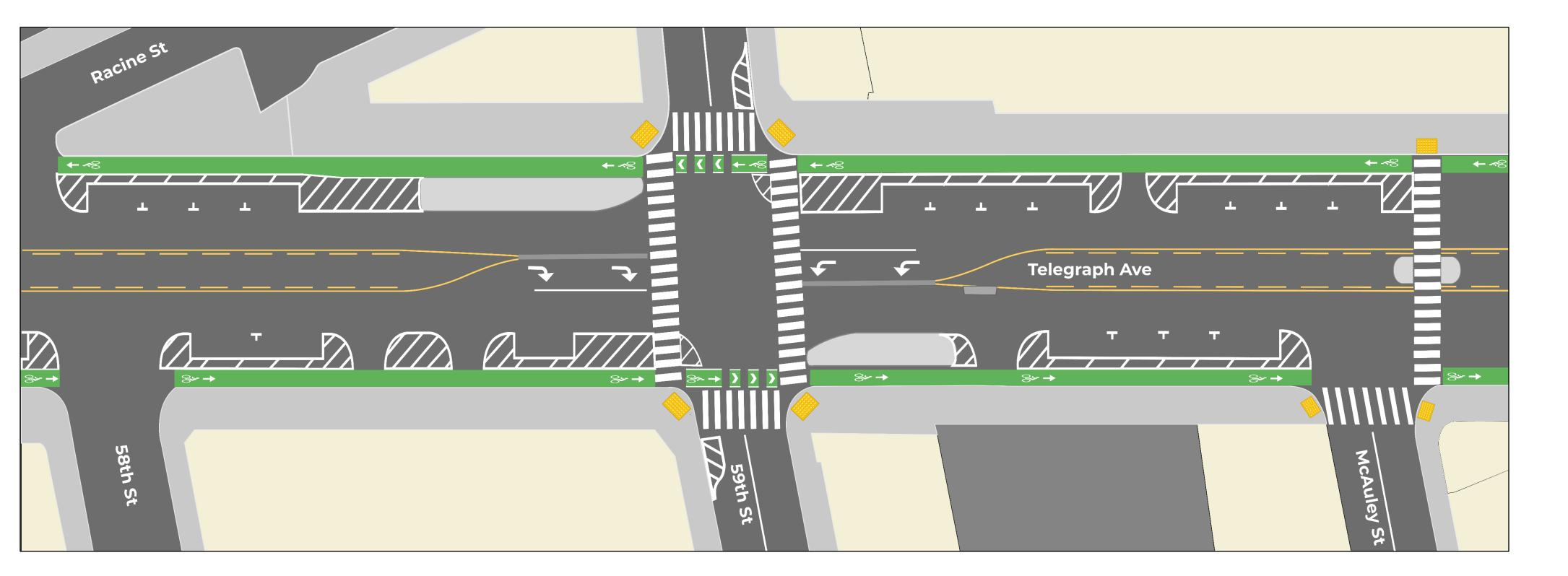
Traffic Crashes Before and After Temescal Project





Proposal 1: Lane Reduction & Separated Bike Lanes





Features

Project will use a material more durable than posts to separate bicyclists from vehicles (final materials TBD)

telegraph@oaklandca.gov https://www.oaklandca.gov/projects/upper-telegraph

> One travel lane each way, with center turn lane

> Wide separated bike lane (6.5 ft)

> Parking and loading on both sides

Bus boarding islands

Design Considerations

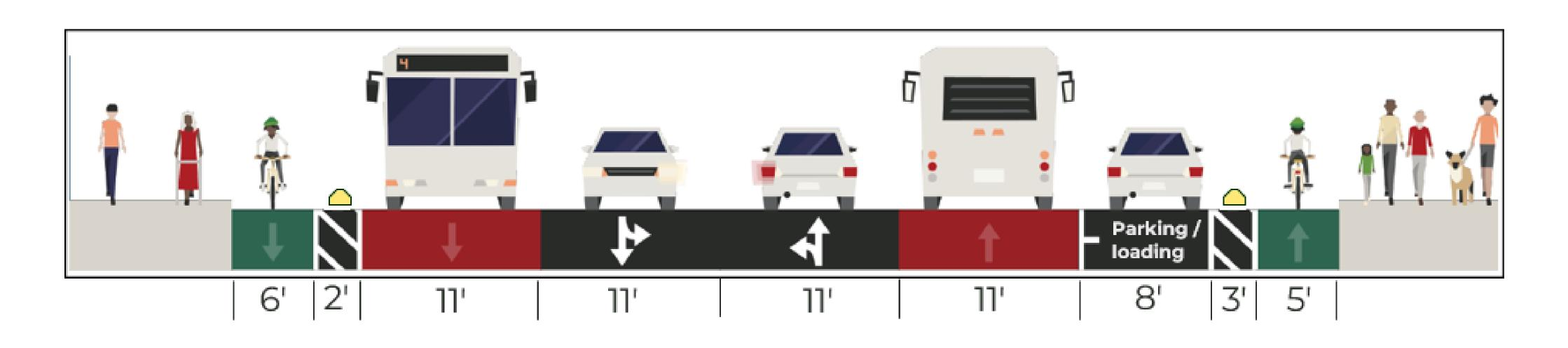
Removal of 25% - 30% of parking (to increase visibility between drivers, people walking, and people biking)

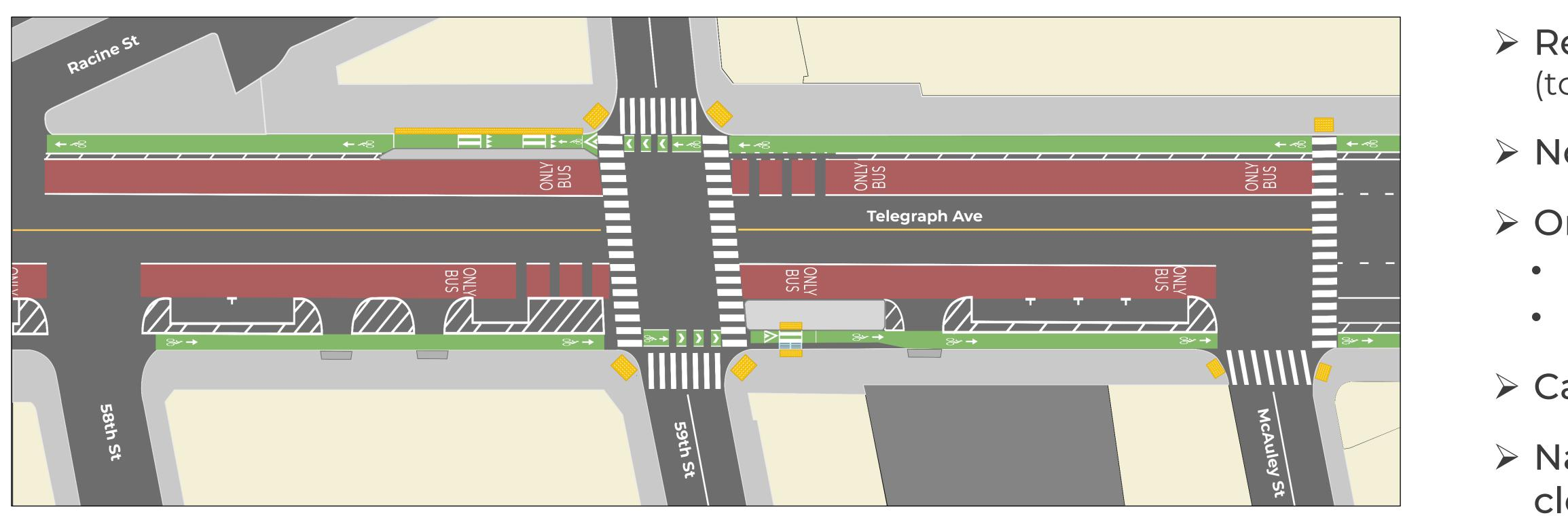
Buses share single lane with all vehicles





Proposal 2: Bus-Only Lanes & Separated Bike Lanes





Features

Design Considerations

telegraph@oaklandca.gov https://www.oaklandca.gov/projects/upper-telegraph

> One travel lane + One bus-only lane each way

> Separated bike lane (5-6 ft wide)

Parking/loading on one side

> Full bus boarding islands on one side

Removal of 60% - 65% of parking (to fit bus lane + increase visibility)

> No center-turning lane

 \succ On side with no parking: • Bus stop shared with bike lane Bike lane separation drops

> Can't fit pedestrian refuge islands

> Narrow bike lanes put bicyclists closer to opening car doors



SPECIAL CONSIDERATIONS

The design of several areas will require further study, due to the considerations below. All locations will include separated bike lanes.

- Woolsey to Alcatraz
- High vehicle volumes
- High parking demand



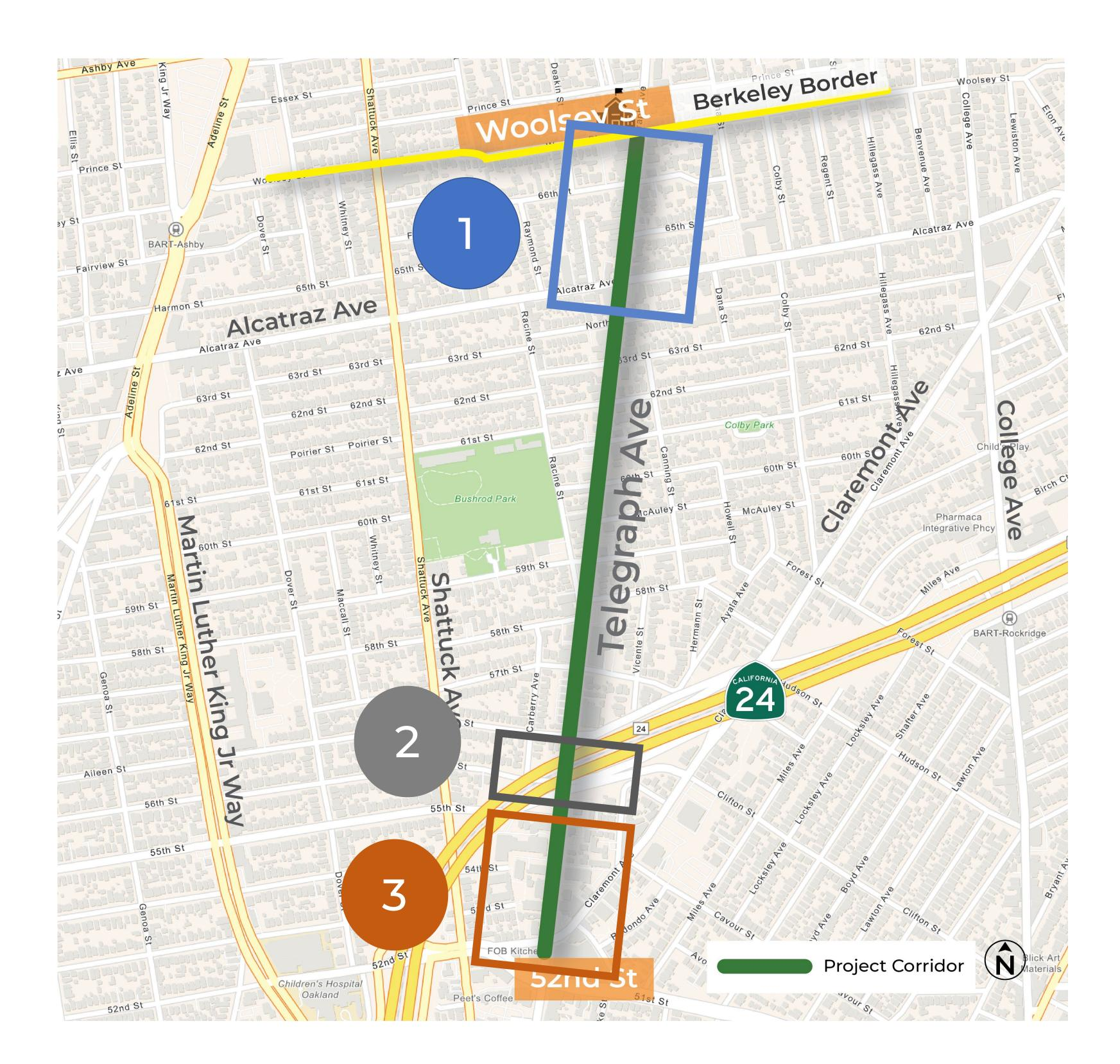
Aileen to 55th

Area under Highway 24 is Caltrans' jurisdiction. All changes are subject to Caltrans' guidelines and approval.



55th to 52nd

High vehicle volumes

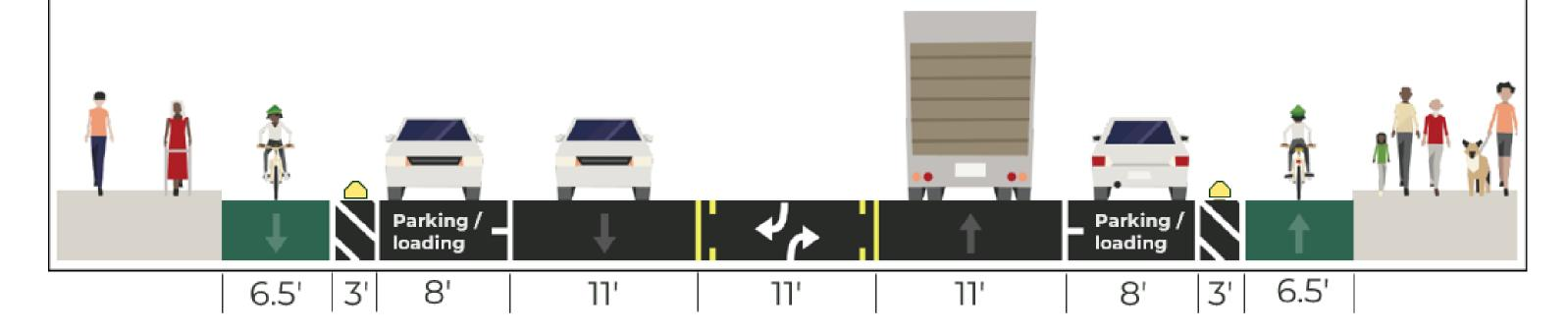


telegraph@oaklandca.gov https://www.oaklandca.gov/projects/upper-telegraph

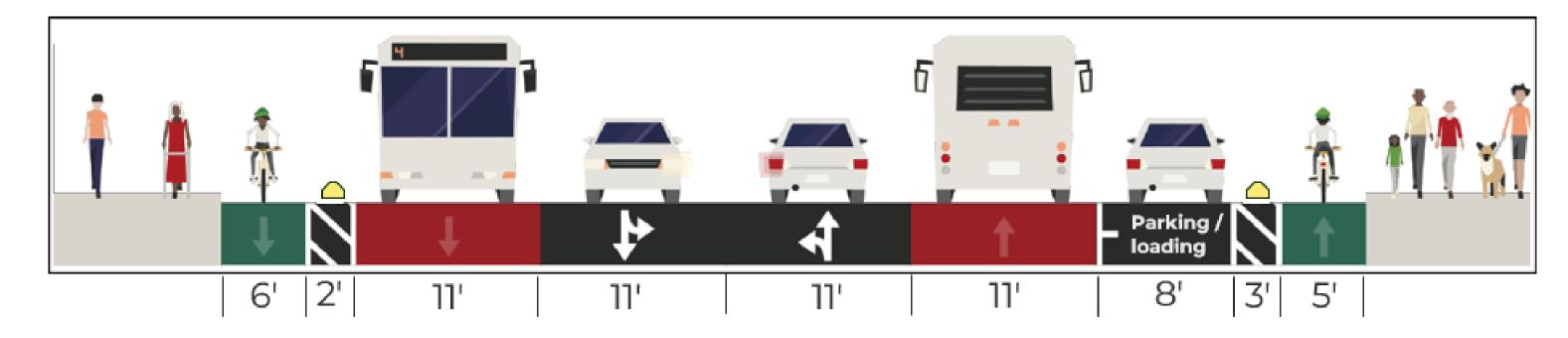


Which Do You Prefer?

Proposal 1: Lane Reduction & Separated Bike Lanes



Proposal 2: **Bus-Only Lanes & Separated Bike Lanes**



telegraph@oaklandca.gov https://www.oaklandca.gov/projects/upper-telegraph



