Proposed General Plan Amendments

Implementation of the Downtown Oakland Specific Plan (DOSP) will require amendments to the Land Use and Transportation Element (LUTE) and the Estuary Policy Plan (EPP) of the Oakland General Plan to ensure that broad City policy and specific development standards are consistent with the DOSP. These amendments will be adopted concurrently with the DOSP. Upon adoption, the objectives and policies contained in the DOSP will supersede goals and policies in the General Plan with respect to the Plan Area. In situations where policies or standards relating to a particular subject are not provided in the DOSP, the existing policies and standards of the City's General Plan and Planning Code will continue to apply. When future development proposals are brought before the City, staff and decision-makers will use the DOSP as guide for project review.

I. Land Use and Transportation Element (LUTE)

A. Text Amendments

The following are proposed text changes to the General Plan LUTE. Additions to the Plan are <u>underlined</u>; deletions are in <u>strikeout</u>.

Chapter 2: Policy Framework Downtown Showcase

Page 67

Policy D1.2 Identify District Districts.

The downtown should be viewed as the compilation of a series of distinct districts, including but not limited to Koreatown/Northgate (KONO), the Art + Garage District, City Center, Uptown, West of San Pablo Chinatown, Old Oakland, the Broadway Corridor, the Black Arts Movement and Business District (BAMBD) Gateway, Kaiser Center, Lake Merritt Office District, Gold Coast, the Channel Lake Merritt Park/Laney College area south of Lake Merritt, and the Jack London Waterfront. A distinct identity for these downtown districts should be supported and enhanced.

Page 68

Policy D1.10 Planning for the Jack London District.

Pedestrian-oriented entertainment, live-work enterprise, <u>compatible light industry</u>, moderate-scale retail outlets and offices, <u>and intense</u>, <u>mixed-use development</u> should be encouraged in the Jack London Waterfront area.

Page 71

Policy D8.1 Locating Office Development.

New large scale office development should be primarily located along the Broadway corridor south of Grand Avenue, with concentrations at prioritized near the 12th Street and 19th Street BART stations and existing office concentrations in the near City Center and the Lake Merritt office districts. The height of office development should respect the Lake Merritt edge. Small scale offices should be allowed throughout the downtown, including in the downtown neighborhoods, when The scale of office buildings throughout the downtown should be compatible with the character of surrounding development.

Page 72

Objective D10

Ensure enough housing is built and maintained to meet the diverse needs of current and future downtown residents. Maximize housing opportunities in the downtown to create a better sense of community.

Policy D10.4 1 Providing Housing for a Range of Needs.

Housing in the downtown should not be geared toward anyone housing market, but rather should be promoted for a range of incomes, ownership options, household types, household sizes, <u>disability requirements</u> and <u>other</u> needs.

Policy D10.2 Preserving Housing. Programs to strengthen protections for the rental housing stock and encourage home ownership in the downtown should be developed and implemented.

Policy D10.2 Supporting Affordable Homeownership.

<u>Implement programs supporting the ability of low- and moderate-income residents to purchase a home, including through cooperative partnerships.</u>

Policy D10.3 Acquiring and Converting Unrestricted Housing.

Implement programs to support the acquisition of unrestricted housing and hotels/motels in the downtown area and conversionting it to deed-restricted affordable housing.

Policy D10.4 Preserving and Rehabilitating Rental Housing.

Continue to implement programs to deepen the affordability and extend the useful life of existing affordable rental housing in the downtown area.

Policy D10.15 Encouraging Housing to Promote a 24-Hour Community.

<u>New h</u>Housing <u>production</u> in the downtown <u>serving all income levels</u> should be encouraged as a foundation of equitable opportunity and a vital component of a 24-hour community presence.

Policy D10.26 Locating Housing.

Housing <u>of all types</u> in the downtown should be encouraged in identifiable districts, within walking distance of the 12th Street, 19th Street, City Center, and Lake Merritt BART stations to encourage transit <u>use, and in other locations all areas</u> where compatible with surrounding uses.

Policy D10.47 Framework for Housing Densities.

Downtown residential areas should generally be within the Urban Density Residential and Central Business Districts 1, 2 and 3 density ranges where not otherwise specified. The height and, bulk and design should reflect existing and desired district character, the overall city skyline, and the existence of historic structures or areas.

Policy D10.58 Designing Housing.

Housing in the downtown should be safe and attractive, of high-quality design, and respect the downtown's distinct neighborhoods and its history.

Policy D10.69 Creating Infill Housing.

Infill housing that respects surrounding development and the streetscape should be encouraged in the downtown to strengthen or create distinct districts.

Policy D10.7 10 Developing Live-Work Spaces.

Locational and performance criteria should be developed for live-work developments, and including criteria to ensure the commercial character of this housing type is retained for the life of the development to ensure preservation of this use.

Policy D10.911. Providing for At-Risk Residents.

Housing in the downtown should include options for the homeless unhoused and other at-risk residents, including shelters and temporary housing services.

Page 73

Policy D11.2 Locating Mixed-Use Development.

Mixed use development should be allowed in <u>all areas of the downtown</u> commercial areas, where the residential component is compatible with the desired commercial functions of the area.

Chapter 2: Policy Framework Waterfront

Page 77:

A central component of the waterfront policies is direction for detailed planning along the estuary shore to guide future development and conservation. The "Estuary Policy Plan," a joint effort of the Poart and City of Oakland is the companion General Plan Land Use planning effort that focuses on the waterfront. The Estuary Policy Plan will be completed; the waterfront section of this Element provides overall direction for completion of that plan and any concurrent development and is incorporated into the current General Plan Designations map.

Chapter 3: Policies in Action The Land Use Diagram Land Use Classifications

Page 150:

Community Commercial

Intensity/Density: Except as indicated below, the maximum <u>nonresidential</u> FAR for this classification is 5.0. Maximum residential density is <u>125</u>165 units per gross acre.

- Within the Broadway Valdez District Specific Plan area, the maximum nonresidential FAR for this classification is 8.0. Maximum residential density is 250 units per gross acre.*
- Within the Lake Merritt Station Area Plan area, the maximum nonresidential FAR for this classification is 12.0. Maximum residential density is 250 units per gross acre.**
- Within the Coliseum Area Specific Plan area, the maximum nonresidential FAR for this classification is 8.0. Maximum residential density is 250 units per gross acre.***
- Within the Downtown Oakland Specific Plan area, the maximum nonresidential FAR for this classification is 12.0. Maximum residential density is 300 units per gross acre.
- * Adopted by City Council on June 23, 2014 (Resolution No. 85056 C.M.S.).
- ** Adopted by City Council on December 4, 2014 (Resolution No. 85276 C.M.S.).
- *** Adopted by City Council on March 31, 2015 (Resolution No. 85491 C.M.S.).

Intensity/Density: The maximum nonresidential FAR for this classification is 5.0. Maximum residential density is 125 units per gross acre.

Page 154:

Institutional

Intensity/density: Except as indicated below, the The maximum nonresidential FAR for this classification is 8.0. Maximum residential density is 125 units per gross acre. Appropriate development standards that reflect the nature of the institutional facility and contain appropriate standards to address edge conditions adjacent to residential areas, and the need for expansion space, are all important factors that will be addressed by zoning.

• Within the Downtown Oakland Specific Plan area, the maximum nonresidential FAR for this classification is 12.0. Maximum residential density is 300 units per gross acre.

Page 155:

Special Mixed Use Classifications

These classifications have been specifically developed for areas of the city which that support a complex mix of uses. The Central Business Districts, the Mixed Use Waterfront District, the Waterfront Mixed Use District and the Housing and Business Mix Classifications all reflect the intent of the Policy Framework and anticipate the adoption of further studies and regulations. The Mixed Use Waterfront classifications are within covers the area under study inof was superseded by the City /Port's Estuary Policy Plan, which was, upon completion, will be adopted as a part of the is General Plan Land Use Element in 1999. A new set of classifications specific to the waterfront area will be were developed as part of the Estuary Policy Plan Plan and are described fully in that document. which will correspond the Mixed Use Waterfront classification described below.

Page 155:

Central Business District1 (CBD-1)

Intent: The Central Business District-1 (CBD-1) classification is intended to encourage, support, and enhance the <u>northern end of the</u> downtown area as a <u>high density</u> mixed use urban center of regional importance and a <u>primary</u> hub for business, communications, office, government, <u>high technology</u>, retail, entertainment, and transportation in Northern California.

Desired Character and Uses: The CBD-<u>1</u> classification includes a mix of large scale offices, commercial, urban (highmid-rise) residential, institutional, open space, cultural, educational, arts, entertainment, service, community facilities, and visitor uses.

Intensity/Density: For sites in the CBD-1, the maximum nonresidential FAR is 12.0, 20.0, and the maximum allowable residential density is 250300 units per gross acre. In some areas identified by the Policy Framework, such as the Broadway spine, the highest FAR may be encouraged, while in other areas such as near Lake Merritt and Old Oakland, lower FARs may be appropriate.

Community Business District-2 (CBD-2)

Intent: The Central Business District-2 (CBD-2) classification is intended to encourage, support, and enhance the area surrounding the downtown core area as a high density mixed use urban center. of regional importance and a primary hub for business, communications, office, government, high technology, retail, entertainment, and transportation in Northern California.

<u>Desired Character and Uses:</u> The CBD-2 classification includes a mix of large-scale offices, commercial, urban (mid- and high-rise) residential, institutional, open space, cultural, educational, arts, entertainment, service, community facilities, and visitor uses.

<u>Intensity/Density:</u> For sites in the CBD-2, the maximum nonresidential FAR is 22.0, and the maximum allowable residential density is 300 units per gross acre.

Community Business District-3 (CBD-3)

Intent: The Central Business District-3 (CBD-3) classification is intended to encourage, support, and enhance the core of the downtown area as a high-density mixed use urban center of regional importance and a primary hub for business, communications, office, government, high technology, retail, entertainment, and transportation in Northern California.

<u>Desired Character and Uses:</u> The CBD-3 classification includes a mix of large-scale offices, commercial, urban (high-rise) residential, institutional, open space, cultural, educational, arts, entertainment, service, community facilities, and visitor uses. The CBD-3 character is to be the core of the CBD with the most intensive development within this classification.

Intensity/Density: For sites in the CBD-3, the maximum nonresidential FAR is 30.0, and the maximum allowable density is 400 units per gross acre.

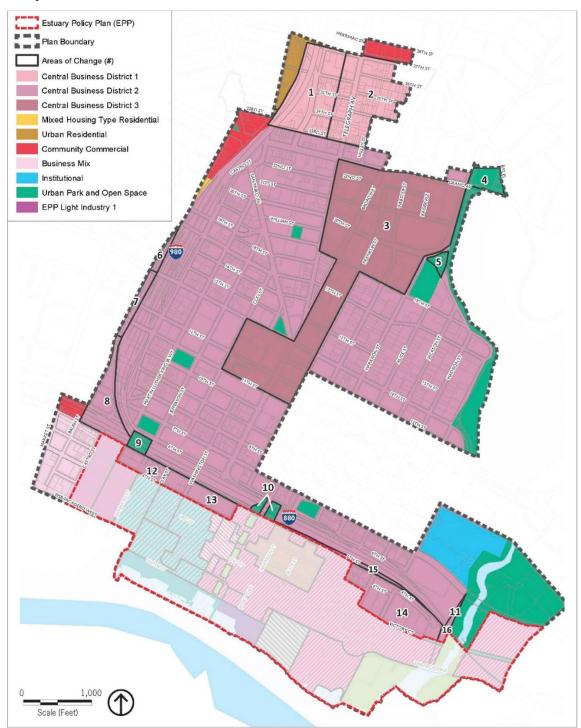
Page 159:

Table 4
Summary of Land Use Classifications

Classification	Primary Uses	Intensity/Density Maximum	
Corridor Mixed Use Classifications			
Urban	Housing, ground-floor	125 165 units/gross acre	
Residential	commercial		
Neighborhood	Retail, housing, services,	125 165 units/gross acre; 4.0 nonresidential FAR	
Center	community facilities		
Commercial			
Community	Retail, health and medical,	125165 units/gross acre; 5.0 nonresidential FAR*	
Commercial	housing services, community		
	facilities		

		*250 units/gross acre,12.0 nonresidential FAR within
		the Lake Merritt Station Area Plan area.
		*250 units/gross acre, 8.0 nonresidential FAR within the
		Broadway Valdez District Specific Plan area.
		*250 units/gross acre, 8.0 nonresidential FAR within the
		Coliseum Area Specific Plan area.
		*300 units/gross acre,12.0 nonresidential FAR within
		the Downtown Oakland Specific Plan area.
Industry, Comm	nerce, and Institutional Classific	
Regional	Retail, recreation, visitor-	125 165 units/gross acre; 4.0 nonresidential FAR*
Commercial	serving uses	*250 units/gross acre, 8.0 nonresidential FAR within the
		Coliseum Area Specific Plan area.
Business Mix	Light Industry, research and	4.0 nonresidential FAR
	development, low-impact	
	manufacturing	
General	Manufacturing, distribution,	2.0 nonresidential FAR
Industry and	transportation	
Transportation		
Institutional	Educational, cultural, medical	125 units/gross acre; 8.0 nonresidential FAR*
	,	*300 units/gross acre, 12.0 nonresidential FAR within
		the Downtown Oakland Specific Plan area.
Special Mixed U	Jse Classifications	
Central	Office, housing, retail,	300 units/gross acre; 20.0 non-residential FAR
Business	services, cultural facilities	
District	·	
Central	Office, housing, retail,	250 units/gross acre; 12.0 nonresidential FAR
Business	services, cultural facilities	
District-1		
Central	Office, housing, retail,	300 units/gross acre; 20.0 nonresidential FAR
Business	services, cultural facilities	
District-2		
Central	Office, housing, retail,	400 units/gross acre; 30.0 nonresidential FAR
Business	services, cultural facilities	
District-3		
Mixed Use	Superseded by the Estuary Policy Plan, adopted June 1999	
Waterfront	, , , , , ,	, , ,
District		
Housing and	Housing and low-impact	30 50 units/gross acre; 3.0 non-residential FAR
Business Mix	businesses	
	Open Space Classifications	1
	- Francisco	

B. Map Amendments



Source: City of Oakland, 2020. PlaceWorks, 2021.

Map Amendments to the City Of Oakland General Plan, Land Use & Transportation Element (LUTE)

DOSP General Plan Amendments Key (outside Estuary Policy Plan)

ID	Existing Designation	Proposed Designation
1	Urban Residential	Central Business District 1
2	Community Commercial	Central Business District 1
3	Central Business District (CBD)	Central Business District 3
4	Urban Residential	Urban Park and Open Space
5	Central Business District (CBD)	Urban Park and Open Space
6	Mixed Housing Type Residential	Central Business District 2
7	Urban Residential	Central Business District 2
8	Community Commercial	Central Business District 2
9	Central Business District (CBD)	Urban Park and Open Space
10	Central Business District (CBD)	Urban Park and Open Space
11	Urban Park and Open Space	Central Business District 2
12	EPP Off-Price Retail	Central Business District 2
13	EPP Retail Dining Entertainment District 2	Central Business District 2
14	Mixed-Use District	Central Business District 2
15	Unclassified	Central Business District 2
16	EPP Parks	Central Business District 2

II. Estuary Policy Plan Amendments

A. Text Amendments

deletions are in strikeout.
Introduction
Plan Organization
Page 8:
Section III of the plan recommends policies for each of the three districts within the Estuary planning area As shown in Figure I-3, these districts include:
□ 'Jack London District,' extending from <u>Brush Adeline</u> Street to Oak Street;
□ 'Oak-to-Ninth Avenue District', from Oak Street to the Ninth Avenue Marine Terminal; and
□'San Antonio/Fruitvale District', from 9 th Avenue to 66th Avenue.
Chapter II. Objectives
Land Use
Land Use Objectives
Page 29:
Objectives for land use recognize the Estuary as an attractive location for development opportunities and intensification of a variety of activities. They are based on and reinforced by the objectives in the General Plan Elements addressing Land Use & Transportation (1998), Open Space, Conservation & Recreation (OSCAR; 1996), Historic Preservation (1994) and Housing (1992); as well as the Downtown Oakland Specific Plan (DOSP) (2021).
Section III: District Recommendations
Jack London District
Land Use
Page 53:

The Jack London District encompasses approximately 225 165 acres of land situated between Adeline Brush Street on the west and Oak Street on the east. Properties within the district are predominantly in private ownership, but also include some large public land holdings (Figure III-1).

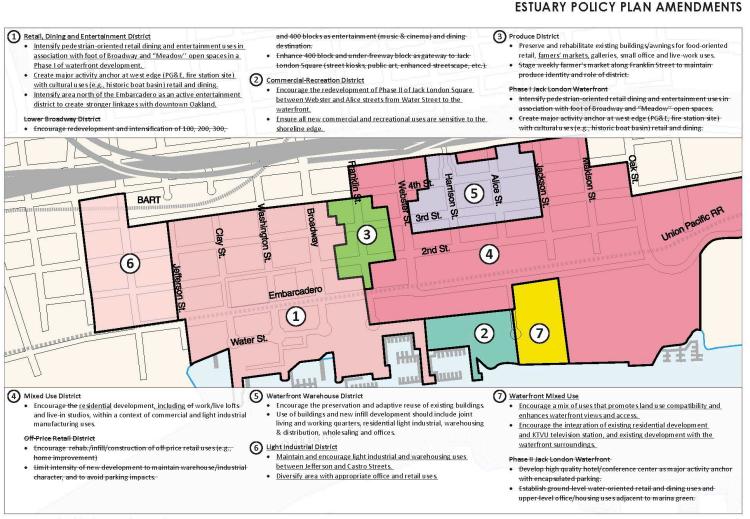
Page 56:

To the east of Broadway, new residential development that is compatible with the existing industrial use and character of the area should be encouraged. A residential population in this area can infuse new vitality into the district as a whole. West of Broadway to Jefferson Street, a mix of residential the trend toward off-price retretail, dining and entertainment uses, and compatible light industrial and artisan production businesses should be continued and encouraged. West of Jefferson Street (except for the block between 4th, 5th, Jefferson and MLK), light industrial activities should be maintained, including warehousing and distribution uses.

The entire Jack London District is within the boundary of the Downtown Oakland Specific Plan (DOSP). The DOSP provides additional guidance for properties in this District, including development strategies, policies, and standards, and a land use designation map.

Page 57:

This page is mistakenly numbered as page 58 in the adopted EPP. It is hereby renumbered as page 57. The map on this page is replaced with the map below:



Source: City of Oakland, 2020. PlaceWorks, 2021.

Amendments to Estuary Policy Plan,

Figure III-3: Central Jack London District Illustrative Development Strategy

Page 58:

For ease of discussion, the Jack London District has been subdivided into <u>87</u> subdistricts, <u>which are shown</u> on the <u>Central Jack London District Illustrative Development Strategy</u> map on page 57. Land use policies for each are presented as follows:

Retail, Dining, & Entertainment District

Policy JL-1: Reinforce retail, dining and entertainment uses along the <u>Jack London Square</u> waterfront between Clay and Webster Streets, and extend these uses <u>north to 5th Street</u> along <u>Bb</u>roadway <u>and Washington</u> to create a regional entertainment destination.

The Jack London Square has been established as a significant regional destination for retail, dining and entertainment. The Estuary Policy Plan recommends that existing pattern of uses be expanded and intensified within the Phase I portion of Jack London Square (i.e., between Clay and Webster Streets), and that the district to be expanded northward between Jefferson and Franklin Streets to 5th Street (excluding areas of the Produce District west of Franklin) along the Lower Broadway corridor between the Embarcadero and Fifth Street.

Page 59

Commercial-Recreation District

Policy JL-2: Encourage the redevelopment of Phase II of Jack London Square between Webster and Alice streets from Water Street to the waterfront.

This and adjacent sites currently used for parking are ite is the onlya viable opportunityies to develop additional commercial and recreational uses, and add to the luster of Jack London Square as an area that facilitates the development of entertainment venues. However, development of these sites here requires extraordinary sensitivity to the waterfront location, the shoreline edge, and to surrounding activities. Specific policy direction is provided:

Page 60

Off-Price Retail District

Policy JI-3: Encourage the Expansion of Off-Price Retail Establishments West of Broadway.

Currently, in the area west of Washington Street to MLK Boulevard, there is an eclectic mix of uses that includes offices, studios, re-tail, warehouse and light industrial uses. These businesses tend to fit well in

this environment, which bridges the more intense regional entertainment and dining attractions at the water's edge and the heavier industrial and ser vice commercial uses inland and to the west.

Opportunities exist to expand and strengthen this unique district with additional retail space within rehabilitated warehouse buildings and/or new construction. Therefore, the lower intensity nature of the district should be main-tained, and some of the convenient surface parking that exists should be retained.

However, additional structured parking will also be required to serve the area and Jack Lon-don Square in the longer term. Consideration should be given to a future garage within the general vicinity of Cost Plus. The Off-Price Retail District should also be included within a larger parking district to ensure reciprocal parking arrangements. (See Policy JL 16)

Page 61

Produce District

Policy JL-<u>3</u>4: Preserve the historic character of the produce district, and encourage activities that create a viable urban mixed-use district.

Page 62

Mixed Use District

Policy JL-<u>45</u>: In areas <u>from Franklin Street to the Lake Merritt Channel, outside</u> the existing boundaries of the historic district (API) <u>and the Produce District</u> and east to the Lake Merritt channel, encourage the development of a mix of uses, including housing, within a context of commercial, light industrial/manufacturing uses, <u>and urban open spaces</u> and ancillary parking.

- Active, publicly oriented ground-level uses with windows and doors oriented toward the street, and build-to lines along streets are encouraged.
- A "greenway" composed of small, urban parks along Webster Street from Interstate 880 to the waterfront is encouraged to the improve pedestrian experience from the Downtown to Jack London (see Policy JL-13.4).
- Redevelopment of the Victory Court area is encouraged to address its unique proximity to the waterfront, position connecting Brooklyn Basin with the downtown, and location in an expected sea level rise inundation area.
- Outside of the Victory Court area, uUse of industrial materials (e.g. corrugated metal, glass, steel) should be encouraged.

Waterfront Warehouse District

Policy JL-<u>56</u>: Encourage the preservation and adaptive reuse of existing buildings in a new waterfront warehouse district. <u>Uuse</u> of buildings and new infill development should include joint living and working quarters, residential, light industrial, warehousing & distribution, wholesaling, offices and other uses which preserve and respect the district's unique character.

Page 64:

Light Industrial District

Policy JL-<u>67</u>: Maintain light industrial and warehousing uses west of Martin Luther king, Jr. Boulevard between Jefferson and Brush Streets.

The Estuary Policy Plan recommends maintaining light industrial activities, including warehousing and distribution uses, between Jefferson and Brush Streets (except for the block between 4th, 5th, Jefferson and MLK), west of Martin Luther King, Jr. Boulevard where a concentration of industrial activities exist. Office and retail uses should be encouraged within this area as well, to promote economic diversity. These uses should be carefully screened to ensure that they are compatible with existing industrial activities and with the adjacent West Oakland neighborhood north of the I-880 freeway.

Light industrial <u>and commercial artisan production</u> uses should also be considered within other portions of the Jack London District, including the Off-Price Retail District and the Produce District.

Waterfront Mixed Use District

Policy JL-<u>78</u>: Encourage thea mix of uses east of Alice <u>S</u>street to promote land use compatibility, while maintaining and enhancing waterfront views and access.

Along the waterfront East of Alice Street are two large residential developments (Portobello condominiums and the Landing at Jack London Square apartmentsplanned complex on the Port's 9 acre 'Site B'), separated by the KTVU television station. Given the differentiation of land uses, and the large-scale, self-contained nature of each, development continuity is lacking. They should be better integrated with each other, with the surrounding area, and with the waterfront. These developments can be enhanced through a continuation of Water Street to the east as a pedestrian corridor, along with exterior site treatments which use common features (such as lighting and street furniture), coordinated landscaping and architecture, and other amenities. It is particularly important that Water Street and the waterfront promenade be a unifying feature which ties together the disparate developments and maintains continuity of waterfront access. At the same time, site enhancements should strive to strengthen connections between the waterfront and inland areas. In addition, the boundaries of these sites with the adjacent Jack London Square Phase II projects (See Policy JL-2) and Estuary Park (See Policy OAK-2.1) should be carefully considered as projects develop, to enhance compatibility.

Page 83:

Oak- to- Ninth Avenue District

The "Oak-to-Ninth Avenue" District of the Estuary planning area is situated south of I-880, east of Oak Street, and west of Embarcadero Cove. Encompassing approximately 120 acres, the district includes two distinct sub-areas separated by the Embarcadero and the main line rail corridor. They are the properties between Fifth and Ninth Avenues, projecting into the Estuary south of the Embarcadero. The district includes Estuary Park, the landside areas between Oak Street and Lake Merritt Channel, and the Ninth Avenue Terminal.

The portion of the Oak-to-Ninth Avenue District bounded by Oak Street to the west, 5th Avenue to the east, the Estuary to the south and I-880 to the north is within the boundary of the *Downtown Oakland Specific Plan* (DOSP). The DOSP provides additional guidance for properties in this portion of the Oak-to-Ninth Avenue District, including development strategies, policies, and standards, and a land use designation map.

Page 84

With ambitious plans to change land use, this area of the shoreline could be converted into a large-scale network of <u>mixed uses and open spaces and economic development</u> that extend for over 60 acres from Estuary Park to Ninth Avenue. The assemblage of parkland would create <u>a the major open space resource</u> in Oakland and, at the same time, establish a recreation asset of regional significance. In areas adjacent to the open spaces, additional development of hotels, cultural activities; <u>a high-density, high-intensity mix of waterfront-enhancing residential and commercial development extending from Central Jack London; downtown-style development extending from Central Jack London and other attractions that take advantage of the unique setting, could help to energize the entire district.</u>

Lake Merritt Channel

Land Use

Page 92

Public space is planned to be one of the primary new uses within the Oak-to-Ninth District, occupying all much of the land along the shoreline and extending inland at Lake Merritt Channel, Clinton Basin, and a new 'Crescent Park'. (See Policy OAK-2.4). Recreational use of the shoreline will be the most significant agent of change within the district. It will create a series of extraordinary amenities and recreational resources for the community, as well as an attractive setting for new and existing development.

Mixed Use Development

OAK-4.5: North of the Embarcadero, encourage a higher-density mixed-use district while maintaining viable industrial uses.

In the more traditional warehouse and industrial area north of the Embarcadero between the Lake Merritt Channel and Oak Street, a mixed-use district is encouraged. Emphasis should be placed on maintaining the existing industrial and manufacturing uses, as well as providing for nontraditional higher density housing (including work/live and artist studios). This area is essentially an extension of a larger mixed-use district to the west, extending to Webster Street in the Jack London District.

Chapter IV Moving Forward

Steps to Implementing the Estuary Policy Plan

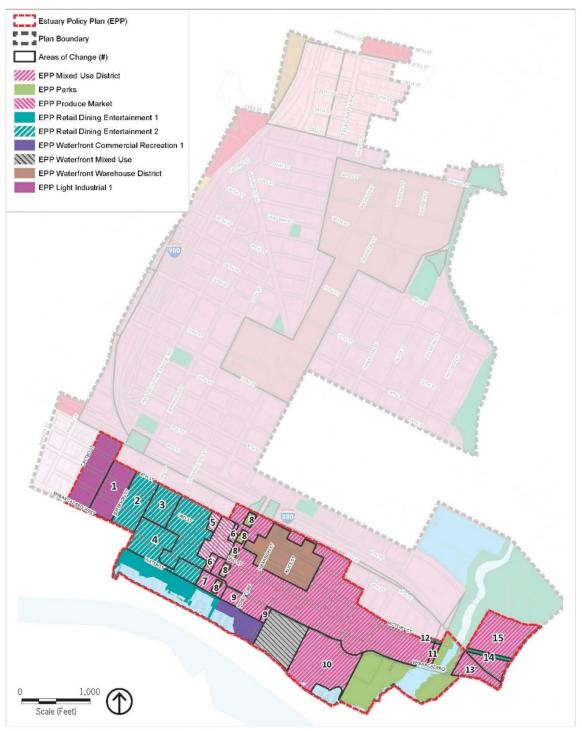
Summary of Estuary Policy Plan Land Use Classifications

Page 132:

LAND USE CLASSIFICATION	INTENT	DESIRED CHARACTER	MAXIMUM INTENSITY
LI-1: Light Industrial	Maintain light industrial and manufacturing uses that provide support to the adjacent maritime area and downtown, but are compatible with the adjacent West Oakland neighborhood.	Future development in this area should be primarily industrial and manufacturing in nature.	Nonresidential FAR of 2.0 per parcel. 30 units per gross acre.
ORD: Off Price Retail	Promote the expansion of off price and home improvement retail stores that can further establish this area a retail destination complementary to the Jack London waterfront and downtown.	Future development in this area should be primarily commercial, with retail, restaurant, other public-oriented active areas.	FAR of 2.0 per parcel. 30 units per gross acre.
RD&E-2: Retail, Dining, Entertainment (Broadway)	Enhance and intensify Lower Broadway as an active pedestrian-oriented entertainment district that can help to create stronger activity and pedestrian linkages with downtown Oakland, Old Oakland, and Chinatown.	Future development in this area should be primarily retail, restaurant, entertainment, hotel, upper level office, cultural, parks, public open space, and any other use that is complementary to active public-oriented ground-level uses.	Nonresidential FAR of 12.07.0 per parcel. Residential density of 125 300 units per gross acre.

PM: Produce Market (Franklin Street b/w 2nd & 4th Streets)	Retain the historic architectural character and integrity of the Produce Market District, and promote uses that maintain the viability, life, and activity of the area.	Future development in this area should be primarily wholesale food, retail, restaurants, office, work/live lofts, cultural, outdoor markets, parks, and public open spaces and light industrial, warehousing, and other uses that are complementary.	Nonresidential FAR of 2.5 1.0 per parcel. Residential density of 4030 units per gross acre.
MUD: Mixed Use District	Encourage the development of nontraditional higher density housing (including work/live, lofts, and artist studios) within a context of commercial and light industrial / manufacturing uses.	Future development in this area should be primarily light industrial, warehousing, wholesale, retail, restaurant, office, residential, work/live, lofts units, parks, and public open spaces with custom and light industrial manufacturing, assembly, and other uses that are compatible with adjacent uses.	Nonresidential FAR of 12.05.0 per parcel. Residential density of 125300 units per gross acre.
WMU: Waterfront Mixed Use (Site B, Lincoln Properties KTVU, Portobello)	Allow for a mixture of uses that complement the waterfront setting, and maintains and enhances views and public access to the waterfront.	Future development in this area should be primarily residential, office, retail, and restaurants, parks, and public open spaces. Water uses also included.	Nonresidential FAR of 82.0 per parcel. Residential density of 40 150 units per gross acre.
Urban Parksand Open Space	Identify, enhance and maintain an urban park, schoolyard and garden system which provides open space for outdoor recreation, psychological and physical well-being, and relief from the urban environment.	Urban parks, schoolyards, cemeteries and other outdoor recreation spaces.	No net loss of open space; facilities may include one caretaker dwelling unit per site.

B. Map Amendments



Source: City of Oakland, 2020. PlaceWorks, 2021.

Map Amendments to the Estuary Policy Plan (EPP) area of the City Of Oakland General Plan, Land Use & Transportation Element (LUTE)

DOSP General Plan Amendments Key (inside Estuary Policy Plan)

ID	Existing Designation	Proposed Designation
1	EPP Off-Price Retail District	EPP Light Industry 1
2	EPP Off-Price Retail District	EPP Retail Dining Entertainment 2
3	EPP Off-Price Retail District	EPP Retail Dining Entertainment 2
4	EPP Retail Dining Entertainment 1	EPP Retail Dining Entertainment 2
5	EPP Retail Dining Entertainment 2	EPP Produce Market
6	EPP Mixed Use District	EPP Produce Market
7	EPP Retail Dining Entertainment 1	EPP Mixed Use District
8	EPP Mixed Use District	EPP Parks
9	EPP Waterfront Commercial Recreation 1	EPP Mixed Use District
10	EPP Waterfront Warehouse Mixed Use	EPP Mixed Use District
11	EPP Parks	EPP Mixed Use District
12	EPP Mixed Use District	EPP Parks
13	EPP Planned Waterfront Development 1	EPP Mixed Use District
14	Community Commercial	Urban Park and Open Space
15	Community Commercial	EPP Mixed Use District