Investing in 14th Street as a community destination for safe strolling, shopping, and biking

## **PROJECT INFORMATION:**

In 2017 the City of Oakland won a \$14 million State grant to provide a once-in-a-generation investment in safety and community-driven aesthetic improvements on 14th Street From Brush Street to Lakeside Drive/ Oak Street.

This grant is focused on improving safety on 14th Street for all roadway users - people visiting Downtown Oakland by car, on foot, by bike, or by bus.

During public outreach meetings in 2019, the City heard concern from the community regarding parking, roadway safety, providing benefits for small businesses, and cultural/aesthetic elements related to the Black Arts Movement Business District (BAMBD).

Now, in 2021, the City of Oakland Department of Transportation (OakDOT) is coming back to the 14th Street community to provide a status update on our progress in meeting the community's requests. Additionally, OakDOT would like to illustrate some additional design features that will allow for more public space for activities, dining, shopping, strolling, or creative expression (See pages 6-7).

Oakland, connecting neighborhoods and civic institutions. How can we use this \$14M grant to welcome more people to Downtown, make them feel safe and connect them to the cultural





#### City of Oakland

## Department of Transportation

Investing in 14th Street as a community destination for safe strolling, shopping, and biking

## **TRAFFIC COLLISIONS**

#### IN THE 5 YEARS SINCE THE CITY BEGAN PLANNING FOR 14TH STREET SAFETY UPGRADES IN 2016:

- » 2 people walking were killed by drivers on 14th Street - both were Asian seniors
- » Vehicle collisions injured 189 people, 38 of them seriously





### WHO IS AT RISK?

- » Older Oaklanders (65+) are more than 2 times as likely to be severely injured while walking
- » Asian pedestrians are **3.5 times more likely** to be killed while walking than other Oaklanders
- » Black pedestrians are **3 times more likely** to be severely injured or killed while walking than other Oaklanders

Source: Citywide crash analysis 2019



#### Cityof Oakland

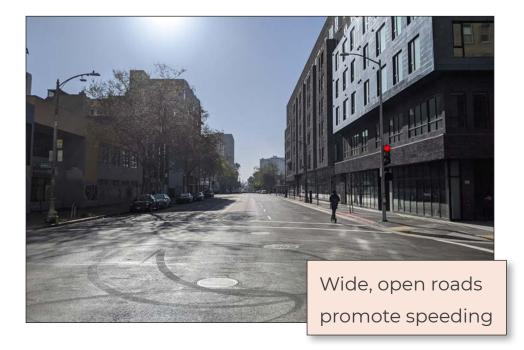
## Department of Transportation

These trends predict that up to 75 more people will be injured (15 of them severely) by the time this project could be constructed in 2023.

Investing in 14th Street as a community destination for safe strolling, shopping, and biking



## SAFETY ISSUES ON 14TH STREET











Contact: Charlie Ream - CReam@oaklandca.gov · Website: https://www.oaklandca.gov/projects/14th-street · Updated: 5/5/21

### City of Oakland

## Department of Transportation



# Wide pedestrian crossings without wheelchair-accessible curb ramps



Sidewalks are narrow and often crowded/clutterered

#### Contact: Charlie Ream - CReam@oaklandca.gov · Website: https://www.oaklandca.gov/projects/14th-street · Updated: 5/5/21

## 14th Street Safety Project

Investing in 14th Street as a community destination for safe strolling, shopping, and biking

## PROPOSED IMPROVEMENTS

This project represents a substantial investment in the 14th Street commercial corridor as a public space, a safe space, and an artistic space in our City. This State grant provides OakDOT with the resources to install the following elements, which would not be possible without this outside funding:

- » New street trees
- » Pedestrian and bus stop lighting
- » String lights connect Downtown and Lake Merritt to Black Arts Movement Business District
- » Shorter pedestrian crossings
- » Expanded sidewalk space
- » Protected bike lanes
- » Additional street parking (+60 in 1 block radius)
- » Slower, calmer traffic flow
- » Upgraded bus boading areas
- » Improved wheelchair access
- » Landscaping and "rain gardens"









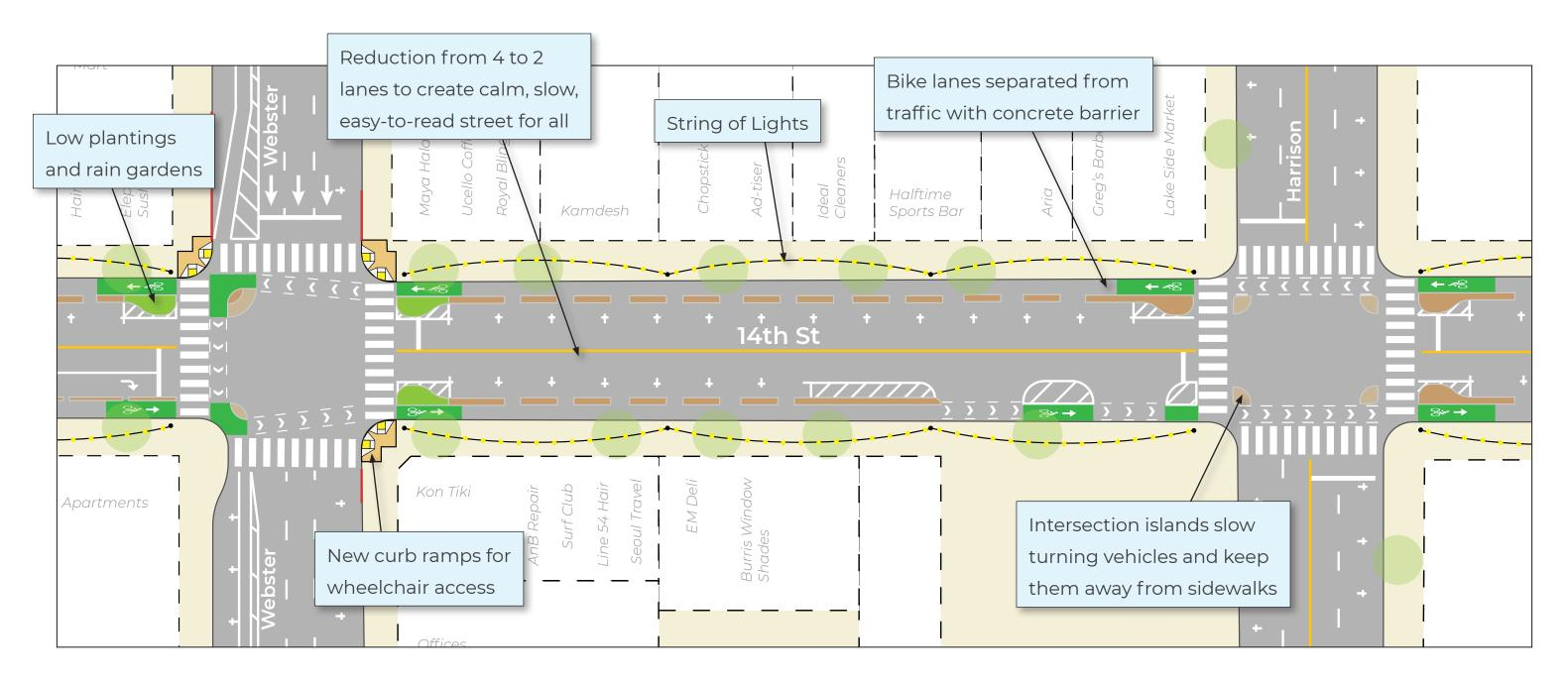
#### Cityof Oakland

### Department of Transportation

Investing in 14th Street as a community destination for safe strolling, shopping, and biking



## CURRENT PROPOSED ROJECT

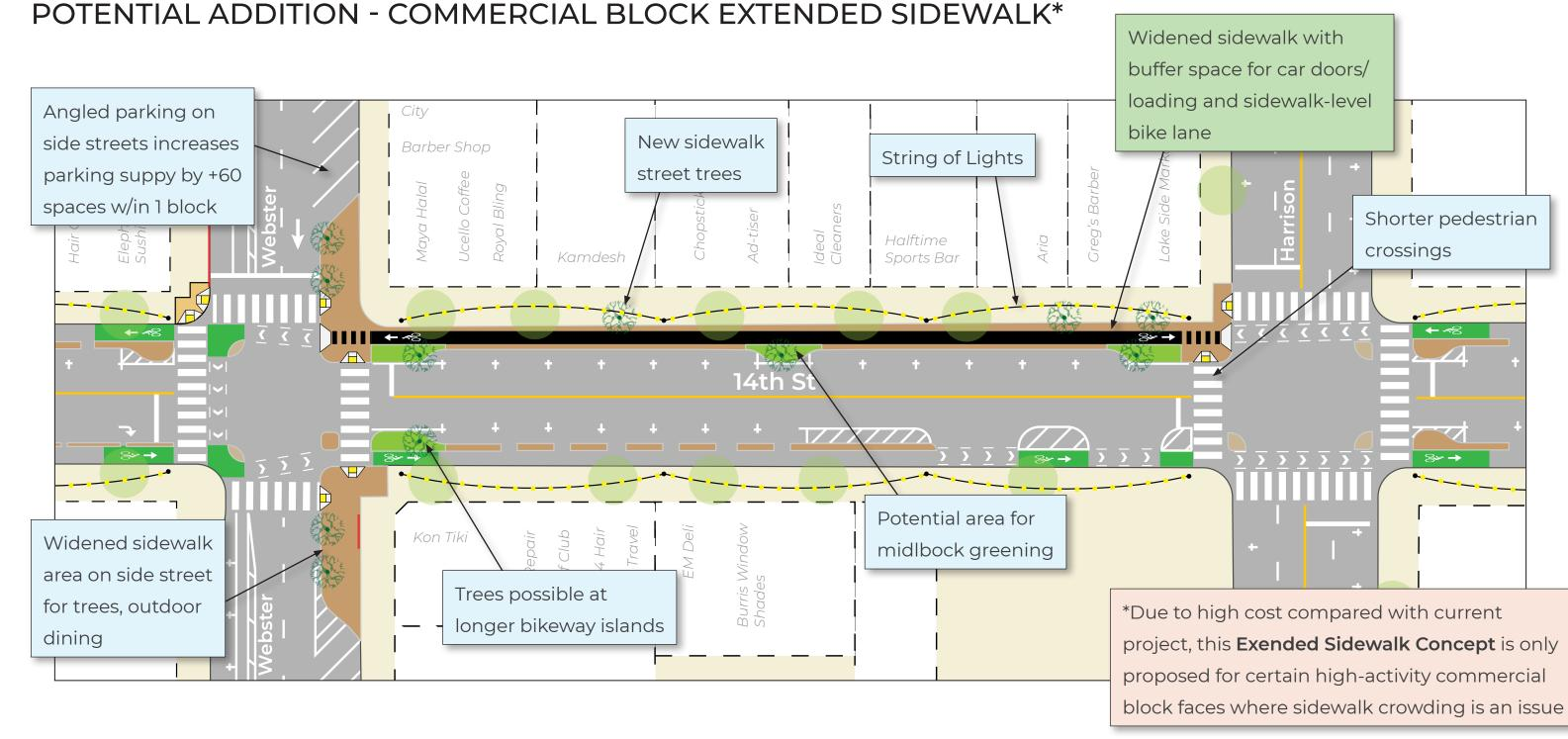


Contact: Charlie Ream - CReam@oaklandca.gov · Website: https://www.oaklandca.gov/projects/14th-street · Updated: 5/5/21

#### City of Oakland

## Department of Transportation

Investing in 14th Street as a community destination for safe strolling, shopping, and biking



Contact: Charlie Ream - CReam@oaklandca.gov · Website: https://www.oaklandca.gov/projects/14th-street · Updated: 5/5/21



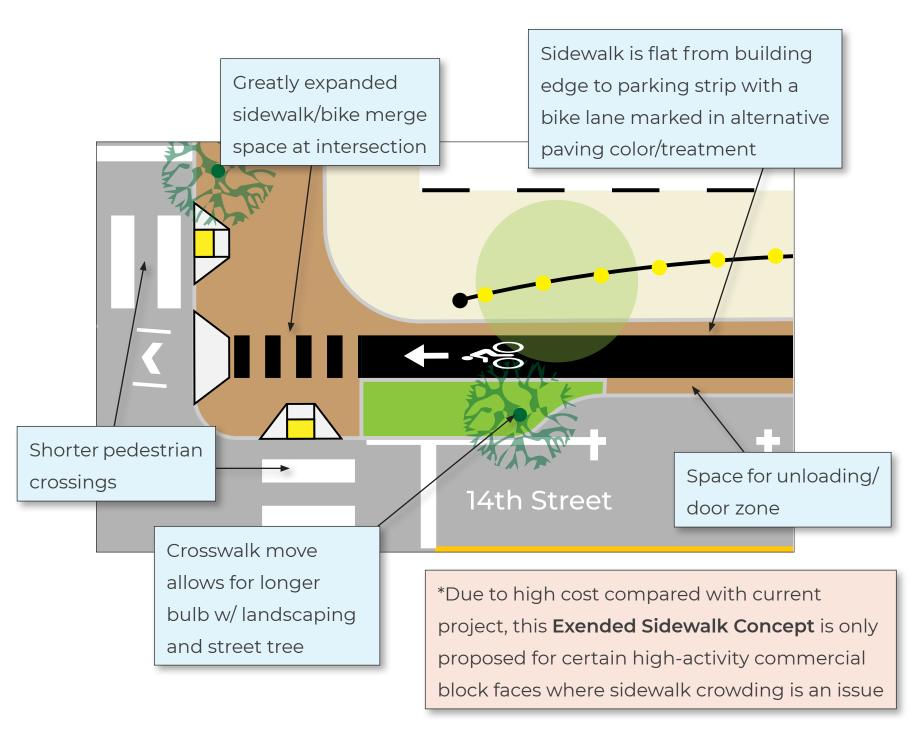
#### Cityof Oakland

## Department of Transportation

Investing in 14th Street as a community destination for safe strolling, shopping, and biking



## EXTENDED SIDEWALK CLOSE-UP



## NEXT STEPS

OakDOT will be working through the Summer and Fall of 2021 to respond to community input on 14th Street. Here's what you can expect:

- bikeway designs as shown here
- conversation

Contact: Charlie Ream - CReam@oaklandca.gov · Website: https://www.oaklandca.gov/projects/14th-street · Updated: 5/5/21

## » Summer 2021 - Engage with stakeholders to confirm and modify sidewalk and » Summer/Fall 2021 - Continue to investigate options for parking enhancements » Summer/Fall 2021 - Go door to door on 14th, send mailers and social media blasts and host small-group meetings to

update stakeholders and continue the

## » Fall 2021 - Report back and follow up

with community with design updates and progress on meeting community requests