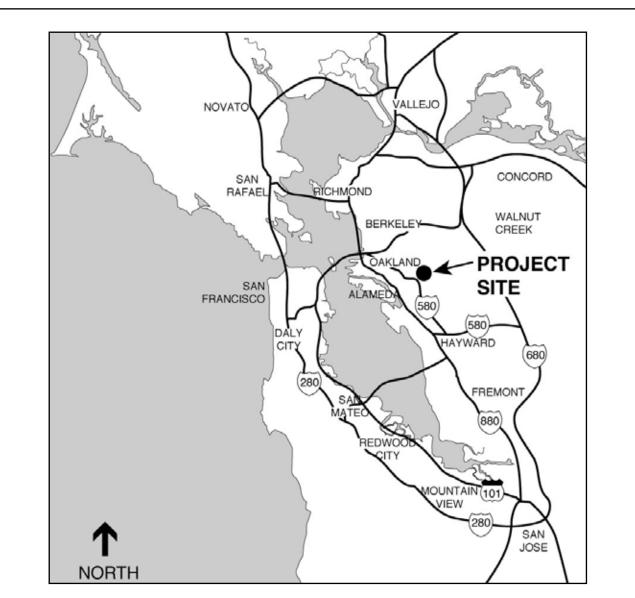
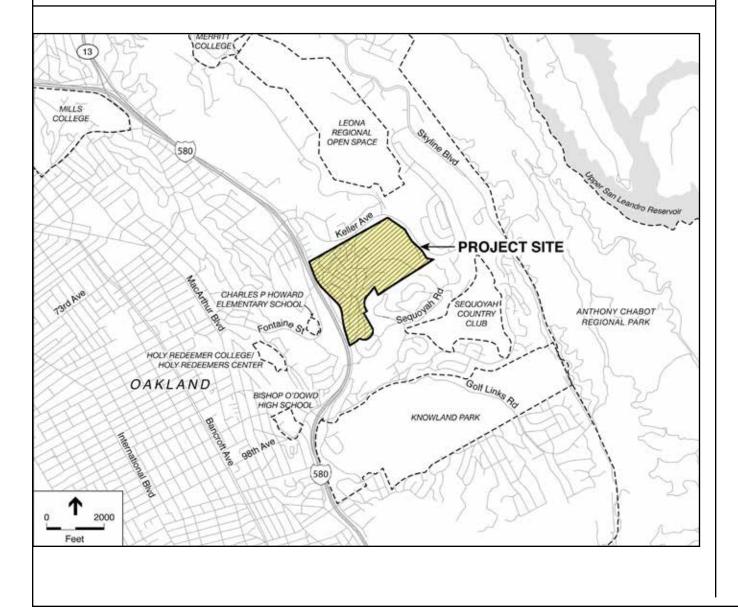
# FINAL DEVELOPMENT PLAN: MASTER DEVELOPER SITE IMPROVEMENTS JULY 5, 2016

## LOCATION MAP



## VICINITY MAP



## PROJECT INFORMATION

### CONTENT OF THIS FINAL DEVELOPMENT PLAN

This Final Development Plan (FDP) depicts the Master Developer installed improvements for the Oak Knoll Project. This FDP provides final schematic designs for site-wide grading and retaining walls, installation of backbone streets and major utilities (water, sewer, and storm drainage), entry monuments, design of streets and parks (including landscape planting, street lighting, street furniture, and play structures), and the Rifle Range Creek restoration. The FDP improvement areas are shown on Sheet G002.

Future home and commercial builders will submit individual FDP's for commercial and residential projects and phase-specific streets and utilities. This FDP encompasses the following project improvements:

#### **Comprehensive Site Grading**

This FDP includes final schematic designs for grading including corrective grading due to soil conditions, creek corridor restoration, creation of building pads, and associated embankments and retaining walls. Detailed site grading information is provided in the attached Vesting Tentative Tract Map (VTTM), No. 8320, dated September 25, 2017. Included in this VTTM which are part of this FDP are:

- Existing Conditions Plan (site survey) Sheets C2.0 C2.5
- Grading Plan Sheets C5.0 C5.5
- Utility Plan Sheets C6.0 C6.5
- Stormwater Treatment Plan Sheet C7.0

#### Streets and Bridge Design

This FDP contains schematic final designs for streets, sidewalks, street lighting, and streetscape planting for the following streets: Creekside Parkway, Creekside Loop, and portions of Uplands Primary and Creekside Village Primary local streets necessary for future home builder access to development parcels. The FDP also provides final schematic design for two bridges planned for the site that will cross Rifle Range Creek. One bridge is vehicular (multi-modal) and the other is pedestrian only.

#### Monumentation and Signage

Traffic control and directional signage will be standard and follow City of Oakland guidelines. Final schematic design for project entry monumentation designs are included for two major and two secondary project entries. Final schematic designs are also provided for three local street monuments.

#### Parks, Open Space and Trails

This FDP contains final schematic design for the four publicallyaccessible parks, open space areas where new trees are planted, the

## HART HOWERTON

trail network, and Rifle Range Creek restoration. This FDP provides park layouts, trail locations, hardscape, park furniture and play equipment, and type and location of landscape materials.

#### OTHER PARTS OF THIS FDP

- Vesting Tentative Tract Map (VTTM) No. 8320 dated September 25, 2017. VTTM to be updated per City of Oakland comments.

#### **OTHER DOCUMENTS REFERENCED IN THIS FDP**

- Oak Knoll Planned Unit Development Permit Application and Preliminary Development Plan (PDP) (September 2017).
- Tree Removal and Preservation Permit Application (submitted January 2016) including the tree survey, removals plan, and tree planting plan.
- Creek Protection Permit Application (submitted March 2016).

#### PUBLIC ART PROGRAM

The public art program will be integrated into the development of the Project through the City's public art program. Designs within this FDP may be modified if they are included in the public art program.

#### **PROJECT INFORMATION FOR THIS FDP**

#### **Project Parcels:**

- 043A-4675-003-21 (OKVA)
- 043A-4675-047-01 (OKVA, Hardenstine Property)
- 048-6870-001 (OKVA)
- 037-3152-008 (City of Oakland)
- 037a-3152-9 (EBMUD)

#### **Project Site Acreage:** 187.9 acres

**General Plan Designation:** Hillside Residential, Community Commercial, Institutional, Urban Open Space and Resource Conservation

**Zoning:** D-OK-1; D-OK-2; D-OK-3; D-OK-4; D-OK-5; D-OK-6

**Open Space:** Open space and park areas (85.2 acres) will be owned and maintained by a City approved and/or established entity such as a Home Owners Association (HOA), Geologic Hazard and Abatement District (GHAD), Community Facilities District (CFD) or similar public or private entity.

## **PROJECT DIRECTORY**

MASTER DEVELOPER AND OWNER Oak Knoll Venture Acquisitions LLC (OKVA) c/o Suncal 2392 Morse Avenue Irvine. CA 92614 (949) 777 4000

MASTER PLANNER AND ARCHITECT Hart Howerton One Union St. 3rd Floor San Francisco, CA 94111 (415) 439 2200 Main (415) 439 2201 Fax Contact: Daniel Bucko dbucko@harthowerton.com

#### LANDSCAPE ARCHITECT

Hart Howerton One Union St. 3rd Floor San Francisco, CA 94111 (415) 439 2200 Main (415) 439 2201 Fax Contact: Shilpa Patil Stoev <u>sstoev@nartnowerton.com</u>

TRANSPORTATION PLANNING Fehr & Peers 1330 Broadway, Suite 833 Oakland, CA 94612 (510) 834 3200 Contact: Sam Tabibnia s.tabibnia@fehrandpeers.com

LAND USE COUNSEL Cox. Castle and Nicholson 50 California Street, Suite 3200 San Francisco, CA 9411 (415) 262 5107 Contact: Annie Mudge amudge@coxcastle.com

**CIVIL ENGINEER BKF Engineers** 300 Frank Ogawa Plaza Oakland, CA 94612 (650) 482 6300 Contact: Jacob Nguyen inguyen@bkf.com

ENVIRONMENTAL COUNSEL WRA. Inc.

2169-G East Francisco Blvd San Rafael, CA 94901 (415) 454 8868 Main (415) 4545 0129 Fax **Contact: Chris Gurney** <u>gurney@wra-ca.com</u>

CLUB KNOLL ARCHITECT Architectural Dimensions 300 Frank HA. Ogawa Plaza, Ste. 37 Oakland, CA 94612 (510) 463 8300 Contact: James Heilbronner jamesh@archdim.com



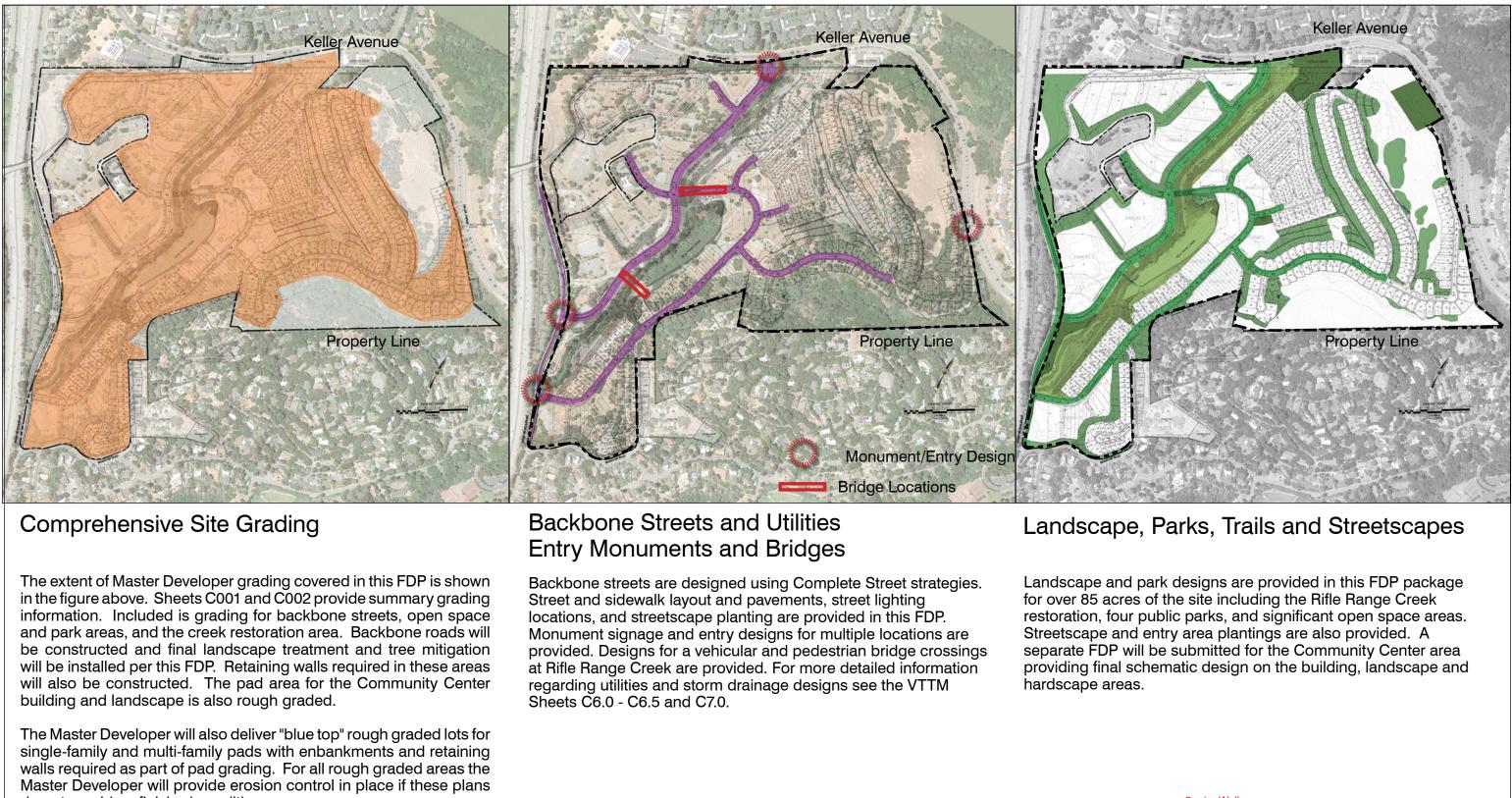


G001	Cover Sheet - Project Information	>
G002	FDP Improvement Areas	>
C001	Site Grading Phases and Quantities	>
C002	Special Grading Conditions: Lot Retaining Walls	8
L001	Streetscape Design Key Plan	>
L002	Creekside Parkway Street Design	>
L003	Creekside Parkway Street Design	>
L004	Creekside Loop Street Design	>
L005	Creekside Loop & Creekside Village Primary Street Design	>
L006	Upland Primary Street Design	>
L007	Creekside Parkway Design Details	>
L008	Creekside Loop Design Details	>
L009	Creekside Village Primary Design Details	>
L010	Upland Primary Design Details	>
L011	Mountain Boulevard Design Details	>
L012	Bridge Designs	>
L013	Creekside Loop Bridge Perspective	>
L014	Pedestrian Bridge Perspective	>
L015	Streetscape Materials	>
L016	Seed Mixes/Sod Mix for Planting Strip	>
L017	Flow-Through/Rain Garden Planter Details	>
L018	Flow Through/Rain Garden Plant Palette	>
L019	Main Entry Design at Mountain Boulevard	>
L020	Main Entry Design at Keller Avenue	>
L021	Secondary Entry Design at Mountain Boulevard	>
L022	Neighborhoood Area Entry Design (Typical)	>
L023	Typical Entry Monument Perspective	>
L024	Entry Monument Planting Palette	>
L025	Parks Key Plan	>
L026	Creekside Entry Park Design	>
L027	Creekside Entry Park Perspective	>
L028	Creekside Entry Park Ground Plane Planting	>
L029	North Creekside Park Design	>
L030	North Creekside Park Perspective	>
L031	North Creekside Park Ground Plane Planting	>
L032	Creekside Village Pocket Park Design	>
L033	Creekside Village Pocket Park Perspective	>
L034	Creekside Village Pocket Ground Plane Planting	>
L035	Oak Knoll Memorial Park Design	>
L036	Park Furnishings and Play Equipment	>
L037	Park Planting Palette: Trees	>
L038	Paths, Trails and Walkway Connectivity	>
L039	Open Space Tree Planting	>
L040	Open Space Tree Planting List	>
L041	Open Space Tree Mitigation Palette	>
L042	Open Space Ground Plane Seed Mix	>
L043	Creek Restoration Planting Plans	>
	-	

SHEET INDEX

**Cover Sheet - Project Information** 

G001 Sept. 22, 2017



do not provide a finished condition.

For more detailed information on grading see the VTTM 50 scale grading plans sheets C5.0 - C.5.5.



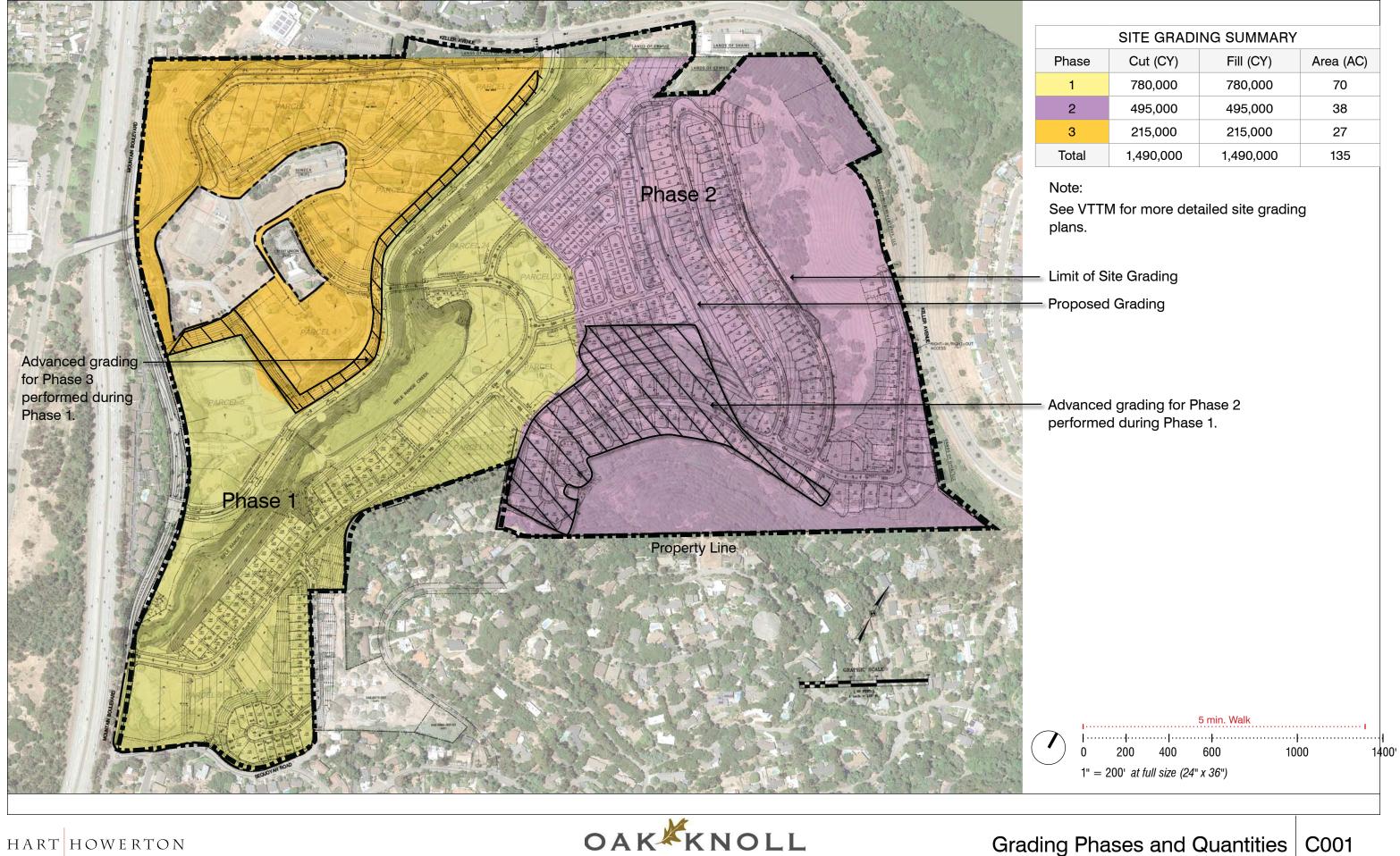
#### HART HOWERTON

© 2016 HART HOWERTON. The designs and concepts shown are the sole property of Hart Howerton. The drawings may not be used except with the expressed written consent of Hart Ho

••••• 400 800 1200 1600 2400' 1'' = 400' at full size (24" x 36")

**FDP** Improvement Areas

G002 Sept. 22, 2017





Sept. 22, 2017

© 2016 HART HOWERTON. The designs and concepts shown are the sole property of Hart Howerton. The drawings may not be used except with the expressed written consent of Hart Howerton







© 2016 HART HOWERTON. The designs cepts shown are the sole property of Hart Howerton. The drawings may not be used except with the expressed written consent of Hart Howerton

Note: No residential lot side yard retaining wall will exceed 5 feet in height. See VTTM Sheets C5.0 -C5.5 for further information on site wall locations and height.

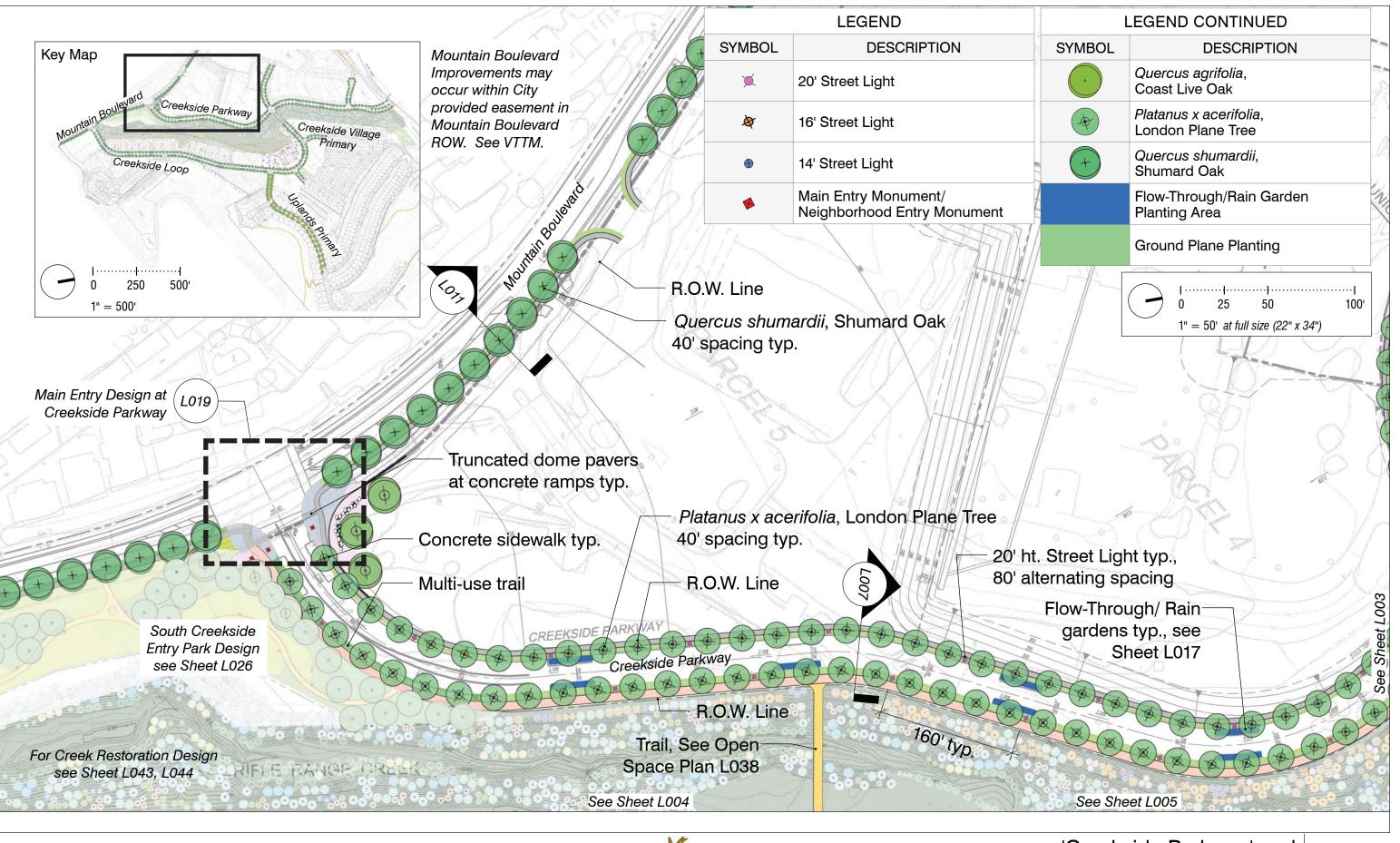
## Special Grading Conditions: Lot Retaining Walls

C002 Sept. 22, 2017



© 2016 HART HOWE

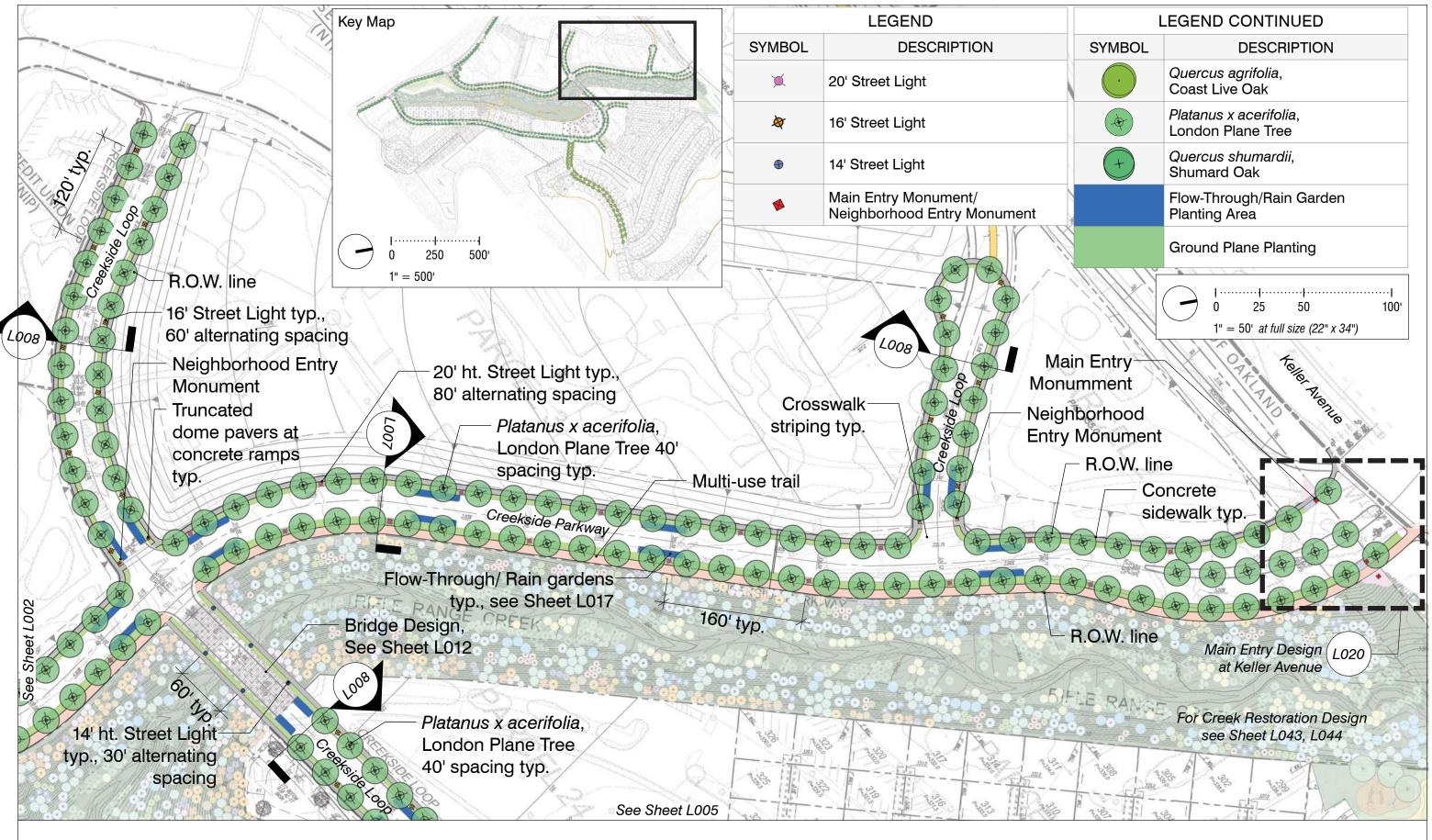
Sept. 22, 2017





s shown are the sole property of Hart Howerton. The drawings may not be used except with the

'Creekside Parkway' and L002 'Creekside Loop' Street Design Sept. 22, 2017

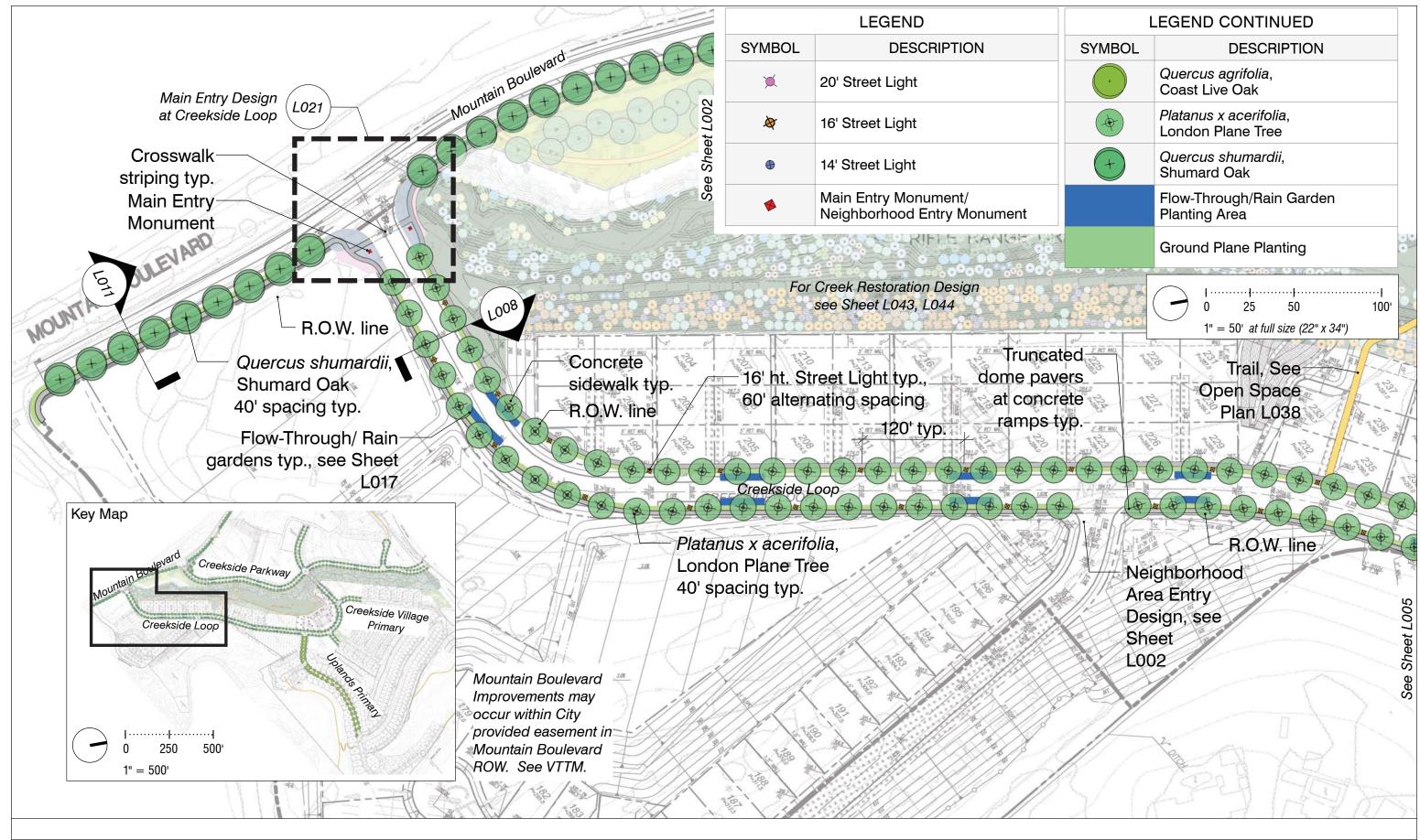




'Creekside Parkway' Street Design

© 2016 HART HOWERTON. The designs and concepts shown are the sole property of Hart Howerton. The drawings may not be used except with the expressed written consent of Hart Howerton

L003 Sept. 22, 2017

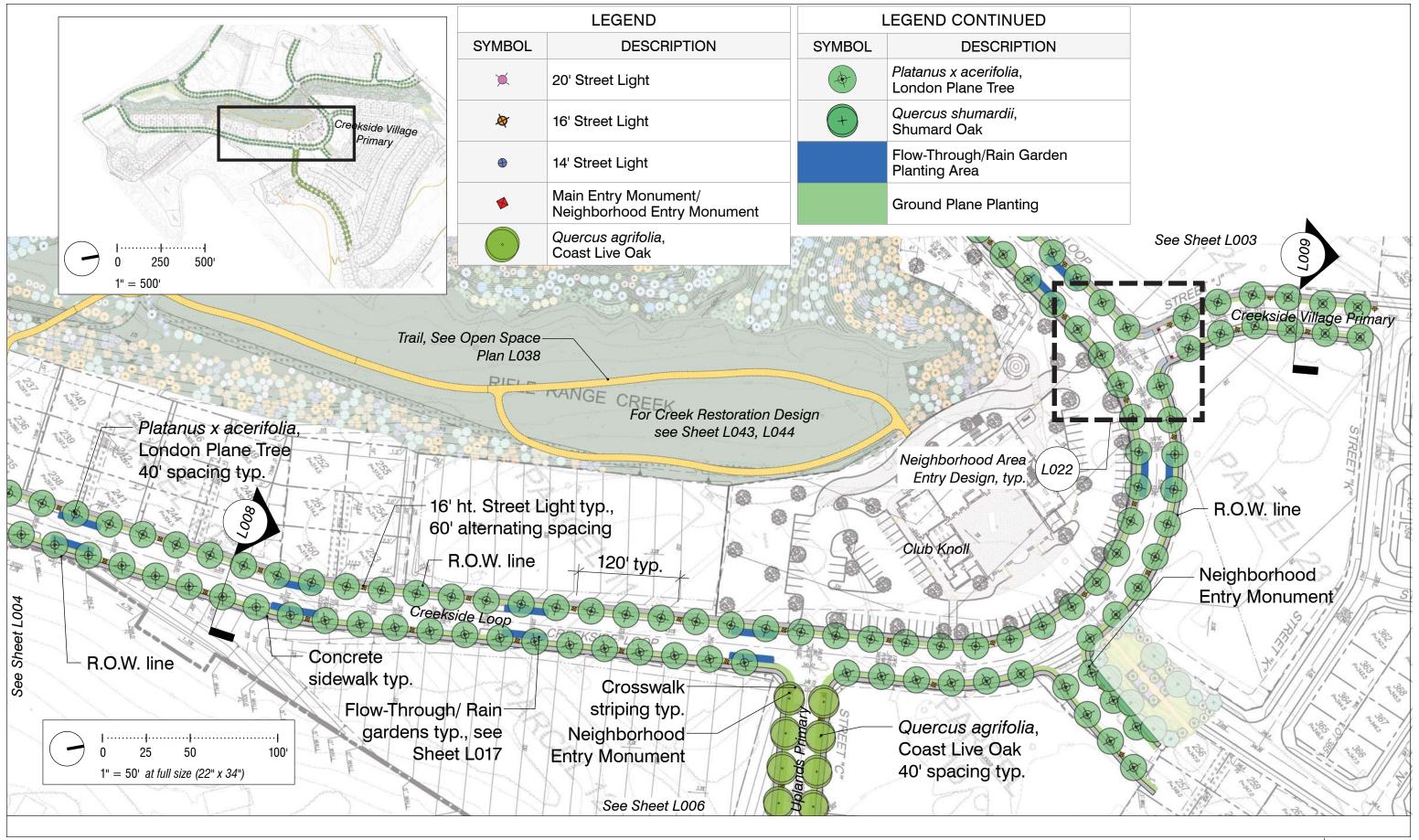






'Creekside Loop' Street Design

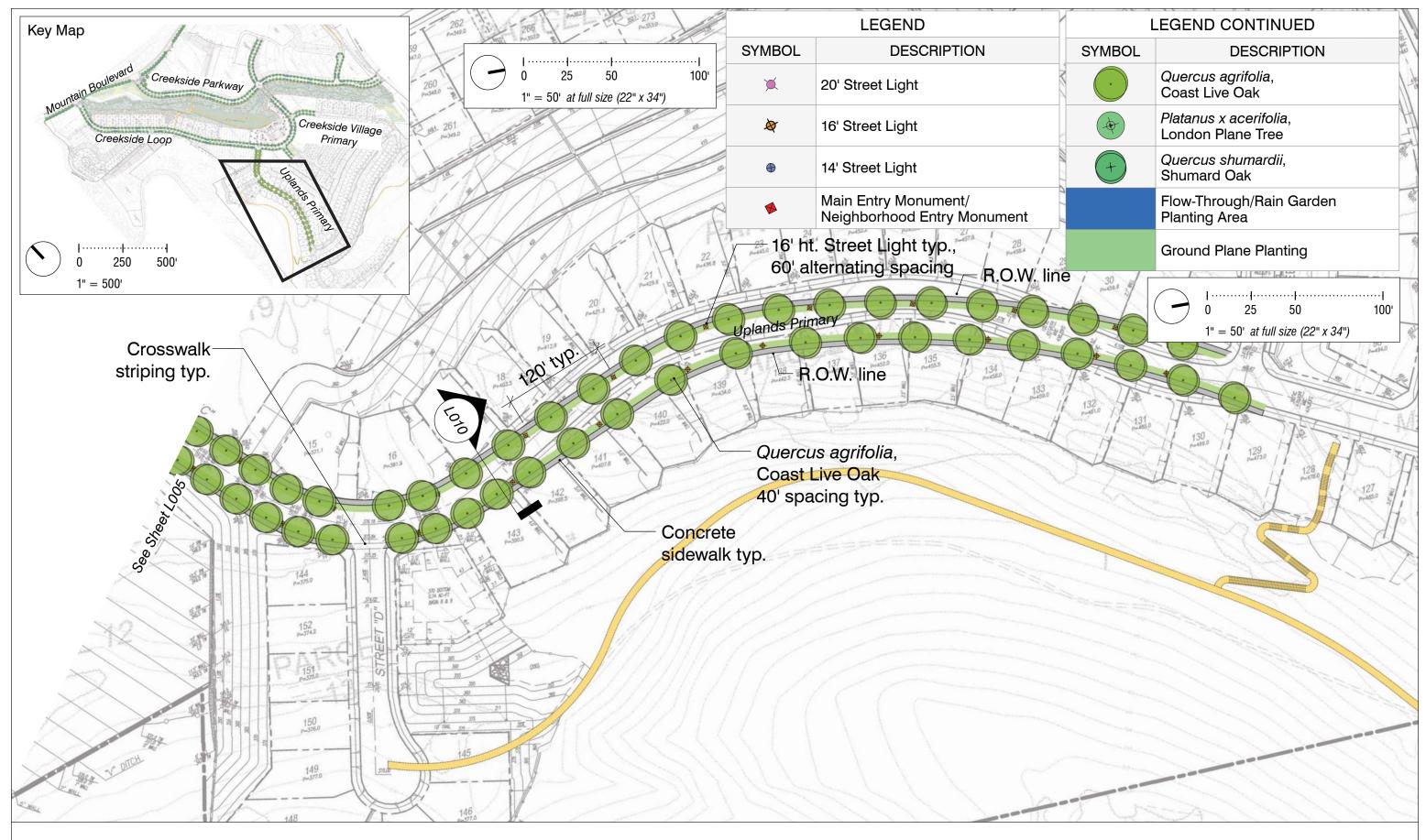
L004 Sept. 22, 2017



OAKKKNOLL Oakland, California

are the sole property of Hart Howerton. The drawing

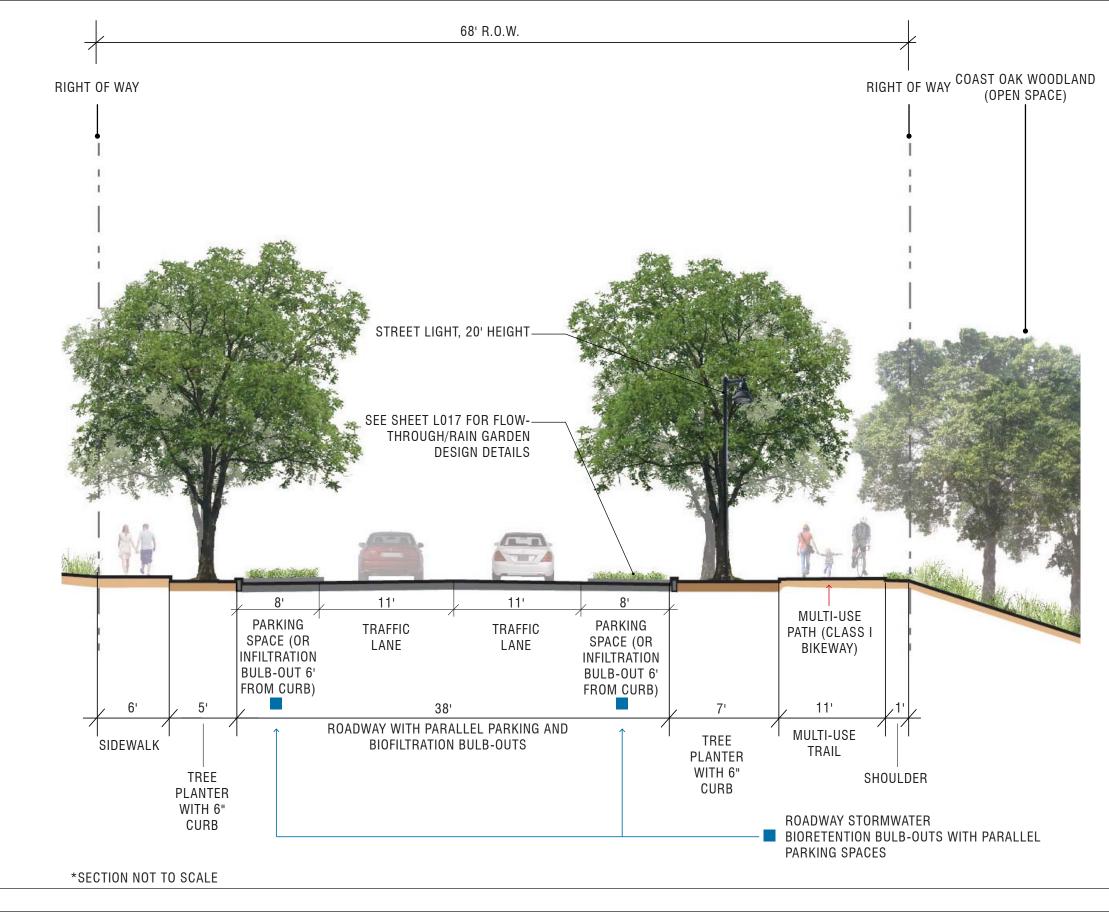
'Creekside Loop' and 'Creekside L005 Village Primary' Street Design Sept. 22, 2017





'Upland Primary' Street Design

L006 Sept. 22, 2017

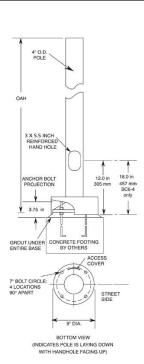






© 2016 HART HOWERTON. The designs and concepts shown are the sole property of Hart Howerton. The drawings may not be used except with the expressed written of





City Standard Lighting 'Universe' Luminaire and Pole, 20' Manufacturer: Architectural Area Lighting

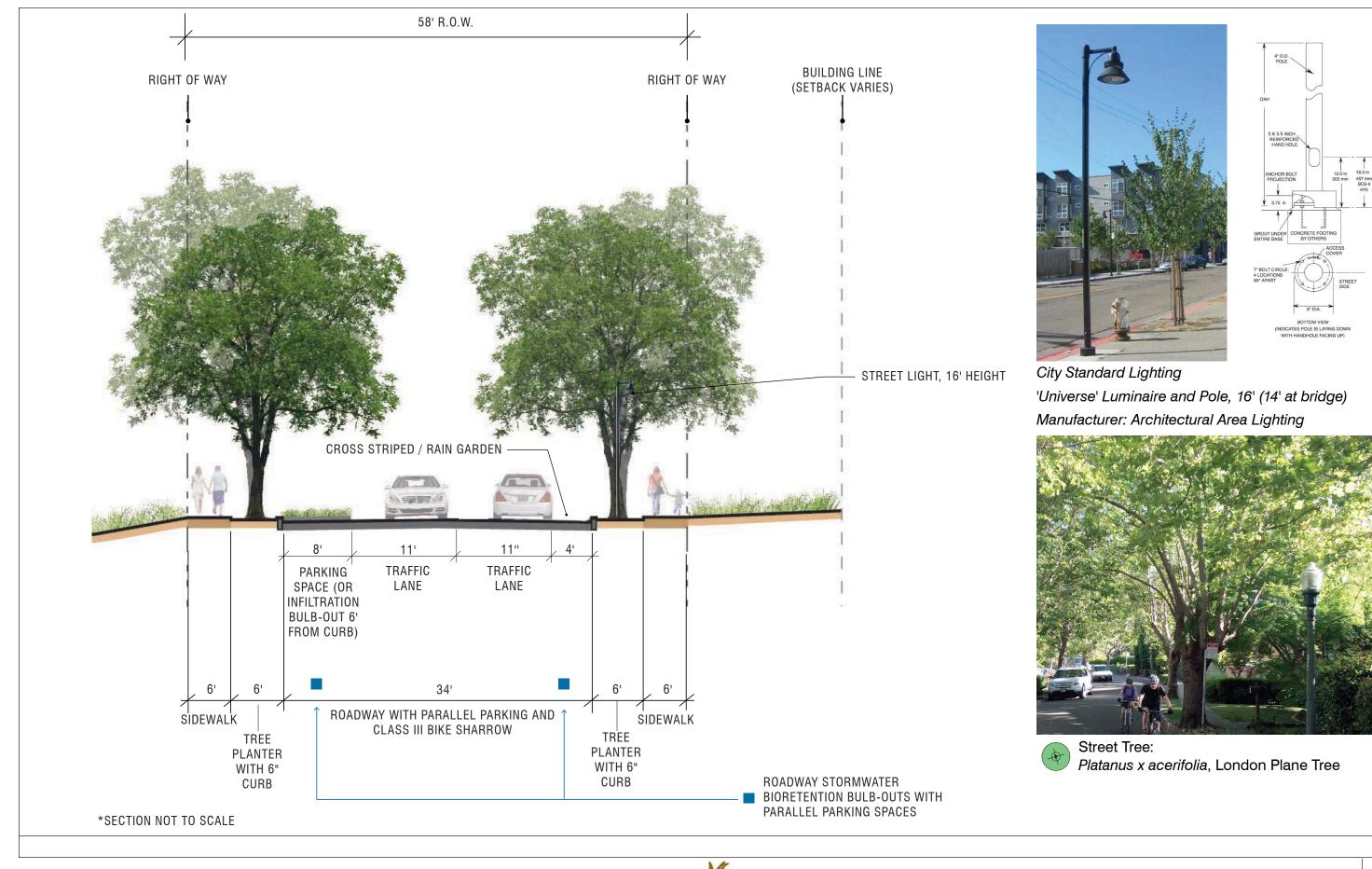




Street Tree: Platanus x acerifolia, London Plane Tree

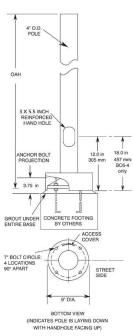
'Creekside Parkway' Design Details

L007 Sept. 22, 2017

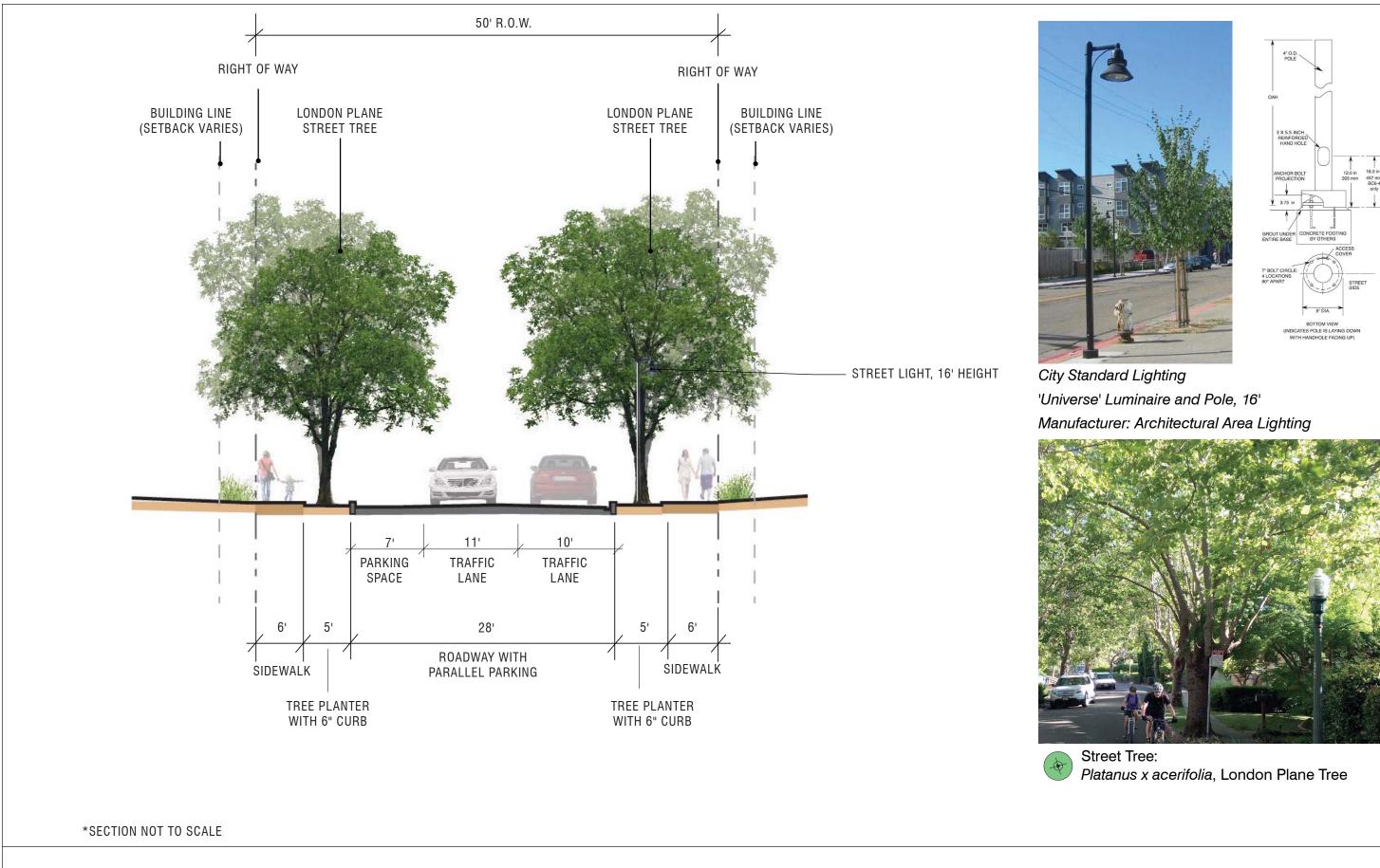




'Creekside Loop' Design Details



L008 Sept. 22, 2017



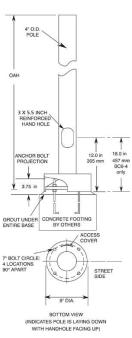
OAKKNOLL

Oakland, California

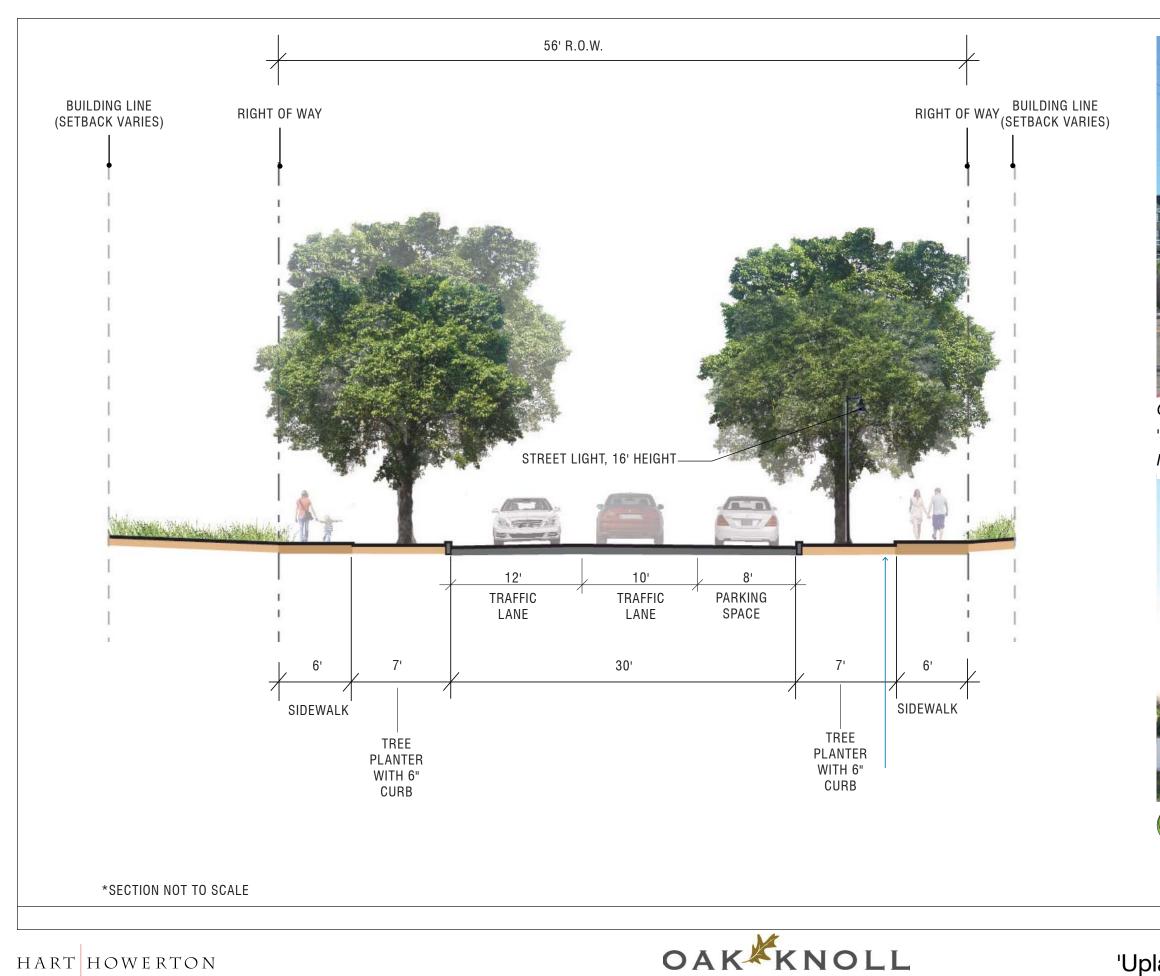
HART HOWERTON

'Creekside Village Primary' Design Details

© 2016 HART HOWERTON. The designs and concepts shown are the sole property of Hart Howerton. The drawings may not be used except with the expressed written consent of Hart Howerton



L009 Sept. 22, 2017



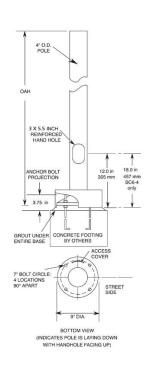
Oakland, California

HART HOWERTON

'Upland Primary' Design Details

© 2016 HART HOWERTON. The designs and concepts shown are the sole property of Hart Howerton. The drawings may not be used except with the expressed written c





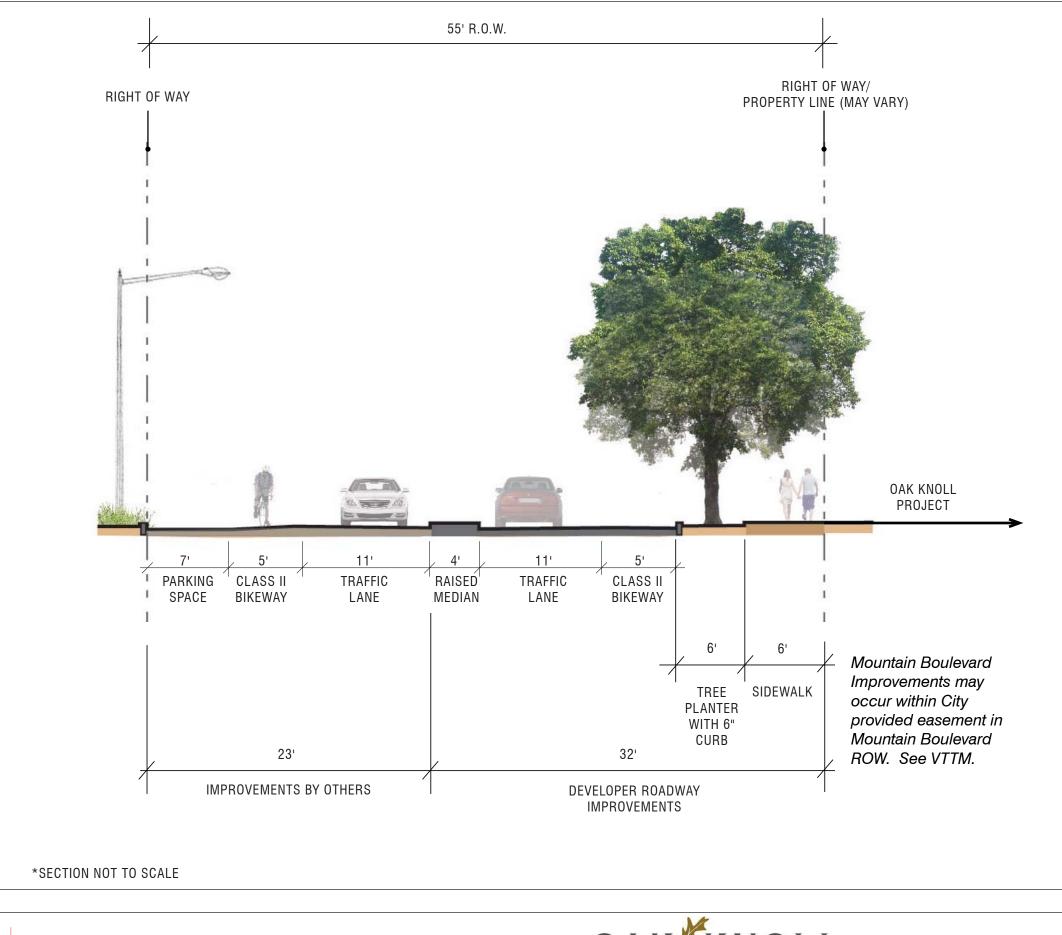
City Standard Lighting 'Universe' Luminaire and Pole, 16' Manufacturer: Architectural Area Lighting





Street Tree: Quercus agrifolia, Coast Live Oak

L010 Sept. 22, 2017



'Mountain Boulevard' Design Details

© 2016 HART HOWERTON. The designs and concepts shown are the sole property of Hart Howerton. The drawings may not be used except with the expressed written consent of Hart Howerton.



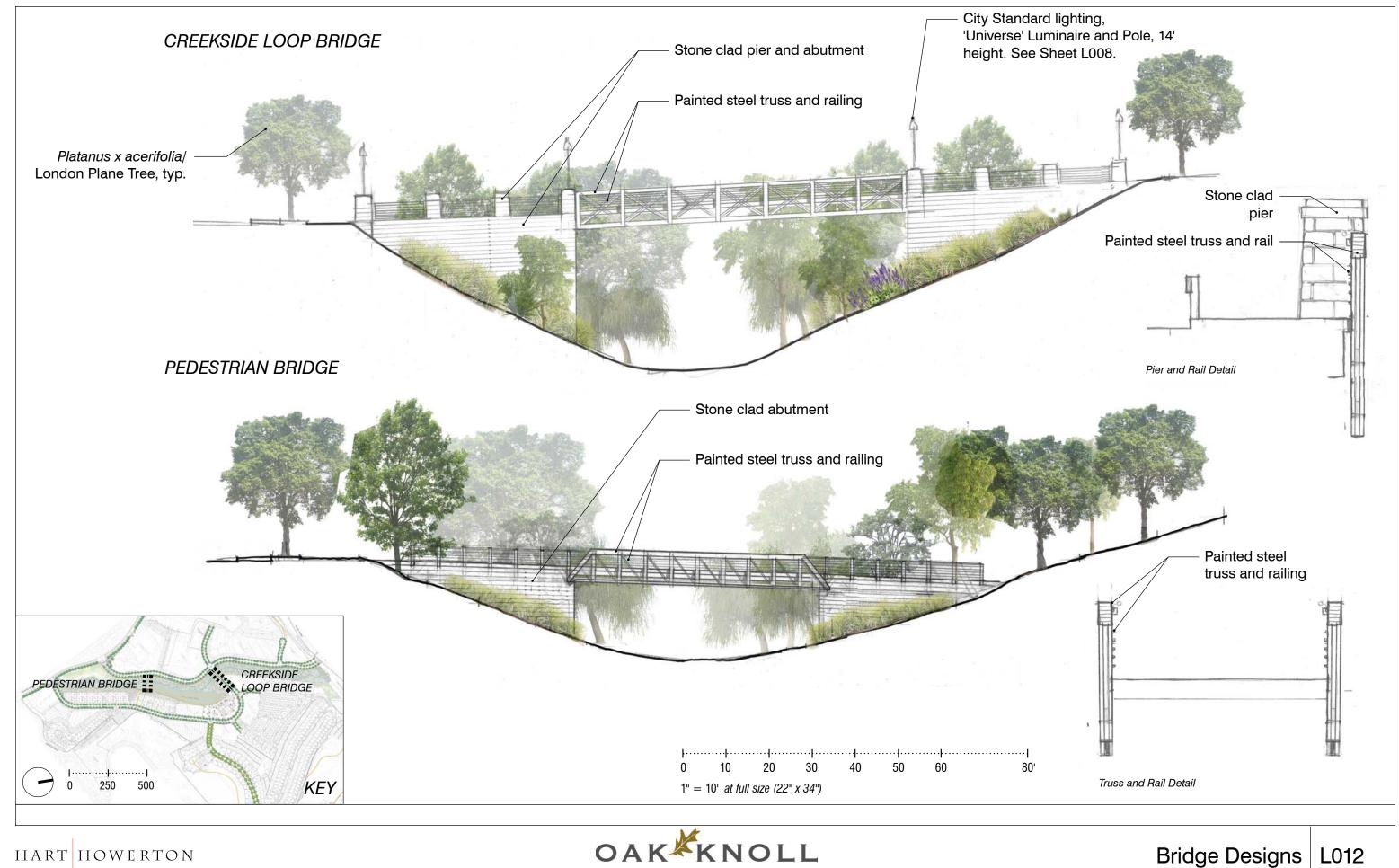
Existing Cobra Head Street Lighting to remain on west side; east side entries only





Street Tree: *Quercus shumardii*, Shumard Oak

> **L011** Sept. 22, 2017



Oakland, California

© 2016 HART HOWERTON. The designs and concepts shown are the sole property of Hart Howerton. The drawings may not be used except with the expressed written consent of Hart Howerton

Sept. 22, 2017





'Creekside Loop' Bridge Perspective

© 2016 HART HOWERTON. The designs and concepts shown are the sole property of Hart Howerton. The drawings may not be used except with the expressed written consent of Hart Howerton

L013 Sept. 22, 2017





Pedestrian Bridge Perspective

© 2016 HART HOWERTON. The designs and concepts shown are the sole property of Hart Howerton. The drawings may not be used except with the expressed written consent of Hart Howerton.

**L014** Sept. 22, 2017

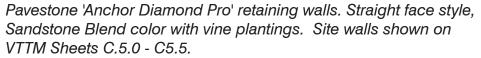




Detectable tactile warning, surface-applied system. Dark gray for use at crosswalk ramps.

Continental crosswalk striping at intersections, per Caltrans Standards








Lamp black concrete sidewalks, per City of Oakland Standards



© 2016 HART HOWERTON. The designs and concepts shown are the sole property of Hart Howerton. The drawings may not be used except with the expressed written consent of Hart Howerton.

Streetscape Materials

L015 Sept. 22, 2017



Native Mow-Free Sod Mix

## Sod / Seed Mix for Planting Strip between Curb and Sidewalk

	NATIVE MOW-FRE	E SOD MIX		
BOTANICAL NAME	ME COMMON NAME		WATER USE (WUCOLS)	
Festuca idahoensis	Idaho Fescue		Very Low	
Festuca rubra	Molate Fescue		Low	
Western Mokelumne Fescue Festuca Occidentalis		Not rated		
	SEED MIX ALT	ERNATE		
BOTANICAL NAME	COMMON NAME	BULK #'S/ACRE	MIN % PLS (PURE LIVE SEED)	
Argostis pallens	California Bentgrass	15.00	80	

60.00

Molate Native Red Fescue

MIN % PLS (PURE LIVE SEED) = Seed Purity x Germination Rate

Festuca rubra 'Molate'



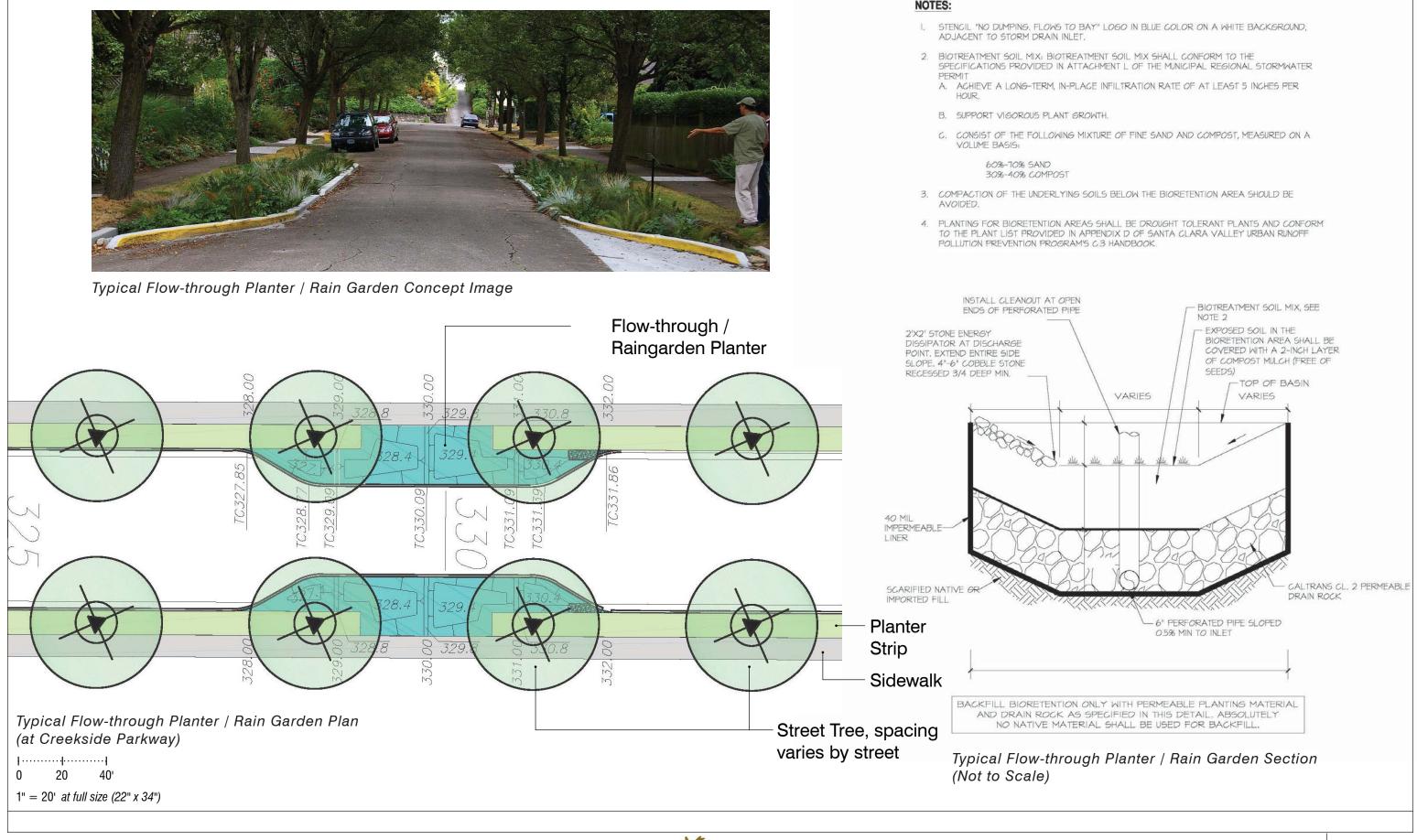
s shown are the sole property of Hart Howerton. The drawings may not be used except with the expr © 2016 HART HOWERTON. The de

MIN % PLS (PURE LIVE SEED)
80
85

Seed Mixes / Sod Mix for Planting Strip

L016 Sept. 22, 2017







Flow-Through / Rain Garden Planter Details

© 2016 HART HOWERTON. The designs and concepts shown are the sole property of Hart Howerton. The drawings may not be used except with the expressed written consent of Hart Howerton

#### NOTES:

L017 Sept. 22, 2017



*Carex pansa* Slough Sedge



*Carex tumulicola* Berkeley Sedge



*Festuca rubra* Red Fescue



*Mimulus cardinalis* Scarlet Monkey Flower



*Juncus effusus* Common Rush



*Juncus patens* California Gray Rush

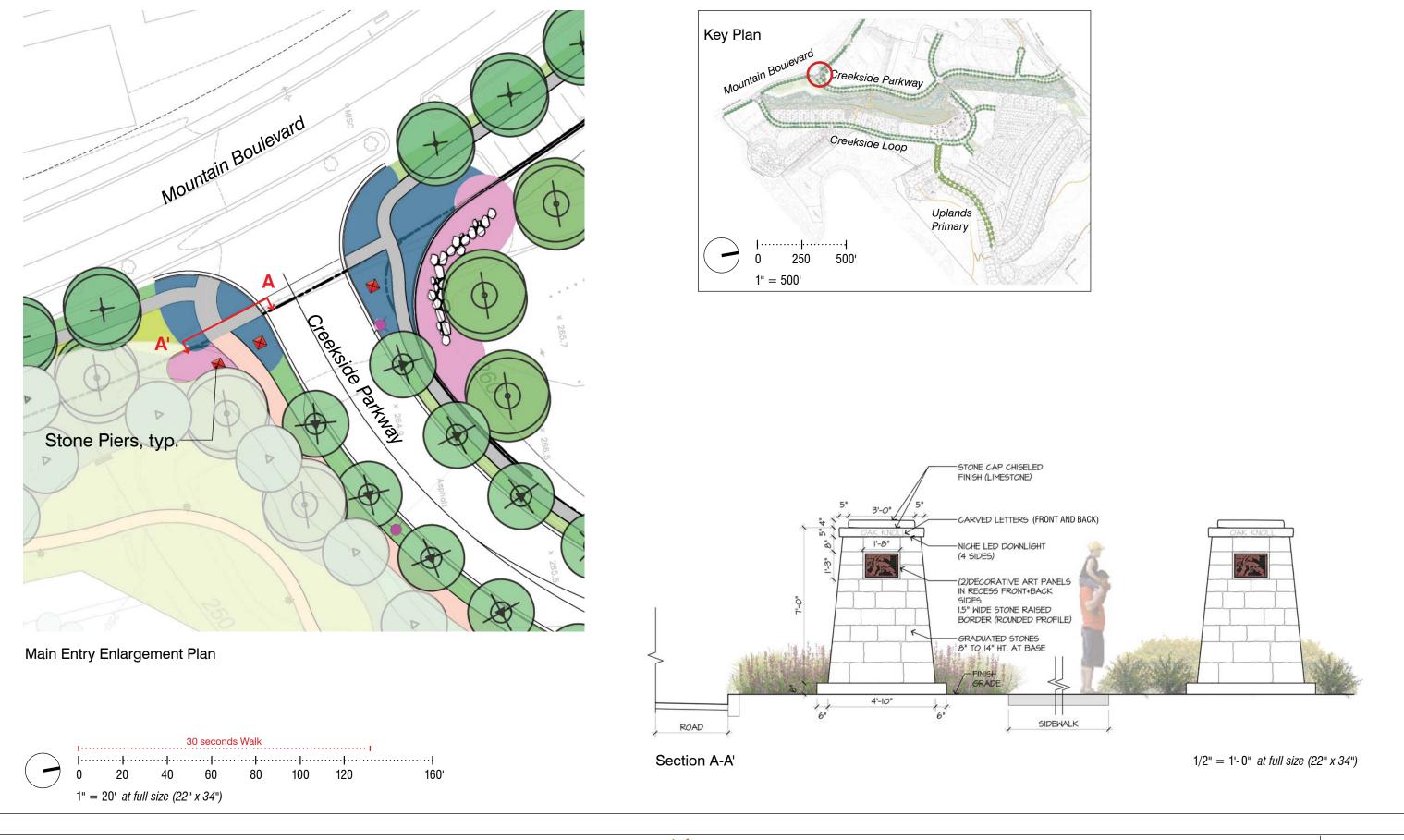


© 2016 HART HOWERTON. The designs and concepts shown are the sole property of Hart Howerton. The drawings may not be used except with the expressed written consent of Hart Howerton.



Flow-Through / Rain Garden Planting Palette

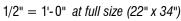
**L018** Sept. 22, 2017

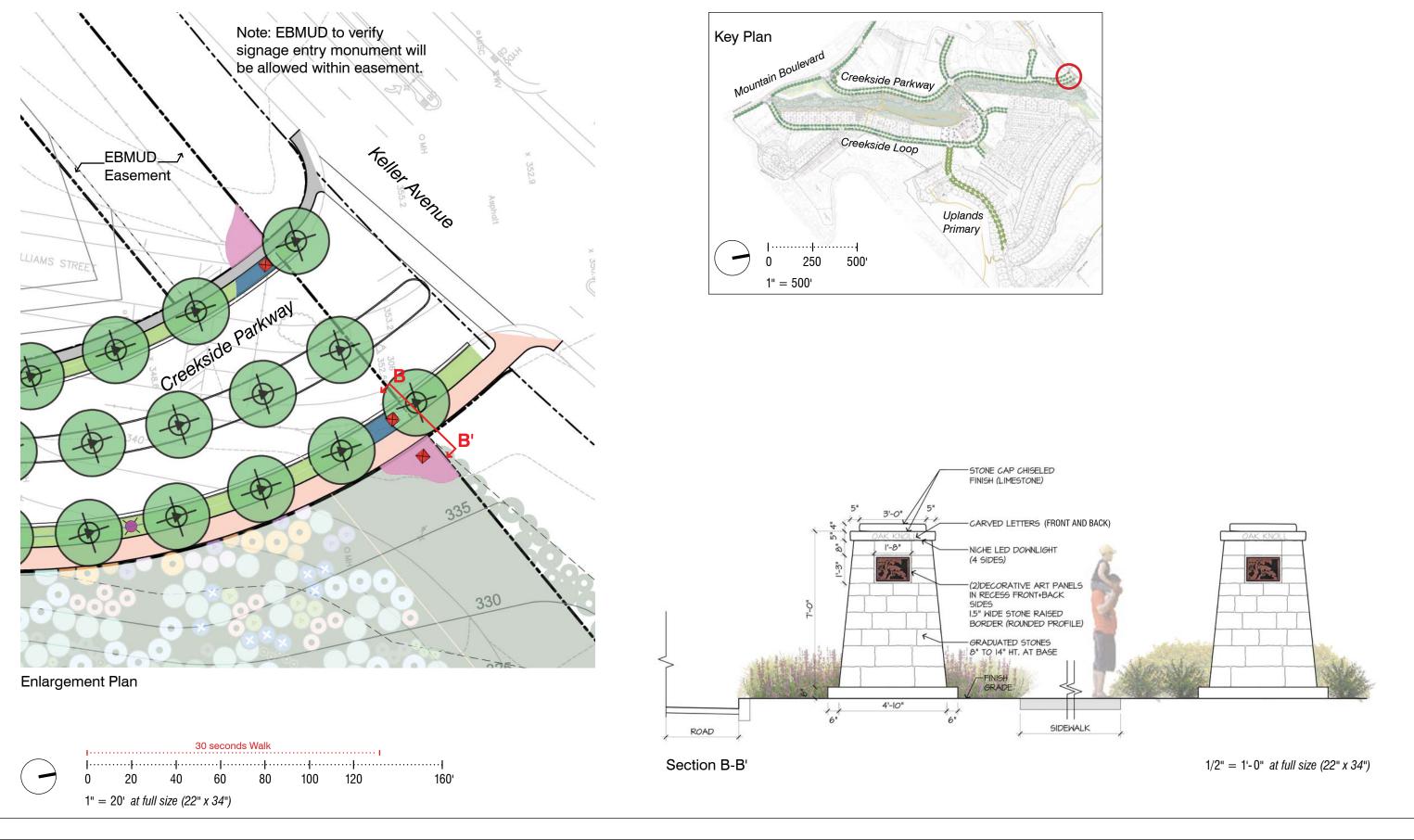




© 2016 HART HOWERTON. The designs and concepts shown are the sole property of Hart Howerton. The drawings may not be used except with the expressed written consent of Hart Howerton

#### Main Entry Design at Mountain Boulevard L019 August 3, 2017

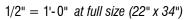


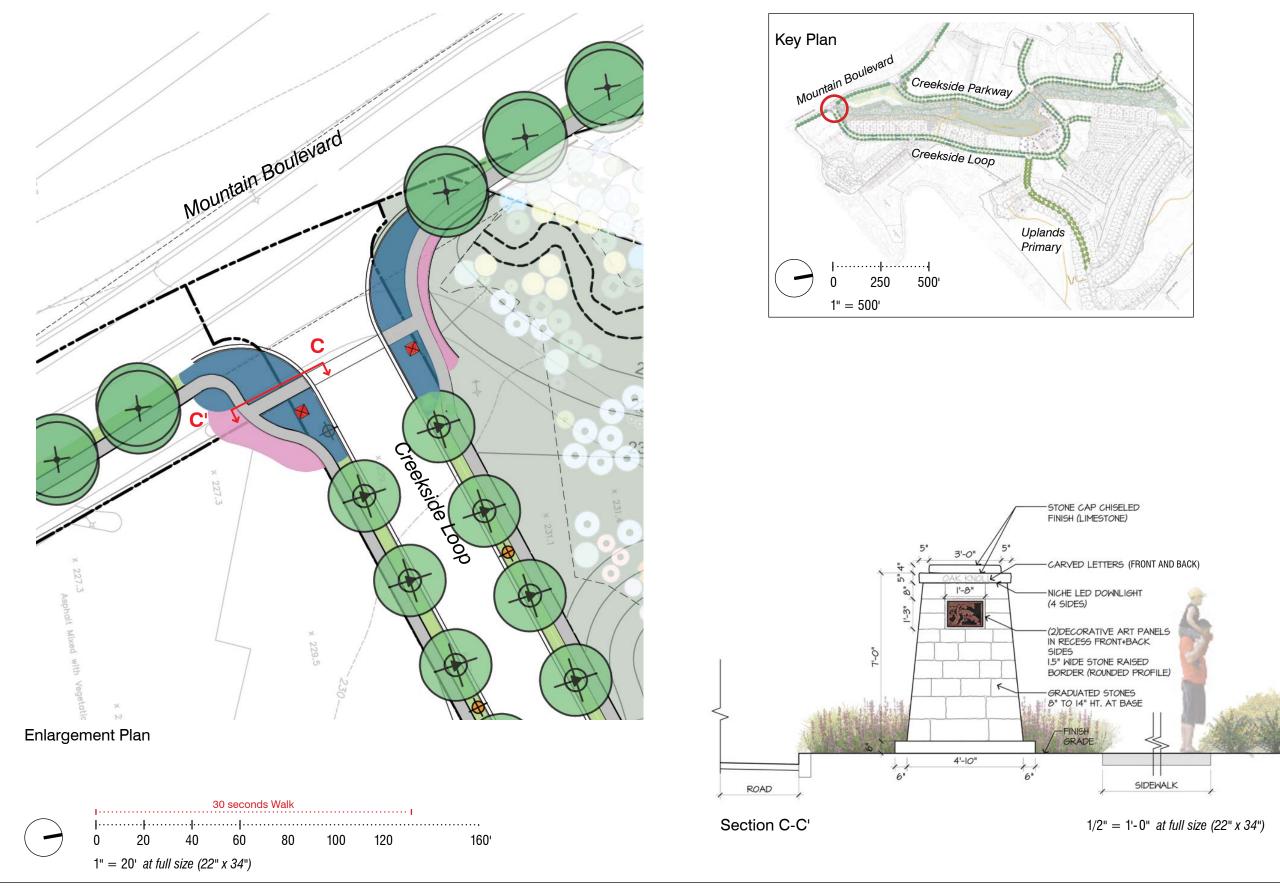




Main Entry Design at Keller Avenue L020 August 3, 2017

© 2016 HART HOWERTON. The designs and concepts shown are the sole property of Hart Howerton. The drawings may not be used except with the expressed written consent of Hart Howerton







© 2016 HART HOWERTON. The designs and concepts shown are the sole property of Hart Howerton. The drawings may not be used except with the expressed written cor

## Secondary Entry Design L021 at Mountain Boulevard August 3, 2017





Neighborhood Area Entry Design (Typical) L022 August 3, 2017

© 2016 HART HOWERTON. The designs and concepts shown are the sole property of Hart Howerton. The drawings may not be used except with the expressed written consent of Hart Howerton

1/2" = 1'-0" at full size (22" x 34")





Typical Entry Monument Perspective

© 2016 HART HOWERTON. The designs and concepts shown are the sole property of Hart Howerton. The drawings may not be used except with the expressed written consent of Hart Howerton

L023 August 3, 2017



Arctostaphylos edmundsii 'Rosy Dawn' or 'Bert Johnsen'



Arctostaphylos densiflora Lutsko's Pink



Ceanothus gloriosus



**GROUND PLANE PLANTING LEGEND** 

SYMBOL

DESCRIPTION

#### Cell A: Oak Woodland

	Arctostaphylos edmundsii 'Rosy Dawn' or 'Bert Johnsen'
	Arctostaphylos densiflora Lutsko's Pink
	Ceanothus gloriosus
_	Mimulus 'Eleanor'
	Ceanothus 'Tilden' or 'Sunbird'
	Fremontodendron californicum 'Ken Taylor'
C	low Grasses / Perennials
	Festuca idahoensis 'Tomales Bay'

#### Cell B: Mead

	Festuca idahoensis 'Tomales Bay'
	Festuca rubra 'Patrick's Point'/ Patrick's Point Red Fescue
	<i>Festuca rubra 'Molate'/</i> Molate Red Fescue
	Koeleria macrantha 'Barkoel'
	<i>Muhlenbergia dubia/</i> Texas Muhly
	<i>Calamagrostis foliosa/</i> Cape Mendocino Reed Grass
	Achillea millefolium/ Yarrow
	Eschscholzia californica 'Maritima'/ California Poppy
	<i>Erigeron glaucus Cape Sebastian and W.R./</i> Seaside Daisy
	Lavatera maritima



Calamagrostis foliosa/ Cape Mendocino Reed Grass




Achillea millefolium/ Yarrow



Erigeron glaucus Cape Sebastian and W.R./ Seaside Daisy



Festuca rubra 'Patrick's Point'/ Patrick's Point Red Fescue

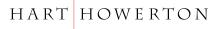


Eschscholzia californica 'Maritima'/ California Poppy





Koeleria macrantha 'Barkoel'







© 2016 HART HOWERTON. The designs and concepts shown are the sole property of Hart Howerton. The drawings may not be used except with the expressed written consent of Hart Howerton





Fremontodendron californicum 'Ken Taylor'



Festuca rubra 'Molate'/ Molate Red Fescue



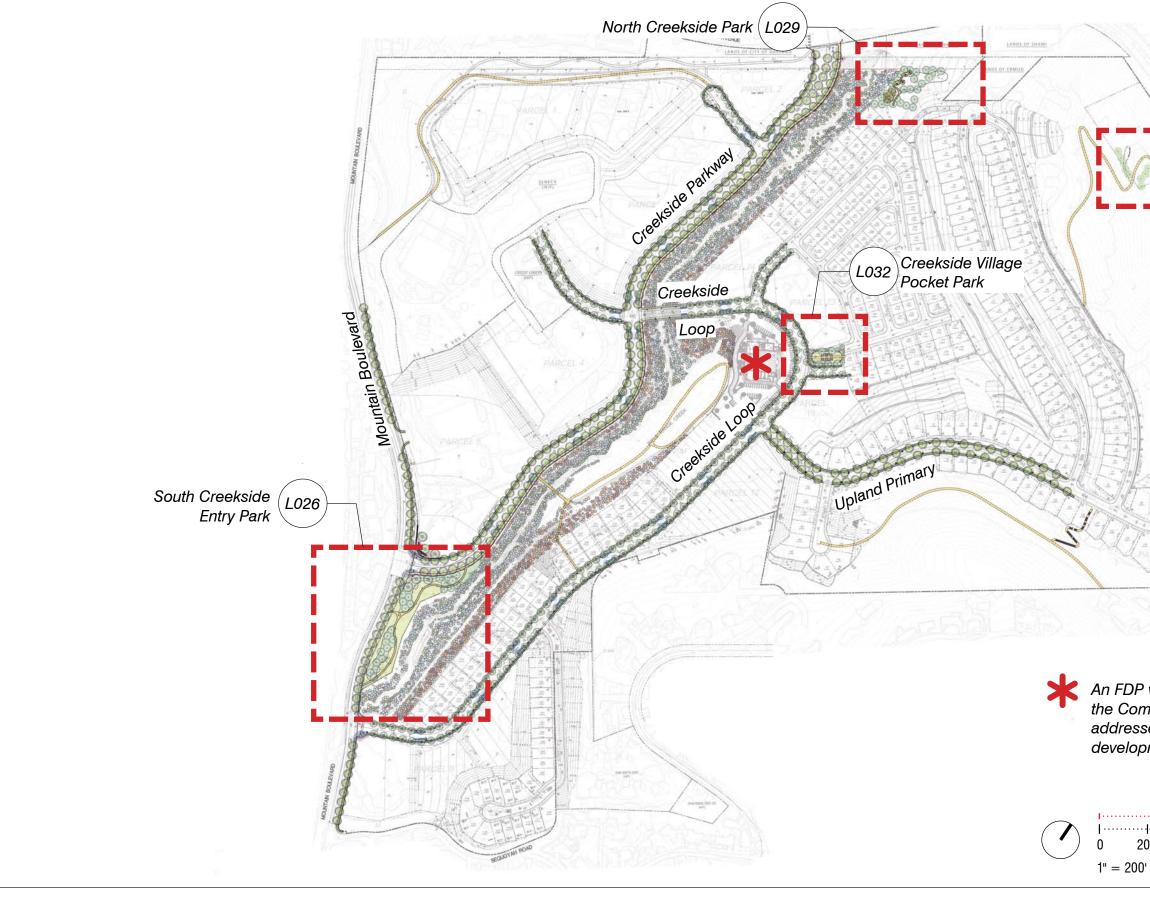
Lavatera maritima



Muhlenbergia dubia/ Texas Muhly

**Entry Monument Planting Palette** 

L024 Sept. 22, 2017





© 2016 HART HOWERTON. The designs and concepts shown are the sole property of Hart Howerton. The drawings may not be used except with the expressed written consent of Hart Howerton.

L035 Oak Knoll Memorial Park
DUG
Keller Avenue
will be submitted seperately for nmunity Building parcel. This FDP ses rough grading the community building ment pad.
5 min. Walk 1 ac 1 ac 1 ac 1 ac 1 ac 1/4 ac 1/4 ac
Parks Key Plan L025

LO25 Sept. 22, 2017





South Creekside Entry Park Design

© 2016 HART HOWERTON. The designs and concepts shown are the sole property of Hart Howerton. The drawings may not be used except with the expressed written consent of Hart How

L026 August 3, 2017





South Creekside Entry Park Perspective L027 August 3, 2017

© 2016 HART HOWERTON. The designs and concepts shown are the sole property of Hart Howerton. The drawings may not be used except with the expressed written consent of Hart Howerton

#### **GROUND PLANE PLANTING LEGEND**

SYMBOL

DESCRIPTION

Cell A: Sod Lawn (irrigated, low water use and low maintenance recreational turf)

90-10 Delta Bluegrass mix form

**Cell B:** Mixed planting of Native Meadow Grasses (irrigated, low water use, low maintenance)

Delta Bluegrass No-Mow sod form meadow grass Carex praegracilis / Clustered field Sedge Carex pansa / California Meadow Sedge

Carex divulsa / Berkeley Sedge

Cell C: Park Woodland

Rhamnus californica / Coffeeberry

Arctostaphylos densiflora / Sentinel manzanita

Ribes sanguineum / Pink Flowering Currant

Ribes speciosum / Fuchsia flowered Gooseberry

Woodwardia fimbriata / Western Sword Fern

Iris douglasiana 'Canyon Snow' / Native Iris

Festuca rubra 'Molate' / Molate Red Fescue

Polypodium californicum / California Polypody Fern

Symphoricarpos mollis / Trailing Snowberry

Sambucus caerulea / **Blue Elderberry** 



Delta Bluegrass No-Mow sod form meadow grass



Carex praegracilis Clustered field Sedge



Carex pansa California Meadow Sedge



Arctostaphylos densiflora Sentinel manzanita



Ribes sanguineum Pink Flowering Currant



Ribes speciosum Fuchsia flowered Gooseberry

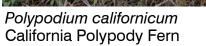


Iris douglasiana 'Canyon Snow' Native Iris



Festuca rubra 'Molate' Molate Red Fescue







#### HART HOWERTON

© 2016 HART HOWERTON. The designs and concepts shown are the sole property of Hart Howerton. The drawings may not be used except with the expressed written consent of Hart Howerton

OAKKKNOLL Oakland, California





Carex divulsa **Berkeley Sedge** 

Rhamnus californica Coffeeberry



Woodwardia fimbriata Western Sword Fern



Symphoricarpos mollis Trailing Snowberry



Sambucus caerulea Blue Elderberry

South Creekside Entry Park L028 Ground Plane Planting Palette | Sept. 22, 2017







© 2016 HART HOWERTON. The designs and concepts shown are the sole property of Hart Howerton. The drawings may not be used except with the expr

North Creekside Park Design

L029 August 3, 2017





North Creekside Park Perspective

© 2016 HART HOWERTON. The designs and concepts shown are the sole property of Hart Howerton. The drawings may not be used except with the expressed written consent of Hart Howerton

L030 August 3, 2017

SYMBOL

DESCRIPTION

Cell A: Sod Lawn (irrigated, low water use and low maintenance recreational turf)

To be selected.

**Cell B:** Hillside Erosion Control Native Grass Hydroseed Mix (non-irrigated). See Sheet L044 for Seed Mix.

Cell C: Mixed planting of Native Meadow Grasses (irrigated, low water use, low maintenance)

Delta Bluegrass No-Mow sod form meadow grass

Festuca rubra 'Molate' / 'Molate' Creeping Red Fescue

Koeleria micrantha 'Barkoel' / Barkoel June Grass Carex praegracilis / Clustered field Sedge Carex pansa / California Meadow Sedge Carex divulsa / Berkeley Sedge

Cell D: Oak Woodland Shrub/Groundcover

HART HOWERTON

30%	Rhamnus calif. 'Seaview' / Dwarf Coffeeberry	
35%	Ribes sanguineum / Flowering Currant	
	Arctostaphylos uva- ursi 'Radiant' / 'Radiant' Manzanita groundcover	



Delta Bluegrass No-Mow sod form meadow grass



Festuca rubra 'Molate' 'Molate' Creeping Red Fescue



Koeleria micrantha 'Barkoel' **Barkoel June Grass** 



Carex pansa California Meadow Sedge



Carex divulsa **Berkeley Sedge** 



Perennials – Nepeta faasenii / Catmint, Lavandula angustifolia 'Munstead' / Dwarf English Lavender





© 2016 HART HOWERTON. The designs and concepts shown are the sole property of Hart Howerton. The drawings may not be used except with the expressed written consent of Hart Howerton



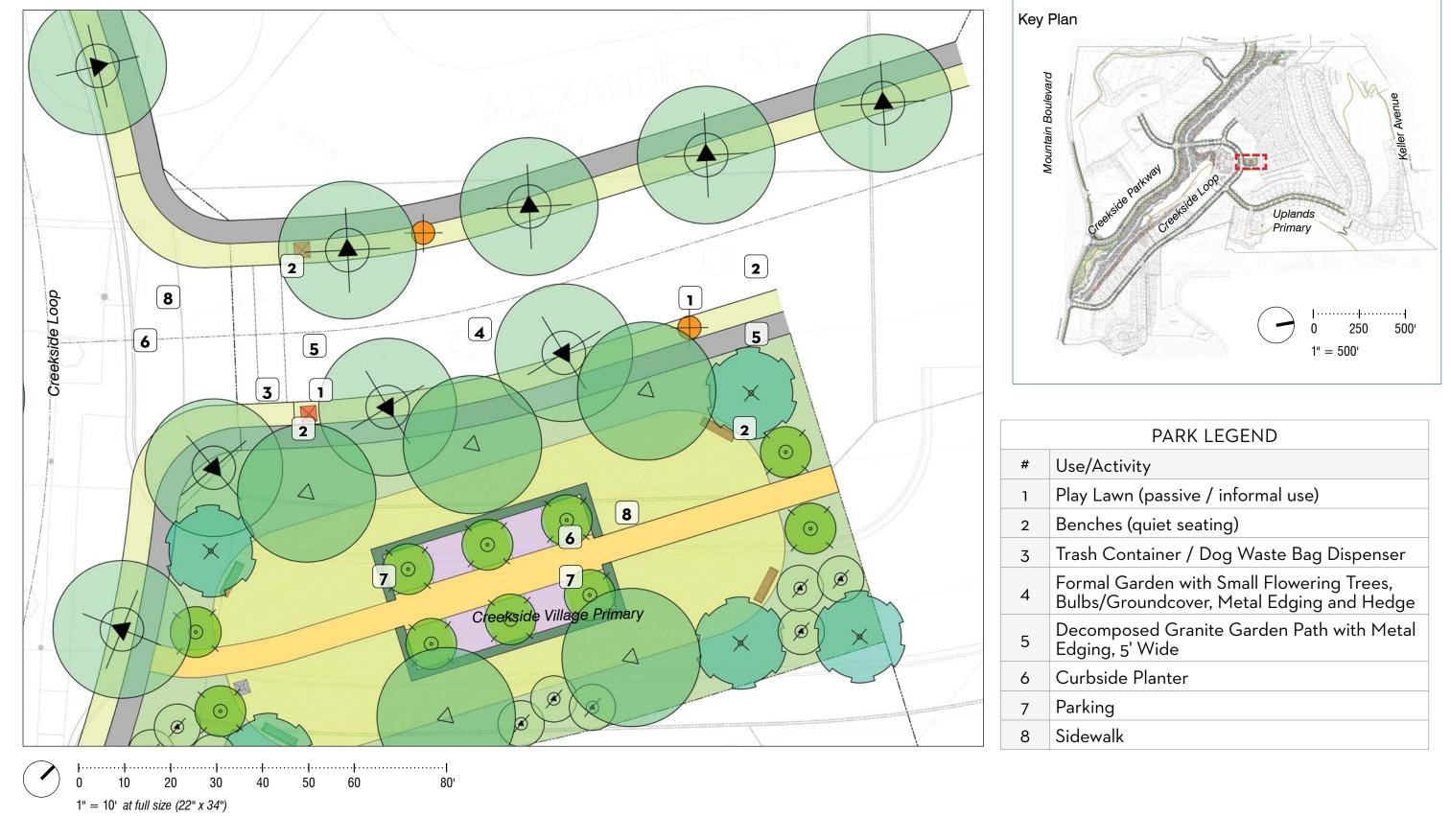
Carex praegracilis Clustered field Sedge

Blue Oat Grass



Arctostaphylos uva ursi 'Radiant' / 'Radiant' Manzanita groundcover

## North Creekside Park Ground Plane L031 Planting Palette Sept. 22, 2017





Creekside Village Pocket Park Design

© 2016 HART HOWERTON. The designs and concepts shown are the sole property of Hart Howerton. The drawings may not be used except with the expr

PARK LEGEND
/Activity
<sup>,</sup> Lawn (passive / informal use)
ches (quiet seating)
h Container / Dog Waste Bag Dispenser
mal Garden with Small Flowering Trees, ps/Groundcover, Metal Edging and Hedge
omposed Granite Garden Path with Metal ing, 5' Wide
bside Planter
king
ewalk

L032 August 3, 2017





Creekside Village Pocket Park Perspective L033 August 3, 2017

© 2016 HART HOWERTON. The designs and concepts shown are the sole property of Hart Howerton. The drawings may not be used except with the expressed written consent of Hart Howerton

## **GROUND PLANE PLANTING LEGEND**

SYMBOL

DESCRIPTION

Cell A: Sod Lawn (irrigated, low water use and low maintenance recreational turf)

To be selected.

**Cell B:** Mixed planting of Native Meadow Grasses (irrigated, low water use, low maintenance)

> Delta Bluegrass No-Mow sod form meadow grass Carex praegracilis / Clustered field Sedge Carex pansa / California Meadow Sedge

Carex divulsa / Berkeley Sedge

## Cell C: Oak Woodland (irrigated)

Iris douglasiana 'Canyon Snow' / Native Iris Arctostaphylos uva ursi 'Radiant' / Manzanita Ceanothus 'Frosty Dawn' / Wild Lilac Rhamnus californica 'Seaview' / Dwarf Coffeeberry Festuca rubra 'Molate' / 'Molate' Creeping Red Fescue Blechnum spicant / Deer Fern Carex divulsa / Berkeley Sedge

### **Cell D: Formal Garden**

**Bulbs – Dwarf Narcissus** Low Hedge - Artemisia schmidtiana 'Silver Mound' / **Dwarf Artemisia** Perennials – Nepeta faasenii / Catmint, Lavandula angustifolia 'Munstead' / Dwarf English Lavender Helicotrichon sempervirens / Blue Oat Grass Arctostaphylos uva ursi 'Radiant' / Manzanita



Carex praegracilis Clustered field Sedge



Ceanothus 'Frosty Dawn' Wild Lilac



Carex pansa California Meadow Sedge



Carex divulsa Berkeley Sedge



Festuca rubra 'Molate' 'Molate' Creeping Red Fescue





Helicotrichon sempervirens Blue Oat Grass





Bulbs – Dwarf Narcissus



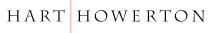
Rhamnus californica

Dwarf Coffeeberry

'Seaview'

schmidtiana 'Silver Mound' **Dwarf Artemisia** OAKKKNOLL

Oakland, California





Iris douglasiana 'Canyon



Snow'



Blechnum spicant



Perennials - Nepeta faasenii / Catmint, Lavandula angustifolia 'Munstead' / Dwarf English Lavender





Arctostaphylos uva ursi 'Radiant<sup>'</sup> Manzanita





Oak Knoll Memorial Park Design

L035 August 3, 2017



Victor Stanley 'Model 8' Bench, walnut



Landscape Forms 'Multiplicity' Bike Rack



'Universe' Small 16" with Skirted Bell Hood-11 ft ht.



Victor Stanley 'Model ST-6 Table, walnut



Similar Play Equipment



Similar Play Equipment

\*Art program may result in different site furnishings.



© 2016 HART HOWERTON. The designs and concepts shown are the sole property of Hart Howerton. The drawings may not be used except with the expressed written consent of Hart Howe


HART HOWERTON



Forms + Surfaces 'Urban Remaissance'

Park Furnishings and Play Equipment

L036 August 3, 2017



Acer buergeranum Trident Maple



Acer rubrum 'Redpointe' Red Maple



Magnolia soulangeana *'Alexandrina' / Saucer Magnolia* 



Platanus acerifolia 'Yarwood' or 'Columbia' / London Plane



Sequoia sempervirens Coast Redwood (parks only)



Tristania laurina Brisbane Box



Tristania laurina 'Elegant' Elegant Brisbane Box



© 2016 HART HOWERTON. The designs and concepts shown are the sole property of Hart Howerton. The drawings may not be used except with the expressed written consent of Hart Howerton



*Quercus agrifolia* Coast Live Oak

Park Planting Palette: Trees

L037 Sept. 22, 2017



Soil Cement Hiking Trail

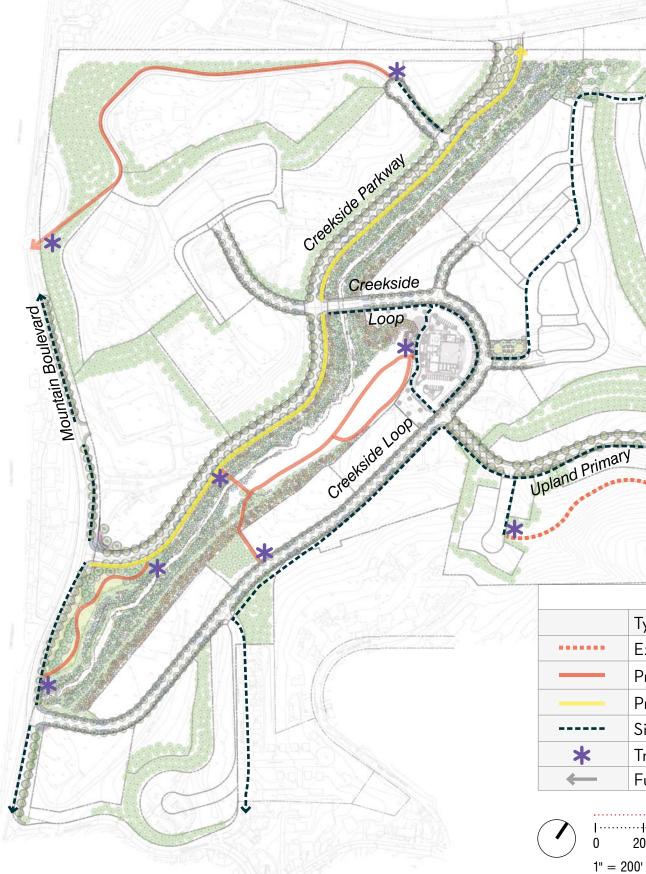


Soil Cement Hiking Trail

Trail Signage



Asphalt Multi-Use Trail





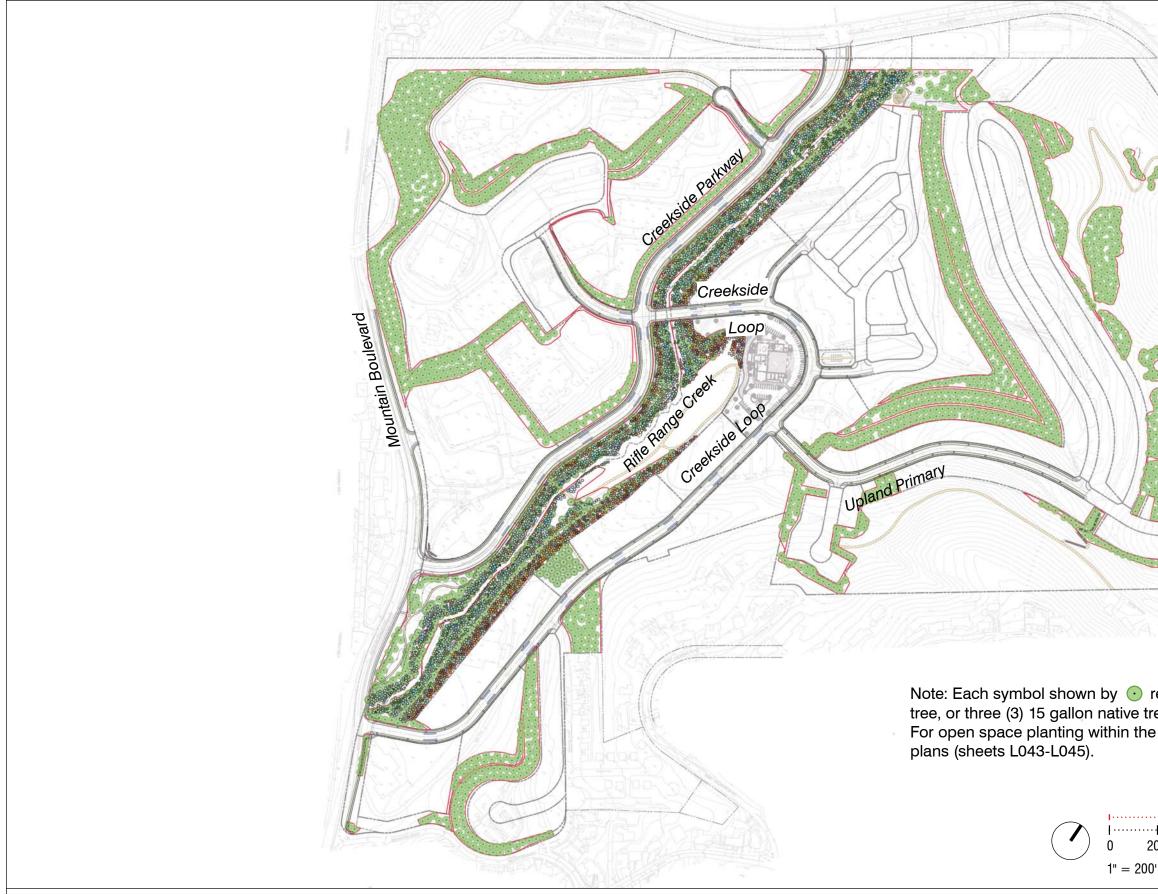
Paths, Trails, & Walkway Connectivity

## HART HOWERTON

© 2016 HART HOWERTON. The designs and concepts shown are the sole property of Hart Howerton. The drawings may not be used except with the expressed written consent of Hart Howerton.

Verler Arenue
TRAILS LEGEND
Type / Material
Existing Hiking Trail / Soil Cement
Proposed or Improved Hiking Trail / Soil Cement
Proposed Multi-Use Trail / Asphalt Sidewalk Connections / Concrete
Frail Signage Location
Future Connectivity (by others)
5 min. Walk
1 ac 1 ac 1 ac 1 ac 1/4 ac
" at full size (22" x 34")

**L038** Sept. 22, 2017





© 2016 HART HOWERTON. The designs : shown are the sole property of Hart Howerton. The drawings may not be used except with the

epresents either one ees, or five (5) 5 gallo	on native trees.	Ð	
creek corridor, see o	creek restoration		
+++		ł 1400'	1 ac

L039 Sept. 22, 2017

OPEN SPACE AND PARK AREAS			
BOTANICAL NAME	COMMON NAME	SIZE	QUANTITY
QUERCUS AGRIFOLIA	COAST LIVE OAK	24" BOX	550
QUERCUS AGRIFOLIA	COAST LIVE OAK	15 GAL.	1500
QUERCUS AGRIFOLIA	COAST LIVE OAK	5 GALLON	330
QUERCUS WISLIZENI	INTERIOR LIVE OAK	15 GALLON	50
QUERCUS CHRYSOLEPIS	CANYON LIVE OAK	15 GALLON	150
HETEROMELES ARBUTIFOLIA	TOYON	15 GALLON	312
HETEROMELES ARBUTIFOLIA	TOYON	5 GALLON	165
AESCULUS CALIFORNICA	CALIFORNIA BUCKEYE	15 GALLON	470
AESCULUS CALIFORNICA	CALIFORNIA BUCKEYE	5 GALLON	180
GARRYA	SILKTASSEL	15 GALLON	189
GARRYA	SILKTASSEL	5 GALLON	180
ARBUTUS MENZIESSII	MADRONE	5 GALLON	50
ΤΟΤΑ	L		4,126

STREET TREES			
BOTANICAL NAME	COMMON NAME	SIZE	QUANTITY
QUERCUS AGRIFOLIA (UPLAND PRIMARY)	COAST LIVE OAK	36"" BOX	52

COMMUNITY CENTER TREES			
BOTANICAL NAME	COMMON NAME	SIZE	QUANTITY
QUERCUS LOBATA	VALLEY OAK	48" BOX	6
QUERCUS AGRIFOLIA	COAST LIVE OAK	48" BOX	12
SEQUOIA SEMPRVIRENS	COAST REDWOOD	48" BOX	18

BOTANICAL NAME	COMMON NAME	SIZE	QUANTITY
ALNUS RHOMBIFOLIA	WHITE ALDER	1 GAL.	187
AESCULUS CALIFORNICA	CALIFORNIA BUCKEYE	16" DEEPOT	432
		5 GAL	175
ARBUTUS MENZIESII	MADRONE	5 GAL	172
GARRYA ELLIPTICA	COAST SILK TASSEL	5 GAL	240
HETEROMELES ARBUTIFOLIA	ΤΟΥΟΝ	1 GAL	161
		5 GAL	204
QUERCUS AGRIFOLIA	COAST LIVE OAK	16" DEEPOT	400
		5 GAL	226
QUERCUS CHRYSOLEPIS	CANYON LIVE OAK	5 GAL	151
QUERCUS WISLIZENII	INTERIOR LIVE OAK	5 GAL	156
SALIX LAEVIGATA	RED WILLOW	16" DEEPOT	192
SALIX LASIOLEPIS	ARROYO WILLOW	16" DEEPOT	166
SAMBUCUS NIGRA SSP. CAERU-	BLUE ELDERBERRY	16" DEEPOT	219
UMBELLULARIA CALIFORNICA	CALIFORNIA BAY LAUREL	1 GAL TREEPOT	131
POLE CUTTINGS	WILLOW, ALDER & DOG-	POLE CUTTINGS	1101
70% SALIX SPP.	WILLOW		
20% ALNUS RHOMBIFOLIA	WHITE ALDER		
10% CORNUS GLABRATA	BROWN DOGWOOD		
TOTAL	-		4,313
SITE TOTAL			8,527



© 2016 HART HOWERTON. The designs and concepts shown are the sole property of Hart Howerton. The drawings may not be used except with the expressed written consent of Hart Howerton.

Open Space Tree Planting List L040

LO40 Sept. 22, 2017



Acer macrophyllum Big Leaf Maple



Arbutus menziesii Madrone



Aesculus californica California Buckeye



Garrya elliptica Coast Silk Tassel



Quercus agrifolia Coast Live Oak



Quercus chrysolepis Canyon Live Oak



Quercus lobata Valley Oak



Quercus wislizenii Interior Live Oak



Sequoia sempervirens Coast Redwood

Note: For open space planting within the creek corridor, see creek restoration plans (sheets L043-L045).





© 2016 HART HOWERTON. The designs and concepts shown are the sole property of Hart Howerton. The drawings may not be used except with the expressed written consent of Hart Howerton



Heteromeles arbutifolia Toyon



Umbellularia californica California Bay Laurel

Open Space Tree Palette

L041 Sept. 22, 2017

## PACIFIC COAST SEED OAK KNOLL MIX (NORTH FACING/UNDER EXISTING OAK TREES)

BOTANICAL NAME	COMMON NAME	LBS/ACRE
Vulpia microstachys	3 Weeks Fescue	6.00
Hordeum brachyantherum	Meadow Barley	8.00
Elymus glaucus 'Berkeley'	'Berkeley' Blue Wildrye	10.00
Festuca rubra 'Molate'	'Molate' Red Fescue	8.00
Stipa pulchra	Purple Needlegrass	6.00
Stipa cernua	Nodding Needlegrass	4.00
Poa secunda	Native Pine Bluegrass	4.00
Achillea millefolium	Native White Yarrow	0.50
Eschscholzia californica 'Colusa'	'Colusa' California Poppy	2.50
Lupinun nanus	Sky Lupine	4.00
Sisyrinchium bellum	Blue-Eyed Grass	1.50

PACIFIC COAST SEED OAK KNOLL MIX (WEST FACING)			
BOTANICAL NAME	COMMON NAME	LBS/ACRE	
Vulpia microstachys	3 Weeks Fescue	6.00	
Hordeum brachyantherum	Meadow Barley	8.00	
Stipa pulchra	Purple Needlegrass	12.00	
Stipa cernua	Nodding Needlegrass	9.00	
Melica californica	California Oniongrass	6.00	
Poa secunda	Native Pine Bluegrass	4.00	
Achillea millefolium	Native White Yarrow	0.50	
Eschscholzia californica 'Colusa'	'Colusa' California Poppy	2.00	
Lupinun nanus	Sky Lupine	4.00	
Sisyrinchium bellum	Blue-Eyed Grass	1.50	



© 2016 HART HOWERTON. The designs and concepts shown are the sole property of Hart Howerton. The drawings may not be used except with the expressed written consent of Hart Howe

Open Space Ground Plane Seed Mix L042

Sept. 22, 2017






Aesculus californica

California Buckeye

(

*Alnus rhombifolia* White Alder  $\bigcirc$ 



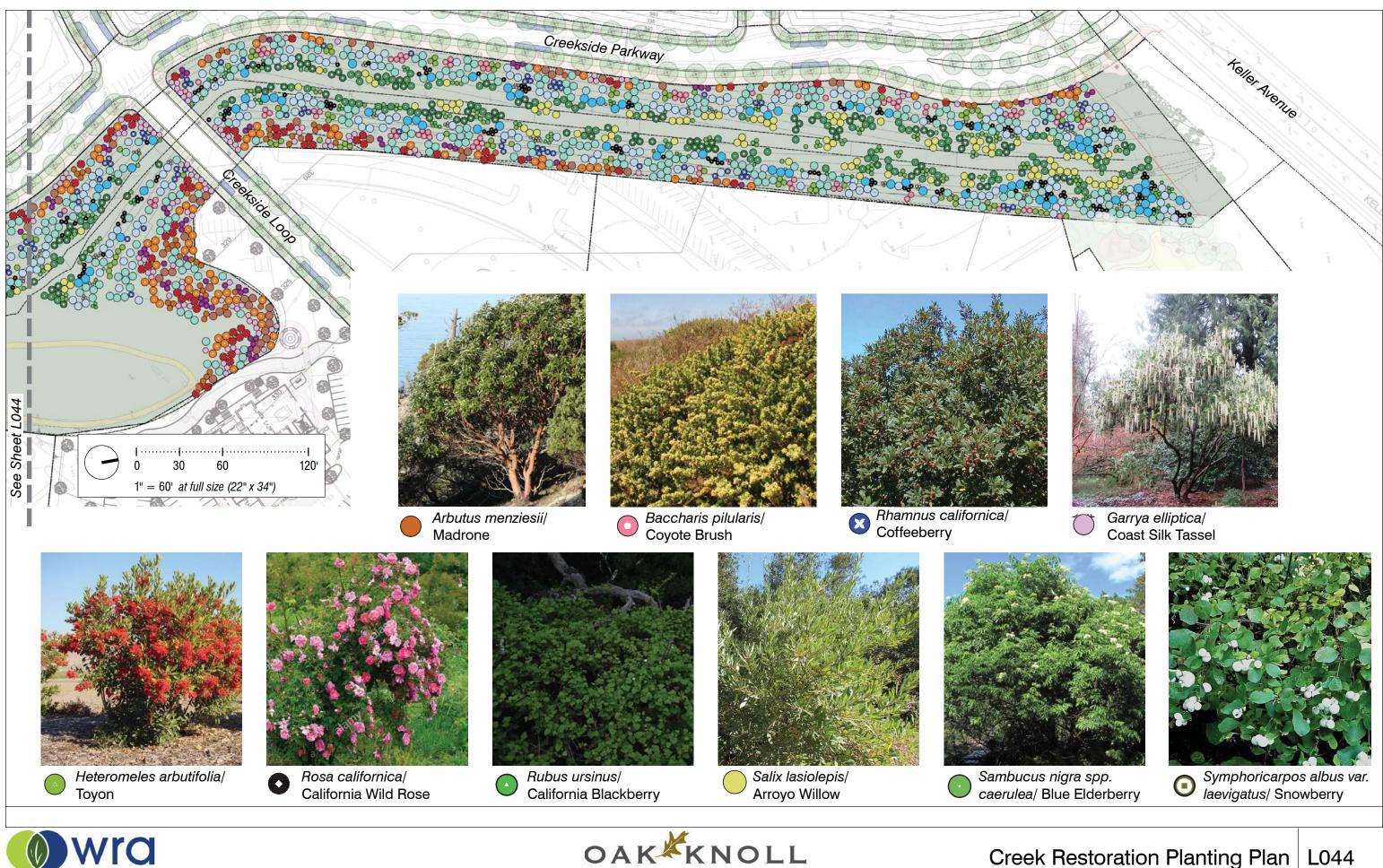






Creek Restoration Planting Plan

L043 Sept. 22, 2017

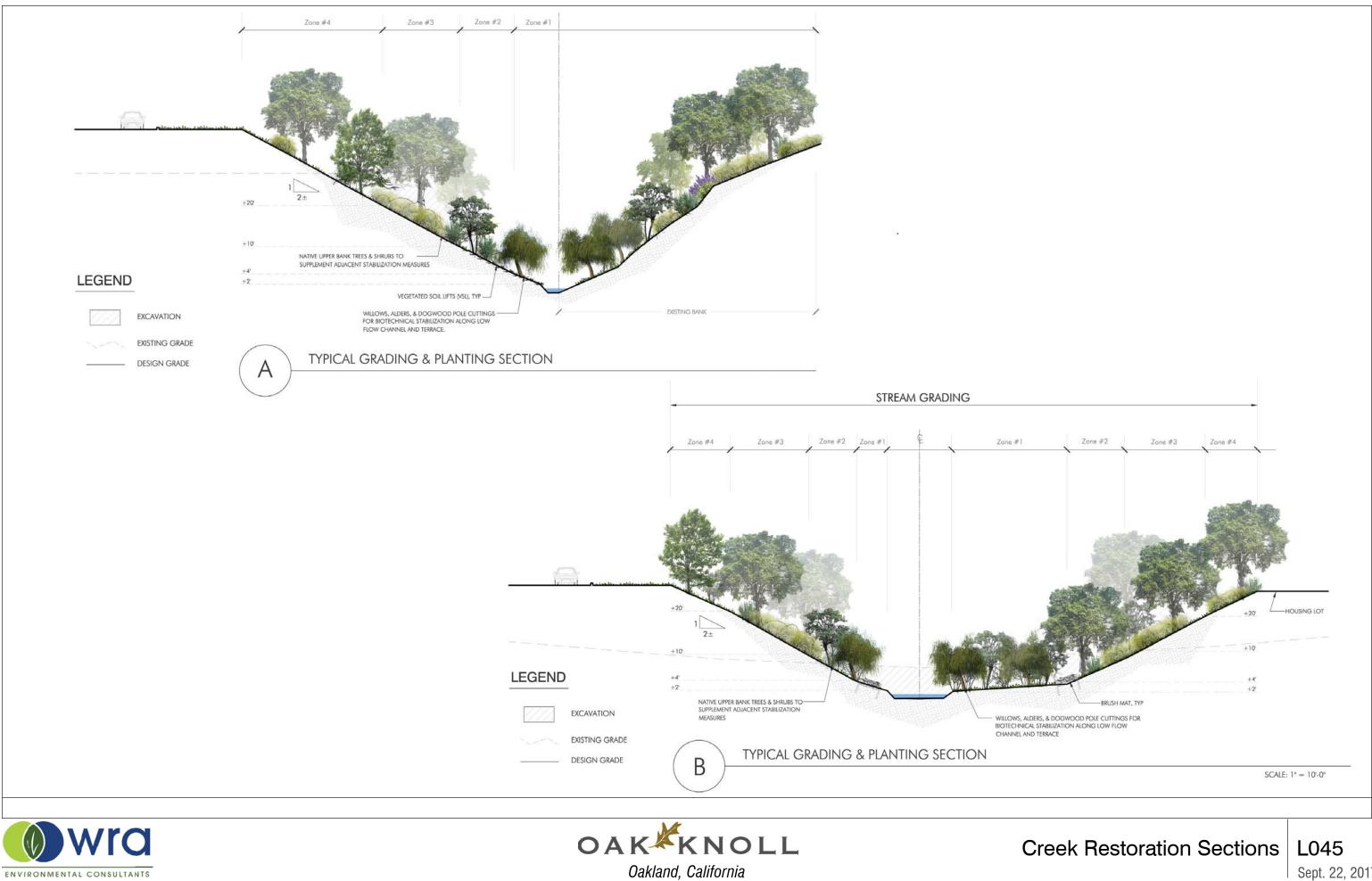


ENVIRONMENTAL CONSULTANTS

Oakland, California

Creek Restoration Planting Plan

Sept. 22, 2017



Sept. 22, 2017